

GENERATION 1 ENVIRONMENTAL STATEMENT

VOLUME 1

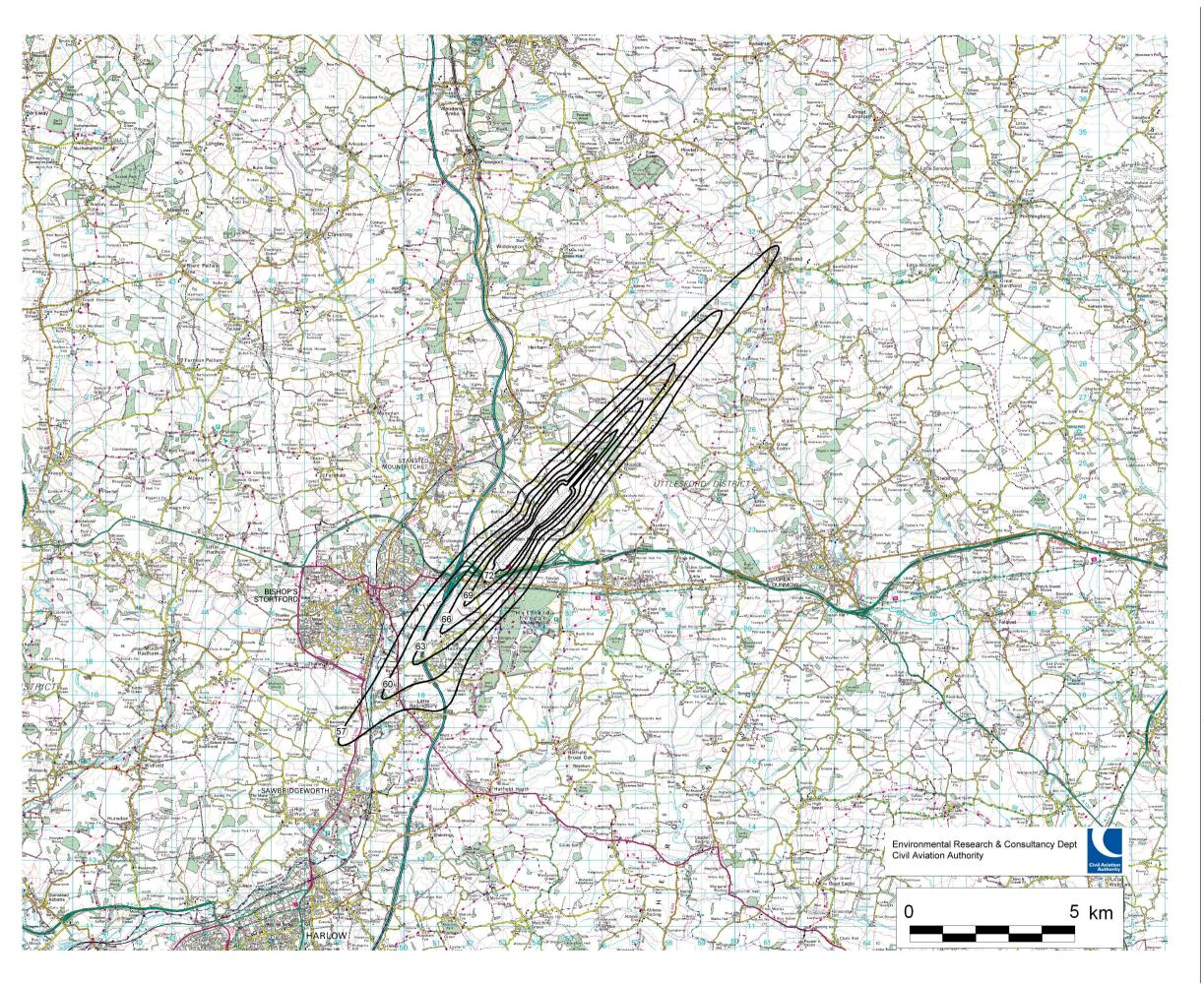
Master volume and summary of the environmental effects

April 2006



Figures

- Figure 1: Air Noise 2004 Baseline, Summer Average Day LAeq 16-hr Contours
- Figure 2: Air Noise 25 mppa Case, Summer Average Day LAeq 16-hr Contours
- Figure 3: Air Noise 35 mppa Case, Summer Average Day LAeq 16-hr Contours
- Figure 4: Landscape & Visual Impact Photographs from Viewpoint 1
- Figure 5: Landscape & Visual Impact Photographs from Viewpoints 2 & 3
- Figure 6: Landscape & Visual Impact Photographs from Viewpoint 4
- Figure 7: Landscape & Visual Impact Photographs from Viewpoints 5 7
- Figure 8: Landscape & Visual Impact Photographs from Viewpoints 8 & 9
- Figure 9: Landscape & Visual Impact Photographs from Viewpoints 10 & 11
- Figure 10: Landscape & Visual Impact Photographs from Viewpoint 12
- Figure 11: Landscape & Visual Impact Night Photographs
- Figure 12: Landscape & Visual Impact Assumptions for Assessment
- Figure 13: Surface Access Bus and Coach Map
- Figure 14: Surface Access Demand for Stansted Express Service
- Figure 15: Third Party Risk Comparison of 10⁻⁴ and 10⁻⁵ Individual Fatality Contours at 25 mppa and 35 mppa



KEY



STANSTED GENERATION 1

Drawing Title

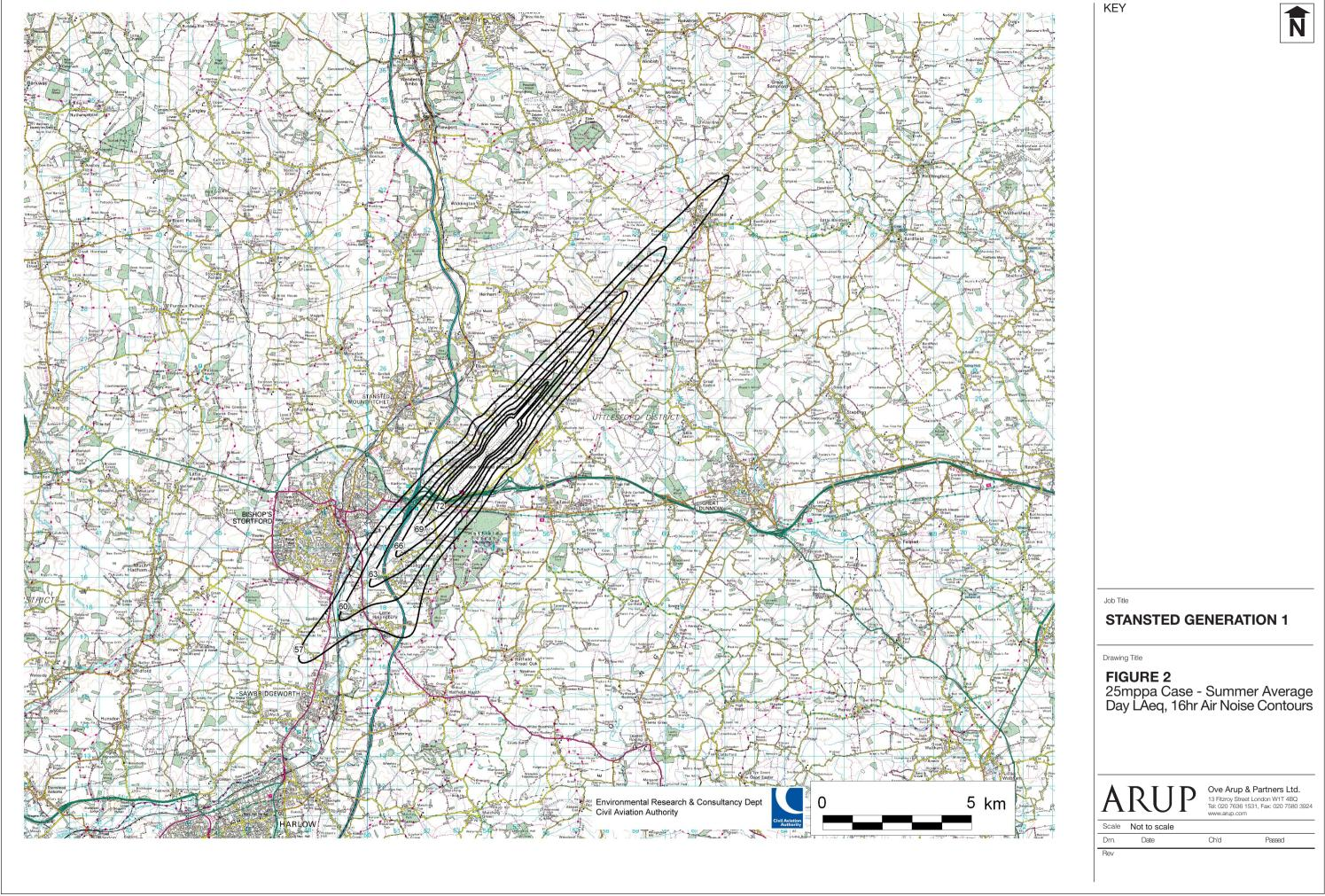
FIGURE 1

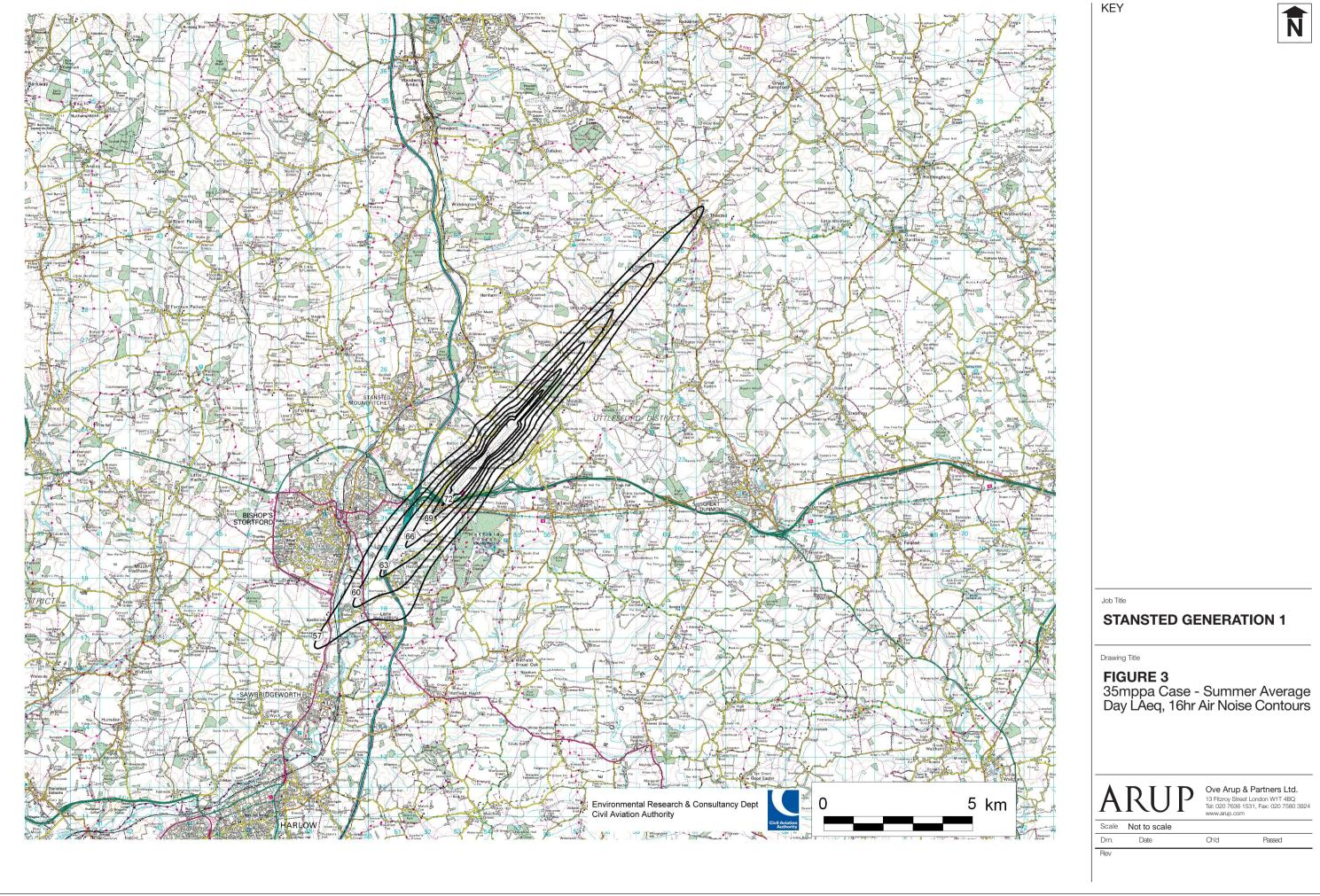
2004 Baseline - Summer Average Day LAeq, 16hr Air Noise Contours



Ove Arup & Partners Ltd.
13 Fitzroy Street London W1T 4BQ
Tel: 020 7636 1531, Fax: 020 7580 3924 www.arup.com

Scale Not to scale





If you would like this document in an alternative format, such as large print, Braille or audio cassette, please call us on 0800 783 1764.



Alternatively, a fully accessible version of this document can be found on our website:

www.stanstedairport.com/future

Planning Department
BAA Stansted
3rd Floor
Enterprise House
Stansted Airport
CM24 10W

Telephone: 0800 783 1764

Fmail: stanstedconsultation@baa.com

www.stanstedairport.com/future