

# LOCAL SECTION 2 PLAN MAIN MODIFICATIONS FOR CONSULTATION

December 2021





1	Index of Policies	4
2	Introduction	10
3	District Profile	14
4	Vision & Objectives	18
5	The Spatial Strategy	22
6	A Prosperous District	32
	A Strong Economy	32
	Employment Policy Areas	
	Business Parks	41
	Design and Layout of Employment Policy Areas and Business Parks	41
	Rural Enterprise	42
	Tourism	43
	Shops and Services	46
	Primary Shopping Areas	48
	District and Local Centres	
	Out of Town Retailing	51
	Retail Allocations	52
	Homes	54
	Housing Allocations	54
	Affordable Housing	
	Affordable Housing In Rural Areas	
	Specialist Housing and Care Homes	
	Gypsy and Traveller and Travelling Showpersons Accommodation	
	Housing Mix and Density	
	Extensions, Alterations and Outbuildings	81
	Replacement Dwellings in the Countryside	
	Rural Workers Dwellings	84
	Hamlets	
	Conversion of Buildings in the Countryside	

		~~
	Garden Extensions	89
	Transport & Infrastructure	90
	Sustainable Transport	90
	Parking Provision	94
	Protected Lanes	95
	Transport Related Road Areas	96
	New Road Infrastructure	97
	Broadband	99
7	Creating Better Places	102
	A Healthy and Active District	103
	Creating High Quality Spaces	112
	Heritage Assets	114
	Demolition of Listed Buildings or Structures	120
	Enabling Development - Detete - MM71	121
	Sites of Archaeological Importance	122
	Community Facilities	124
8	The District's Natural Environment	130
	Biodiversity, Landscape Character and Agriculture	132
	Protected Lanes	141
	Land, Water and Air Quality	142
	Climate Change & Energy	145
	Flood Risk & Surface Water Drainage	152
	External Lighting	162
9	Delivery & Implementation	166
	Glossary	180
	Appendix 1 Housing Trajectory	196
	Appendix 2 List of Braintree Local Plan Review (RLP) and Core Strategy Policies Superseded by Local Plan 2033	218
	Appendix 3 Residential Housing Allocations	224
	Proposal Maps	230

Index of Policies

# **1 Index of Policies**

#### 1.1 List of Policies

Policy		Page
Policy LPP 1	Development Boundaries	33
Policy LPP 2	Location of Employment Land	39
Policy LPP 3	Employment Policy Areas	41
Policy LPP 4	Kelvedon Park	42
Policy LPP 5	Allshot's Farm, Rivenhall	43
Policy LPP 6	Business Parks	44
Policy LPP 7	Design and Layout of Employment Policy Areas and Business Uses	45
Policy LPP 8	Rural Enterprise	46
Policy LPP 9	Tourist Development within the Countryside	48
Policy LPP 10	Retailing and Regeneration	50
Policy LPP 11	Primary Shopping Areas	52
Policy LPP 12	District Centre - Great Notley <sup>(MM20)</sup>	53
Policy LPP 13	Freeport Braintree Village <sup>(MM1)</sup> Outlet Centre	54
Policy LPP 14	Leisure and Entertainment	54
Policy LPP 15	Retail Warehouse Development	55
Policy LPP 16	Retail Site Allocations	56
Policy LPP 17	Housing Provision and Delivery	57
Policy LPP18	Strategic Growth Location - Land East of Great Notley, south of Braintree	59
Policy LPP 19	Strategic Growth Location - Land East of Broad Road, Braintree	60
Policy LPP 20	Strategic Growth Location - Former Towerlands Park Site	61
Policy LPP 21	Strategic Growth Location - North West Braintree	62
Policy LPP 22	Strategic Growth Location - Land at Feering	64
Policy LPP 23	Strategic Growth Location - Wood End Farm, Witham	65

Policy		Page
Policy LPP 24	Comprehensive Redevelopment Area - Land East of Halstead High Street	66
Policy LPP 25 Specialist Housing - Mount Hill, Halstead		66
Policy LPP 26	licy LPP 26 Comprehensive Redevelopment Area - Factory Lane West/Kings Road	
Policy LPP 27	Comprehensive Redevelopment Area - Former Dutch Nursery, West Street, Coggeshall <sup>(MM35)</sup>	
Policy LPP 28	Comprehensive Redevelopment Area - Kings Chase, Witham	68
Policy LPP 29	Comprehensive Redevelopment Area - Newlands Precinct, Witham	69
Policy LPP 30	Comprehensive Redevelopment Area - Rickstones Neighbourhood Centre, Witham	70
Policy LPP 31	Policy LPP 31 Comprehensive Redevelopment Area - Land between A12 and GEML, Hatfield Peverel	
Policy LPP 32 Residential Allocation Area - Gimsons, Witham		72
Policy LPP 33 Affordable Housing		74
Policy LPP 34 Affordable Housing in the Countryside		75
Policy LPP 35 Specialist Housing		77
Policy LPP 36	olicy LPP 36 Gypsy and Traveller and Travelling Showpersons' Accommodation	
Policy LPP 37	Policy LPP 37 Housing Mix, Type and Density and Accessilility <sup>(MM46)</sup>	
Policy LPP 38 Residential Alterations, Extensions and Outbuildings		82
Policy LPP 39	Replacement Dwellings in the Countryside	84
Policy LPP 40	Policy LPP 40 Rural Workers Dwellings in the Countryside	
Policy LPP 41 Infill Developments in Hamlets		87
Policy LPP 42 Residential Conversion of Buildings in the Countryside		88
Policy LPP 43 Garden Extensions		89
Policy LPP 44	icy LPP 44 Sustainable Transport	
Policy LPP 45	cy LPP 45 Parking Provision	
Policy LPP 46	Protected Lanes - (moved to after LPP72) <sup>(MM57)</sup>	95
Policy LPP 47	Transport Related Policy Areas	96

Policy		Page
Policy LPP 48	New Road Infrastructure	98
Policy LPP 49	Broadband	99
Policy LPP 50	Built and Historic Environment	102
Policy LPP 51	An Inclusive Environment	103
Policy LPP 52	Health and Wellbeing Impact Assessment	106
Policy LPP 53	Provision for Open Space, Sport and Recreation	108
Policy LPP 54	Equestrian Facilities	109
Policy LPP 55	Layout and Design of Development	111
Policy LPP 56	Conservation Areas	113
Policy LPP 57	Demolition In Conservation Areas	113
Policy LPP 58	Shop Fronts, Fascias and Signs in Conservation Areas	114
Policy LPP 59	Illuminated Signs in Conservation Areas	115
Policy LPP 60	Heritage Assets and their settings	116
Policy LPP 61	Demolition of Listed Buildings or Structures	117
Policy LPP 62	Enabling Development <sup>(MM71)</sup>	118
Policy LPP 63	Archaeological Evaluation, Excavation and Recording	119
Policy LPP 64	Educational Establishments	121
Policy LPP 65	Local Community Services and Facilities	122
Policy LPP 66	Cemeteries and Churchyards	123
Policy LPP 67	Natural Environment and Green Infrastructure	127
Policy LPP 68	Protected Sites <sup>(MM77)</sup> Species, Priority Spaces and Priority Habitat	129
Policy LPP 69	Tree Protection	130
Policy LPP 70	Protection, Enhancement, Management and Monitoring of Biodiversity	131
Policy LPP 71	Landscape Character and Features	134
Policy LPP 72	Green Buffers	136

Policy		Page
Policy LPP 73	Protecting and Enhancing Natural Resources, Minimising Pollution and Safeguarding from Hazards	138
Policy LPP 74	Climate Change	140
Policy LPP 75	Energy Efficiency Resource Efficiency, Energy Generation and Energy Efficiency <sup>(MM85)</sup>	141
Policy LPP 76	Renewable Energy Schemes	143
Policy LPP 77	Renewable Energy Within New Developments - incorporated with LPP75 <sup>(MM77)</sup>	144
Policy LPP 78	Flooding Risk and Surface Water Drainage	147
Policy LPP 79	Surface Water Management Plan	149
Policy LPP 80	Sustainable Urban Drainage Systems	151
Policy LPP 81	External Lighting	153
Policy LPP 82	Infrastructure Delivery and Impact Mitigation	157

### Introduction

### **2 Introduction**

#### Why a new Local Plan is required

**2.1** Government planning policy is set out in the National Planning Policy Framework (2012<sup>(AM1)</sup> NPPF) and the accompanying Planning Practice Guidance (PPG). Those documents place the Local Plan at the heart of the planning system. Local Plans set out a vision and framework for the future development of the area, addressing needs and opportunities in relation to new homes, jobs and infrastructure, as well as safeguarding the environment.

**2.2** Local Plans and a Neighbourhood Plan (if available) are the starting point for considering all planning applications received. If a planning application is received which accords with policies in the Local Plan (and Neighbourhood Plan where relevant) it should be approved, and if it conflicts with the Plans it should be refused.

**2.3** The Local Plan must be in conformity with the national policy set out in the 2012<sup>(AM1)</sup> NPPF. This includes the presumption in favour of sustainable development: This is considered the 'golden thread' which must run through both plan-making and decision-taking.

**2.4** The 2012<sup>(AM1)</sup> notes that there are three dimensions to sustainable development. (i) an economic role contributing to a strong, responsive and competitive economy, (ii) a social role supporting strong, vibrant and healthy communities and (iii) an environmental role contributing to protecting and enhancing our natural, built and historic environment.

**2.5** The Council has worked with local communities, Parish and Town Councils, landowners and statutory consultees in the production of this Plan and will continue to do so throughout its implementation.

Essex Minerals Local Plan Essex County Council is the minerals planning authority for the District, and is responsible for preparing planning policies, and also for assessing applications for mineral development. The Essex Minerals Local Plan (2014) is a statutory Development Plan and should be read alongside the Braintree Local Plan. The role of the Minerals Local Plan is to identify sites for the extraction of sufficient quantities of mineral within Essex to facilitate development over the Plan period. There are active quarry sites in the District as well as currently unworked sand and gravel and brick clay deposits which are subject to a Minerals Safeguarding policy within the Minerals Local Plan. The safeguarding policy requires the minerals planning authority Essex County Council - to be consulted on development proposals covering 5 hectares or more within the sand and gravel minerals safeguarding area and greater than one dwelling for the brick clay safeguarded area. The Minerals Safeguarding Areas within Braintree District are shown on the Policies Map (Inset 70). Regard should be had to the requirements of the Minerals Local Plan where a development falls within a Minerals Safeguarding Area. The Minerals Local Plan also designates Mineral Consultation Areas at a distance of 250 metres around active quarries, mineral infrastructure and mineral deposits permitted for extraction. Essex County Council will be required to be consulted on all non-mineral related development within these areas. Essex and Southend-on-Sea Waste Local Plan Essex County Council is the waste planning authority for the District, and is responsible for preparing planning policies, and also for assessing applications for waste management development. The Essex and Southend-on-Sea Waste Local Plan (2017) is a statutory Development Plan which should be read

alongside the Braintree Local Plan. It sets out where and how waste management developments can occur, and is the planning policy against which waste management development planning applications are assessed. The Waste Local Plan allocates new waste development at Rivenhall. It also identifies Areas of Search to meet the need for additional small scale waste management facilities. These Areas of Search are existing industrial estates within the District, and are located away from residential and other uses sensitive to amenity impacts such as schools, retail, leisure and office development.<sup>(AM2)</sup>

#### Structure of the Document

**2.6** The Braintree Local Plan is set out over two separate documents, one at a more strategic regional level and one which relates to Braintree District only. Both documents together are considered to be the Braintree District Local Plan.

#### Shared Strategic Plan

**2.7** The Braintree District Council, along with its partners of Colchester Borough Council and Tendring District Council and with the support of Essex County Council, has worked together to plan strategically for growth across the North Essex area. This is a recognition that wider than individual Local Authorities issues, such as transport infrastructure, can have a significant impact on what is being proposed.

**2.8** This work has resulted in a shared Strategic Plan, which covers major sub-regional issues and provides a guiding framework in which local policies can then be formed. This section which includes the <del>10</del> 9<sup>(AM3)</sup> policies that start with a 'SP' reference and can be found in this document in section 1.

#### **Braintree District**

**2.9** The Braintree specific section of the Plan starts with a brief profile of the District and then sets out the Vision and Objectives of the Plan. It then goes on to set out the Spatial Strategy and the Local Plan Key Diagram. The main policy part of the Local Plan is then split into three main themes; A Prosperous District, Creating Better Places and the Natural Environment. Within each of these themes there are a number of separate chapters on topics such as homes, heritage and community facilities. There is also a Delivery and Implementation chapter at the end of the document.

**2.10** Policies within these sections have the prefix LPP and are shown in the boxes throughout the document.

**2.11** There is a glossary at the end of the document which includes an explanation of acronyms and terms used within the Plan. There are also a number of Appendices to the document which include the Housing Trajectory at Appendix 1

**2.12** The document also contains numbered Inset Maps. These maps cover all parts of the District which contain a development boundary. They show allocations for things like housing and employment as well as safeguarding land for open space and allotments.

**2.13** Areas outside of the development boundaries are considered countryside. These can be found by looking at the overall map of the District which also includes allocations and safeguarding which goes beyond development boundaries including Local Wildlife Sites and Sites of Special Scientific Interest (SSSI).

**2.14** A list of all the maps, their Inset Number and a Key can be found at the beginning of this section.

### **District Profile**

| Section 2 - Local Plan Proposed Mods November 2021

# **3 District Profile**

**3.1** Braintree is a predominately rural District in the north of Essex covering 612 square kilometres. The majority of the population lives within the three towns of the District; Braintree, Witham and Halstead. The District is an advantageous place to live with an attractive rural setting and many historic buildings, nature reserves and local wildlife sites including ancient woodlands. The District is well placed for economic growth with the central and southern portions of the District benefiting from good rail and road links to London, as well as London Stansted Airport and the ports to the east.

**3.2** Braintree is the largest town followed by Witham and Halstead. In addition to the town centre facilities, the District benefits from the Freeport Braintree Village<sup>(MM1)</sup> Designer Outlet Village that attracts shoppers from the wider District and beyond. The areas in proximity to the A120 and A12 are attractive to commuters, with many who reside in the District travelling to Chelmsford, Colchester and London for work.

**3.3** Braintree District has been one of the fastest growing areas in the country over the past decade. The population of the District is currently approximately 150,000 and is projected to rise substantially by 2033. As life expectancy increases, the age structure is expected to change, with a marked increase in the number and proportion of the population who will be aged 65 and over. The number of one-person households is also expected to increase.

**3.4** The Braintree District has a wide employment base of mainly small and medium-sized businesses. In 2011, approximately 58,000 residents worked within the District, 15,000 travelled into the District to work and 32,000 travelled from the District to work in the major centres of London, Chelmsford and Colchester. Unemployment and youth employment rates have been falling and are below the national average.

**3.5** The Council is promoting the Livewell campaign, working together with partner agencies to reduce levels of adult obesity and reduce numbers of hip fractures in the over 65s. Braintree District has the highest rate of excess winter deaths out of all the Districts in Essex. Levels of adult obesity in the District are currently higher than the national average, and levels of physical activity amongst adult residents are lower than the national average and the lowest in Essex. The Council has invested in new and enhanced leisure facilities in the District. In 2014 a new leisure centre with swimming pool and gym opened in Witham,

**3.6** More details on the statistics on the District can be found in the Council's Monitoring Report.

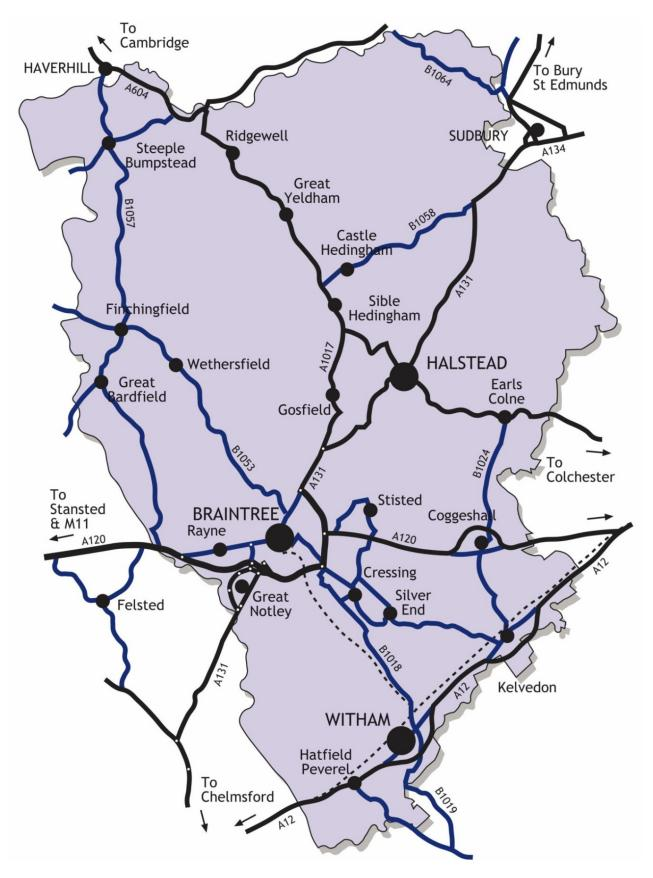


Figure 3.1 District Map

Vision & Objectives

### **4 Vision & Objectives**

#### **Vision for Braintree District**

By 2033, the District will be the most successful in Essex. Jobs and businesses will have increased in both quantity and quality making the District a desirable place to live and work.

Housing growth has been achieved, with the expansion of the main town of Braintree providing sustainable, attractive new homes within a market town setting. Witham, Kelvedon and Feering have also continued to expand making the most of their excellent transport links to provide high-quality homes and new community facilities. Two new garden communities are being built within the District at West of Braintree and Colchester/Braintree borders providing new communities within a high quality environment.<sup>(MM3)</sup> Smaller scale growth will continue in other areas of the District, including Halstead, meeting the local needs of smaller rural communities.

The strategic transport routes of the A120, A12 and rail routes from Braintree and Witham have been improved allowing fast and reliable connections to London, London Stansted Airport, the east coast ports and other key regional centres.

Developments in the District will have been designed and built to the highest quality, making the best use of new technologies to ensure suitability and sustainability now and in the future. High-speed reliable broadband is accessible for all homes and businesses.

All residents in the District will have access to the highest quality community facilities including health and education provision and green infrastructure<sup>(MM4)</sup>. Outstanding leisure facilities continue to be provided to ensure residents can make healthy choices, and retail and other community needs are met. The unique natural and historic environment continues to be protected and enhanced.

Braintree District continues to be an aspirational place to live with a successful economy, wide range of affordable, sustainable homes situated within a high-quality urban and rural landscape, all within easy reach of London and the wider region.

#### **Key Objectives**

**4.1** The strategic part of the Local Plan includes five strategic objectives for the region. The key objectives below relate to the Braintree District and are complementary to the wider strategic objectives.

#### Creating a successful economy

**4.2** To promote a local economy which supports the growth of existing businesses and encourages new entrepreneurial enterprises and employers to locate in the District, by providing high-quality land and buildings in sustainable locations, to meet the needs of businesses.

#### **Retail and Town Centres**

**4.3** To support the changing role of town centres as a location for retail, employment, community services and cultural facilities by encouraging new development and regeneration schemes to support the function of the towns as major service centres. The major regional shopping destination of Braintree Freeport Village<sup>(MM1)</sup> and Retail Park continues to be supported. Shops and retail facilities will also be provided on new developments where appropriate.

#### Housing Need

**4.4** To provide a range of housing sizes, types and tenures which meet local need, including affordable homes, starter homes,<sup>(MM5)</sup> and homes for those residents with specialist accommodation needs. New homes will be created in balanced sustainable communities.

#### **Transport Infrastructure**

**4.5** New developments must contribute towards the improvement of the road network in the District, including schemes to ensure safety and reduce congestion. Developments will make appropriate provision to ensure safety and reduce congestion on the road network.<sup>(MM6)</sup> Developments will make appropriate provision for public transport, walking and cycling, both within developments and connections to the wider network.

#### Broadband

**4.6** To work with Essex County Council and service providers, to secure the earliest availability of universal broadband coverage and the fastest available connections speeds in the District and to ensure that these are made available to all new developments, along with measures to futureproof development for additional technologies.

#### **Education and Skills**

**4.7** To facilitate the best possible education system for District residents of all ages, by supporting the construction of new schools and other educational buildings which support life-long learning and development in the District, providing the skills necessary for businesses to thrive.

#### **Protection of the Environment**

**4.8** To protect and enhance the natural and historic environment and varied landscape character of the District, promoting local distinctiveness and character. Development will be planned with high quality green infrastructure and space for flora and fauna, with no net loss of biodiversity. The Council will seek to minimise the impact of all forms of pollution on the health and amenity of local communities and the natural and built environment.

#### **Good Quality Design**

**4.9** All new developments in the District will be of high-quality design, easily maintainable and will respect the scale, style and setting of the site with reference to historic townscapes, natural landscapes and existing infrastructure. Development should use materials which respect and enhance their setting and contribute to local character.

#### **Healthy Communities**

**4.10** All residents of the District are able to keep active and make healthy choices by ensuring outdoor community areas are preserved and enhanced and appropriate new areas to enable sports and recreation are created. Cycle ways and pedestrian links are also to be provided in all new developments to encourage walking and cycling. Land will be made available to support the expansion of local physical and mental health facilities to support new and growing communities.

#### **Social Infrastructure**

**4.11** Residents of the District should have access to the best local and community facilities which provide inclusive places for communities to meet, play and learn. New developments will make contributions to existing facilities or provide land and contributions for new facilities.

#### Sustainability

**4.12** To ensure that all development takes place in the most well-connected areas, making the best use of sites that have been previously developed. The use of natural resources should be minimised and developments should encourage the use of renewable energy and energy efficiency measures.

#### **Empowering Local People**

**4.13** Creating a planning environment in which local residents and businesses feel fully involved and empowered to engage in shaping the future of the District. Documents are written in a way which is accessible and decisions are taken in a transparent way.

The Spatial Strategy

# **5 The Spatial Strategy**

#### The settlement hierarchy

**5.1** The Spatial Strategy directs development towards the most sustainable locations and provides the framework in which the Local Plan growth is provided. This District specific spatial strategy follows on from that which is set out in the strategic section 1 of the Local Plan for North Essex and completes the picture of the role and functions of different areas within the District.

**5.2** The settlement hierarchy ranks areas of the District in order of their sustainability merits and the size, function and services that each of the areas can offer. It should be noted that this does not mean that a proportionate amount of growth should be allocated to each of these areas, as constraints to new growth may exist.

**5.3** Whilst large parts of the District are rural, by focusing future development on highly accessible locations this will reduce the need to travel. Good accessibility means that the community can meet their needs easily and without always needing a car. Accessibility can be improved by locating development at accessible locations and improving public transport, walking and cycling facilities and services.

**5.4** The spatial strategy and hierarchy has been formulated to provide the most sustainable locations for new growth in the District in accordance with the golden thread of sustainable development which should run through all planning decisions. The settlement hierarchy has been completed through reference to the three dimensions of sustainable development:

- The availability of local employment
- The availability of local sustainable transport links including education, small shops, pubs and eateries, community hall and open space and health care facilities.
- Natural, built and historic environment constraints

#### Towns

**5.5** These are the largest urban areas in the District but are nevertheless relatively small market towns in the wider context, with populations of around 50,000 (Braintree, Bocking and Great Notley), 25,000 Witham and 12,000 Halstead.

#### **Key Service Villages**

**5.6** The Key Service Villages are large villages who serve a wider rural hinterland. The ability to meet day to day needs is normally possible in a Key Service Village through the availability of early years and primary schools, primary health care facilities, convenience shopping facilities, local employment opportunities and links by public transport and road to the larger towns. Development may be considered sustainable within a Key Service Village, subject to the specific constraints and opportunities of that village.

**5.7** Kelvedon and Feering are two separate villages, but functionally act as a whole, with services and facilities in one, serving the population of the other. As such for the purpose of the settlement hierarchy they are both treated as key service villages, but it will be important that they maintain their own identity and character.

#### **New Garden Communities**

**5.8** At present there is no existing population centre for the proposed new communities within the District (Marks Tey is within Colchester Borough). However it is considered that given the scale of development and infrastructure being proposed within the Plan period that the new communities be considered as Key Service Villages. As they progress they will move up the spatial hierarchy to Towns.<sup>(MM7)</sup>

#### **Second Tier**

**5.9** Second tier villages are those which may not serve a wider hinterland but provide the ability for some day to day needs to be met, although they lack the full range of facilities of a Key Service Villages. Development of a small scale may be considered sustainable within a second tier Village, subject to the specific constraints and opportunities of that village.

#### **Third Tier**

**5.10** All other villages which have a development boundary are considered third tier villages. These are the smallest villages in the District and lack most of the facilities required to meet day to day needs. They often have very poor public transport links and travel by private vehicle is usually required. When considering the tests of sustainable development, these will not normally be met by development within a third tier village.

#### The Countryside

**5.11** All other areas of the District, including hamlets and small groups of homes, which are outside development boundaries are considered to be within the countryside. In order to protect the intrinsic beauty of the countryside, development here is normally restricted to that which supports countryside uses.

#### **Neighbourhood Plans**

**5.12** As at September 2020 there are three adopted Neighbourhood Plans in the District (at Bradwell with Pattiswick, Cressing and Hatfield Peverel). A further ten villages have applied to designate a Neighbourhood area and are working on the production of a Neighbourhood Plan. There are currently eight Neighbourhood Plans underway in the District in the villages of Bradwell with Pattiswick, Cressing, Coggeshall, Feering, Great Saling with Bardfield Saling, Great Yeldham, Hatfield Peverel and Kelvedon.<sup>(AM4)</sup> The Neighbourhood Plans cannot allocate less housing than the Local Plan proposes but they can allocate more.

Towns	Braintree with Bocking and Great Notley
	Witham
	Halstead
Key Service Villages	Coggeshall
	Earls Colne
	Hatfield Peverel
	Kelvedon with Feering
	Sible Hedingham
	West of Braintree Garden Community
	Colchester Braintree Borders Garden Community
Second Tier	Bures Hamlet
	Cressing Tye Green
	Finchingfield
	Great Bardfield
	Great Yeldham
	Rayne
	Silver End
	Steeple Bumpstead
Third Tier	Ashen
	Audley End
	Belchamp Otten
	Belchamp St Paul
	Belchamp Walter
	Blackmore End
	Black Notley
	Bradwell
	Bulmer

Bulmer Tye
Castle Hedingham
Colne Engaine
Cornish Hall End
Cressing
Foxearth
Gestingthorpe
Gosfield
Great Maplestead
Great Saling
Greenstead Green
Helions Bumpstead
High Garrett <sup>(MM8)</sup>
Lamarsh
Little Maplestead
Little Yeldham
Nounsley
Panfield
Pebmarsh
Ridgewell
Rivenhall
Rivenhall End
Shalford
Shalford Church End
Stambourne Chapelend Way
Stambourne Dyers End
Stisted

Sturmer
Surrex (Coggeshall)
Terling
Tilbury Juxta Clare
Toppesfield
White Colne
Wethersfield
White Notley
Wickham St Paul

#### **Spatial Strategy**

**5.13** Taking into account the above hierarchy, along with the constraints and opportunities which have been identified and drawn out in the evidence base, including but not limited to the Sustainability Appraisal, Landscape Character Appraisal and Highways Option Assessment, the spatial strategy for the Local Plan is;

That the broad spatial strategy for the Braintree District should concentrate development on the town of Braintree, planned new garden communities,<sup>(MM9)</sup> Witham and the A12/Great Eastern Mainline corridor and Halstead.

**5.14** An appropriate amount of new development will be brought forward primarily in other Key Services Villages and Second tier villages to support thriving rural communities.

#### **Development Boundaries**

**5.15** Development boundaries provide a guide to where the Council believes new growth should be directed. Primarily, development boundaries mark the existing built form of a town or village and represent the distinction between a built up area and its surrounding countryside. This is in line with the 2012<sup>(AM1)</sup> NPPF core planning principles outlined in paragraph 17 which note that the Council should; "take account of the different roles and character of different areas, promoting the vitality of our main urban areas, protecting the Green Belts around them, recognising the intrinsic character and beauty of the countryside and supporting thriving rural communities within it;"

**5.16** Development boundaries within this document have been set in accordance with the Development Boundary Review Methodology which can be found in the evidence base. They will be revised periodically through the Local Plan and Neighbourhood Plan to ensure they meet the needs of their community.

**5.17** Development within a development boundary is generally considered sustainable and acceptable in principle subject to the detailed assessment of issues such as design, amenity, highways and impact on historic assets. The approach that the Council will take in assessing these matters is set out in policies within this Plan.

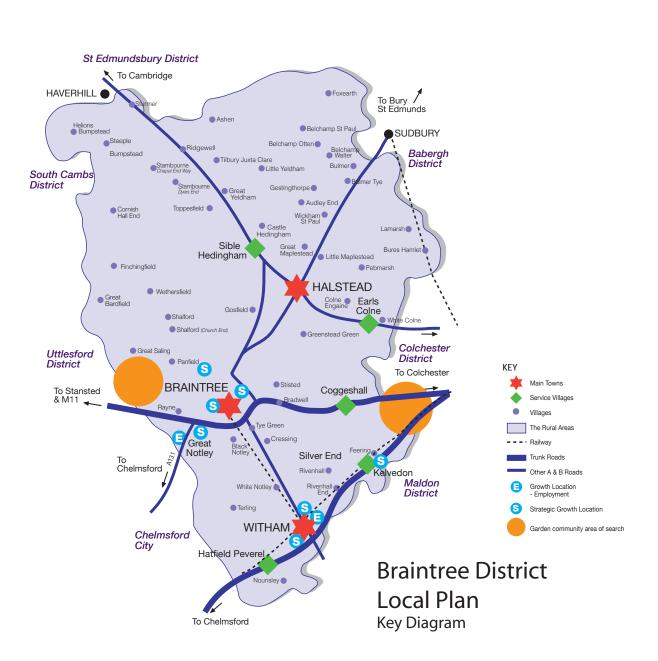
**5.18** Outside of the development boundaries, it is considered that new development would not normally be able to meet the 2012<sup>(AM1)</sup> NPPF core planning principles set out in paragraph 17<sup>(AM5)</sup> and that the test of sustainable development would be unable to be met. Areas outside of a development boundary are considered 'Countryside'.

#### **Policy LPP 1**

#### **Development Boundaries**

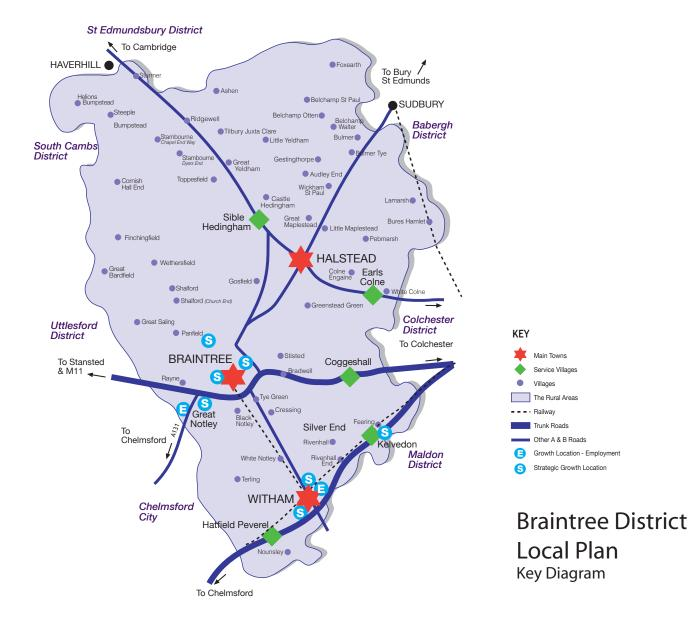
Within development boundaries, development will be permitted where it satisfies amenity, design, environmental and highway criteria and where it can take place without material adverse detriment to the existing character and historic interest of the settlement.

Development outside development boundaries will be strictly controlled confined to uses appropriate to the countryside whilst also protecting and enhancing valued landscapes, sites of biodiversity or geological value and soils<sup>(MM10)</sup> to protect the intrinsic character and beauty of the countryside.



### Braintree District Local Plan Key Diagram

#### DELETED



(MM11)

Picture 5.1

A Prosperous District

# **6 A Prosperous District**

### A Strong Economy

**6.1** The Council is committed to facilitating prosperity for all in the District. This section sets out policies that will facilitate this aspiration.

**6.2** The national policy context is provided by the 2012<sup>(AM1)</sup> NPPF, according to which the Council should:

- Positively and pro-actively encourage economic growth
- Set criteria or identify strategic sites to meet anticipated needs over the plan period
- Support existing business sectors and plan for new business sectors likely to locate in the District
- Plan positively for the location, promotion and expansion of clusters or networks of knowledge-driven, creative or high technology industries
- Identify priority areas for economic regeneration
- Review land allocations and avoid the long-term protection of sites allocated for employment use, where there is no reasonable prospect of a site being used for employment

**6.3** Situated between the major urban centres of Colchester and Chelmsford, and close to Cambridge and London and the international hubs of London Stansted Airport and the Haven ports, Braintree District is well located to support business growth and inward investment. The District is just 45 minutes from central London and has good rail and road links to London and the wider region. This location heavily influences the economy of the District.

**6.4** At the regional level Braintree District falls within the boundaries of the South East Local Enterprise Partnership (SE LEP). The SE LEP growth deal for the period between 2015 and 2021 aims to create up to 45,000 new jobs and see 23,000 new homes built. The Deal has the potential to generate £700m of public and private investment and brings new responsibilities and flexibilities.

**6.5** Essex County Council's Economic Growth Strategy sets out an economic vision for the county, which aims for Essex to continue to specialise in growth sectors such as advanced manufacturing, low-carbon technologies and logistics.

**6.6** The District is also part of the Haven Gateway Partnership which is a public/private partnership set up in 2001. The partnership embraces ports and logistics but also drives economic growth more generally across the whole area. The A120 Haven Gateway corridor is designated by the SE LEP as an enterprise corridor where much of the employment growth will be located alongside the A120.

**6.7** Out commuting is a feature of the District and more residents leave the District to work, than work within the District. However, over two thirds of the jobs located within the District are taken by local residents. Those who work in the District earn on average less than those living in the District, whose wages are higher than the Essex and national average.

**6.8** The economy of the District is dominated by small and medium-sized businesses. It retains a relatively large proportion of industrial-type occupations, and whilst there are a growing number of jobs in the office-based sector, this is significantly below the Essex and national averages. Most

employment areas are located around the main towns of Braintree, Halstead and Witham, as well as a large rural business park at Earls Colne Airfield, but rural employment also plays an important part of the economy. ECC has undertaken a 'Grow on Space Feasibility Study' to explore the need for employment 'Grow-On Space' within the County. Such flexible employment space, between 100 – 300 sq m in scale, is required to enable flexible premises for businesses to move on from incubation / enterprise centres / start-up spaces, and free up the units for other start-ups. The Essex Economic Commission also identified an inadequate supply of flexible tenures (eg. Grow-on Space), which is holding back successful businesses that want to expand and grow. Braintree DC will consider which interventions are the most appropriate and viable to ensure the provision of flexible local employment space (by tenure) in the plan area.<sup>(AM6)</sup>

**6.9** Education and skills are an important part of the economy as a well-educated and qualified population is good for the economic health and attractiveness of the District for new and existing businesses. It is important that new development makes sufficient provision for education, including new school places, and when necessary, the identification of new sites for schools and nurseries. Protection and expansion of existing schools and nurseries is also likely to be necessary where sufficient outdoor space can be provided.

**6.10** The quality of schooling is also vital, and it is important to ensure that the people of the District have the opportunity to meet their full potential. A range of educational opportunities should be provided including practical vocational training and on the job training such as apprenticeships. Education is a continuing process and opportunities should be available for all age groups to expand their skills and knowledge base.

**6.11** There is a real opportunity therefore within this Plan period to create significant economic growth within the District which could build on the recent growth sectors in the local economy of finance and insurance, for example, to reverse out commuting trends and bring more high-value, high skilled jobs to the District.

#### Location of Employment Land

**6.12** An Employment Land Needs Assessment (ELNA) was completed by consultants Aecom in 2015 and used employment projections from the East of England Forecasting Model (EEFM) together with additional local information to recommend the amount of additional floorspace or land that is required to meet forecast employment needs. Policy SP4 in the section 1 Local Plan has confirmed that Braintree should deliver between 20.9 and 43.3ha of new employment land.<sup>(AM7)</sup>

**6.13** Table 4-1 of the ELNA identifies 29 designated and non-designated clusters of which the majority is located at three large industrial areas, one each in Braintree, Witham and Halstead, with smaller allocations at Strategic Allocations and the Garden Communities. Employment land identified was categorised into either Employment Policy Areas (Mixed B class) or Business Use (Exclusively B1)<sup>(AMB)</sup> through Local Plan Policies LPP2 and LPP3.

**6.14** In terms of office space the study recommends that 53,400 sqm of additional office space is required to meet the demand. This amount of floorspace is difficult to convert to hectares because depending on their locations office buildings in particular can take very different forms. Taking the mid point, after applying a plot ratio of 1:0.25ha to 1:0.4ha means that the District would need to allocate 19.5ha of additional B1 business space (see ELNA 2015, footnote 84).<sup>(AM9)</sup>

**6.15** The study also found that whilst there was an estimated decline in manufacturing in the District, there would continue to be increasing demand for logistics in the District. 9.2ha of net new requirement is needed pursuant to a medium growth scenario including a degree of frictional vacant land for choice and competition. Several poorly located or non-functioning employment sites were recommended to have their designation for employment uses removed and therefore the overall new requirements for industrial land is 30.1ha within the Plan period.<sup>(AM9)</sup>

**6.16** There are two significant areas of employment development which have already been approved in the 2011 Core Strategy and these are proposed to be rolled forward into the new Local Plan. These were an extension to the Springwood Drive industrial area in Braintree, as part of a wider mixed-use scheme and a site off the A131 near Great Notley called Eastlink 120. This is intended to be an Innovation and Enterprise Business Park. The site has an approved Masterplan, available on the Council's website.<sup>(AM10)</sup>

**6.17** For the purposes of this policy, viable and sustainable means that proposals for redevelopment must demonstrate that continued employment use is not possible, based on marketing, viability and other appropriate tests.

### **Location of Employment Land**

The Council and its partners will be driving forward the growth of the economy in the District and provide for the 32.1ha of industrial land and 19.5ha of office land in the District to support this.

All employment sites and sites or buildings in current or recent use as an employment site, will be retained for such uses where they continue to offer a viable and sustainable location for such employment uses.

New strategic employment sites to meet the needs set out within Policy SP5, and the proposed uses for those sites are set out in the table below.

Ref	Site	Proposed Uses	Area (ha)
a)	Extension to Springwood Drive industrial area in Braintree	10ha employment policy area.	10
b)	Land to the west of the A131 at Great Notley	18.5ha Innovation and Enterprise Business Park for uses in the <del>B1-E(g)</del> , B2, B8.	18.5
	' <del>Eastlink Horizon</del> 120'	The Council has an approved LDO for the site	
		Part of the site may be developed for a hotel (C1 use)	
		B8 uses should be restricted to no more than 40% of the total floor area and no single unit should be larger than 7,500sq m.	
		The site also includes 7ha of structural landscaping.	
c)	Extension to Eastways Industrial Estate, Witham, in Rivenhall Parish	Employment policy area	6.8

Ref	Site	Proposed Uses	Area (ha)
d)	Extension to Bluebridge Industrial Estate, Halstead	Employment policy area	2
e)	Land East of Great Notley	Up to 3ha employment policy area. To be determined through Masterplan Framework	3
f)	Land East of Broad Road	Up to 3ha employment policy area. To be determined through Masterplan Framework	3
g)	Land at Feering	Up to 4ha employment policy area. To be determined through Masterplan Framework	4
h)	Maltings Lane Business Park (Gershwin Park)	Retained allocation for business uses	3.8
Major Business Park on the West Braintree Garden Community		To be determined through a Strategic Growth DPD	
Major Business Park on the Marks Tey Garden Community		To be determined through a Strategic Growth DPD	
Total identified new employment land allocations for B1, B2 and B8: 51.142			51.142.1 <sup>(MM12)</sup>

# **Employment Policy Areas**

**6.18** Employment policy areas are general use 'traditional' business parks and industrial estates within the District, where a range of employment uses locate. The major locations for employment in the District such as Eastways in Witham and Springwood Drive in Braintree are allocated as employment policy areas. In these areas the Council will seek to ensure that the predominant use should be for employment, including office, light industrial, manufacturing and storage and distribution. Repair of vehicles, waste management facilities and a limited amount of services to support the workers or businesses on the site may also be suitable in some locations.<sup>(AM11)</sup>

6.19 However, in recent years there has been a greater proportion of uses on employment areas turning to other uses such as personal storage, gyms and leisure facilities. The Council wishes to preserve business parks for class B employment use with the following policy. In September 2020 the use class order was amended and the Commercial E use class was created incorporating uses

previously considered as B1, A1, A2, A3, D1 and D2. This means that employment buildings used for offices or light industrial processes and research can now be converted to other uses within class E without the need for planning permission.<sup>(AM12)</sup>

6.20 Development or change of use to a non-employment use will only be permitted when it would not detract from the employment use of the remaining sites in the area and; where new developments or changes of use impact on existing business, adequate mitigation measures are designed into the new site. Use Class E in certain circumstances could lead to a loss of employment land for traditional employment purposes. The Council will seek to minimise unacceptable impacts on parking, traffic and amenity of businesses located on employment sites that would impair their long term functionality or operation. (AM13)

#### **Employment Policy Areas**

Employment policy areas are identified on the Proposals Map, where the following uses will be considered appropriate and will be permitted and retained;

- Business (Use class B1) general industrial (Use class B2) and storage and distribution (Use class B8) Office use, research and development, and industrial processes (other than industrial processes falling within Use Class B2) (use class E(g))
- b. (was a) General industrial (use class B2) and storage and distribution (use class B8)
- c. (was b) Repair of vehicles and vehicle parts
- d. (was c) Waste management facilities as appropriate taking into account neighbouring uses
- e. (was d) Services specifically provided for the benefit of businesses or workers based on the employment area

# Changes from B2 or B8 to E will not be permitted.<sup>(MM13)</sup>

Site Name	Area (ha)
Sturmer Industrial Estate, Haverhill	12.3
Hunnable Industrial Estate, Great Yeldham	2.8
Rippers Court, Sible Headingham	2.3
Gosfield Airfield	5.7
Broton Drive Industrial Area, Halstead	3.7
Halstead Town Centre	1
Bluebridge Industrial Estate, Halstead	25.3
Riverside Business Park, Earls Colne	2.2
Earls Colne Airfield	23.9
Springwood Industrial Estate, Braintree	63.3
Skyline 120, Great Notley	19.5
Braintree Town Centre	21.8

Allshot's Farm, Kelvedon	1.7
Coggeshall Industrial Area	3.7
London Road, Kelvedon	0.8
Kelvedon Railway Station	2.2
Eastways, Witham	41.3
Freebournes, Witham	42.5
Lynderswood Farm, Black Notley	6.9
Premdors, Sible Headingham	0.2
Total	283.1

### **Kelvedon Park**

**6.21** Essex Fire and Rescue currently operate their headquarters from Kelvedon Park. An additional allocation of 3.3ha to the east is proposed to accommodate additional emergency services facilities, including training facilities. These are supported by the Council in principle, subject to compliance with national policy and the remaining policies in the Local Plan.

#### **Kelvedon Park**

Land at the Essex Fire & Rescue Service HQ, Kelvedon Park is allocated as a Special Employment Area specifically to meet the requirements of the emergency services for;

- a. Emergency Services facilities
- b. Training facilities
- c. Car Parking
- d. Vehicle maintenance facilities

An additional 3.3ha extension is allocated on the Proposals Map. Any further development is supported providing the following criteria are met;

- Additional development on site must provide sufficient parking.
- Appropriate boundary screening is required to the rear of the site.
- Additional development must retain the parkland setting to the front of the site.

## **Policy LPP 5**

#### Allshot's Farm, Rivenhall

The Former Polish Campsite at Allshot's Farm (South of Rivenhall Airfield) is allocated for employment use with structural landscaping. Due to this site's rural nature, redevelopment will be considered appropriate subject to all the following criteria:

- a. Any applications accompanied by an external lighting scheme would need to demonstrate that the site would not cause unnecessary light pollution and would be appropriate to the rural setting of the site
- b. A full landscaping scheme would be required
- c. Structural landscaping is protected from development and any new proposals will provide suitable additional landscaping which minimises developments impact on the countryside

# **Business Parks**

**6.22** The Council has also identified a number of employment areas which are not suitable for more general industrial or distribution uses by virtue of the surrounding uses, location, or access to the strategic road network. Therefore a number of employment sites, often in rural areas, are proposed for B1 business uses only. The Council has historically identified a number of employment areas which by virtue of their location, often in rural areas, are only suitable for office or business uses. The new use class order introduced in September 2020 has removed the B1 use class and those uses now fall within a wider commercial E use class which also includes a range of other uses.

### **Policy LPP 6**

### **Business Parks**

Employment locations for Use class B1 Business Parks business uses are identified on the Proposals Map. To maintain the character of these sites only uses falling within Use class B1 business will be permitted., and to meet identified needs, they are allocated for office use, research and development, and industrial processes (other than industrial processes falling within Use Class B2).<sup>(MM14)</sup>

Site Name	<u>Area (ha)</u>
Blois Meadow Business Centre, Steeple Bumpstead	<u>0.9</u>
Atlas Works, Earls Colne	<u>1.5</u>
Threshelfords, Feering	<u>2.7</u>
Witham Town Centre	<u>3.5</u>
Maltings Lane, Witham	<u>3.8</u>
	<u>Total</u> <u>12.4</u>

# **Design and Layout of Employment Policy Areas and Business Parks**

### **Design and Layout of Employment Policy Areas and Business Parks**

**6.23** Appropriate layout and design of Employment Policy Areas and Business Parks is important in attracting and retaining users on the site and creating a pleasant environment for people to work.

**6.24** Employment Policy Areas and Business Parks are expected to be designed to a high quality which includes suitable access for staff, delivery and service vehicles, pedestrians, public transport and cyclists, in a safe environment.

6.25 Layouts must be attractive but also practical and easy to maintain to ensure the long term success of an employment area. Many older employment areas in the District suffer from a lack of car parking, which can lead to a poor quality environment and overflow parking onto adjoining residential areas. Insufficient parking in employment areas also leads to problems with access and servicing.

# Policy LPP 7

### Design and Layout of Employment Policy Areas and Business Parks

New Employment Policy Areas and Business Parks are expected to be designed to a high quality which includes suitable access for staff, delivery and service vehicles, pedestrians, public transport and cyclists, in a safe environment.

On existing Employment Policy Areas and Business Parks, proposals for changes to the layout of the site, or buildings will only be approved where all the following criteria are met:

- a. The design is in keeping with the remainder of the employment area and does not appear to be visually cramped
- b. Structural landscaping will not be undermined
- c. Parking is provided at the standard required
- d. Where parking for the whole site does not meet standards, additional overspill parking areas and/or improvements to effectively encourage sustainable travel should be considered.<sup>MM15</sup>

# **Rural Enterprise**

**6.26** Whilst most large-scale employment development should be directed towards the larger towns in the District, smaller scale employment in rural areas should be supported. This applies to all types of businesses but also those businesses that may be specifically related to rural areas, for example, farm diversification schemes or tourist and visitor facilities. Businesses located in the rural areas contribute significantly to the economy of the District and provide local employment opportunities to those living in rural areas which might be accessible by walking and cycling.

**6.27** The success and growth of businesses in rural areas must be balanced against the retention of the rural character and the high-quality landscape. Some locations outside of the main towns but close to the strategic road or rail networks for example, may be more suitable for larger scale employment development than those which are located in more isolated parts of the District. Existing buildings in rural areas should be utilised wherever possible when additional space is required before new buildings are considered.

**6.28** This policy should also be used to assess proposals for farm diversification projects where planning applications are required. Farm diversification is regarded as on-farm development which supports ongoing agricultural activity, either by adding value to existing operations, or introducing new income streams, which remain under the control of the same farm enterprise. Proposals specifically for farm diversification may be located in relatively unsustainable locations therefore conditions may be attached to permissions, which limit the goods to those mainly produced on the holding and limit the overall scale of development.

**6.29** There are some circumstances where rural employment buildings become unused and the District Council must balance the need to ensure that appropriate land is preserved for employment uses but that sites which are redundant or disused can be utilised for alternative uses such as homes.

## Policy LPP 8

### **Rural Enterprise**

Outside development boundaries, proposals for small-scale commercial development, which involve the conversion and re-use of existing buildings that are of permanent and substantial construction and capable of conversion without complete re-building, will be considered acceptable subject to all the following criteria;

a. The location of the site being accessible, and sustainable in terms of the Framework

b. There is no unacceptable impact on protected species or the historic environment

c. The access and traffic generated by the development can be accommodated without adverse impact on the local road network

d. There is no unacceptable impact on residential amenity

e. There is no unacceptable impact on the character of the site or the surrounding countryside and its landscape value

Where it has been evidenced that the conversion of existing buildings on the site is not practical or where there are no existing buildings on the site and where a need has been demonstrated, new buildings shall be well designed, and appropriately sited. New buildings shall be of a form, bulk and design that should not offend local landscape character, and protect and enhance heritage assets and their settings. All such new development shall also be considered against the criteria above.<sup>(MM16)</sup>

# Tourism

**6.30** The District is predominantly rural with opportunities for tourism related development in the attractive villages, towns and surrounding areas. However, a balance should be achieved between supporting the rural economy and protecting the countryside, as stated in the 2012<sup>(AM1)</sup> NPPF.

**6.31** The District has a number of villages and towns that are popular destinations for tourism due to the high quality of their built or historic environment. Such settlements include Finchingfield, Castle Hedingham and Coggeshall. It is important that within these settlements, facilities for visitors are maintained and enhanced in order to promote tourism, without detracting from the features that make them attractive to visitors.

**6.32** To maximise the benefits of tourism to rural economies, tourist development should be located where visitors can access local shops, pubs and other services.

**6.33** Camping and caravan sites contribute in an important way to tourism and to the supply of tourist accommodation supporting the rural economy. However, they should be located appropriately and sufficiently screened to avoid any harmful impact on the setting and character of the countryside.

**6.34** Appropriate research should be carried out into the local tourism market before submitting an application to show that there is a need for tourist accommodation in that area. In some cases this will be subject to independent verification at the cost of the applicant. Proposals to remove occupancy conditions or to change the use of tourist accommodation to permanent residential use will not normally be approved.

**6.35** To ensure that the district's countryside is protected from inappropriate conversations of new tourist accommodation to residential usages, a reasonable business case - i.e. costings and business model, will be required for new tourist accommodation proposals to ensure the long term viability of such proposals. Major tourism proposals are those which require new buildings of significant scale and/or will generate a significant increase in traffic on the local network<sup>(AM15)</sup>

### **Tourist Development within the Countryside**

Proposals for new tourist accommodation and facilities, including extensions to existing tourist accommodation and facilities, within the countryside, will be permitted provided that all the following criteria are met;

- a. The demand for the development has been clearly demonstrated
- b. Large scale Pproposals are connected to and associated with existing facilities or located at a site that relates well to defined settlements in the area and are accessible to adequate public transport, cycling and walking links
- c. They would not materially adversely affect the character, appearance and amenity of the surrounding area, any heritage assets and their setting, and should be well screened
- d. Appropriate, convenient and safe vehicular access can be gained to/from the public highway and appropriate parking is provided
- e. They would not use the best and most versatile agricultural land<sup>(MM17)</sup>
- f. They will be served by adequate water, sewerage and waste storage and disposal systems
- g. They will include a high quality landscaping scheme.

The occupation of new tourist accommodation will be restricted via condition or legal agreement to ensure a tourist use solely and not permanent residential occupation.

In addition, tourist accommodation proposals will be required to include a business plan that will demonstrate the long term viability of the scheme.

# **Shops and Services**

**6.36** Town Centres are key economic drivers for the District and are the primary centres for retail and cultural provision. They provide shopping, services and cultural and recreational opportunities for residents within the District, as well as visitors, and contribute significantly to the local economy and employment.

**6.37** The general principles for retailing and town centre use are set out in the 2012<sup>(AM1)</sup> NPPF. The policy contained within this plan outlines the retail hierarchy of the District, the required floor space for convenience and comparison goods, and food and drink provision such as pub and restaurant uses.

**6.38** The 2012<sup>(AM1)</sup> NPPF states that in order to ensure the vitality of town centres, planning policies should promote competitive town centre environments and the management and growth of centres over the plan period. It states that the extent of town centres and primary shopping areas should be defined, based on a clear definition of primary and secondary frontages in designated centres and Councils should set policies that make it clear which uses will be permitted in such locations.

**6.39** The policies and retail allocations proposed in this document are supported by the Braintree District Retail Study (2015), and its 2018 update produced by Nathaniel Lichfield and Partners<sup>(AM16)</sup>. This study provides a quantitative and qualitative assessment of the need for new retail, leisure and other main town centre uses. It also provides a breakdown of retail requirements for each of the main towns as well as Freeport Braintree Village<sup>(MM1)</sup> and Braintree Retail Park.

**6.40** The majority of projected comparison and convenience growth is identified at Braintree town centre, Freeport Braintree Village<sup>(MM1)</sup> and Braintree Retail Park. Witham and Halstead have limited no<sup>(AM17)</sup> convenience retail growth projected, but have increased comparison floor space up to 2033.

**6.41** The town centres are the primary location for main town centre uses and are the most sequentially preferable location for retail development. The town centre boundaries are shown on the proposal map and their boundaries will be the basis for the application of the sequential test.

**6.42** This policy identifies Braintree, Halstead and Witham town centres as the primary locations for retail, office, leisure and cultural provision in the District.

**6.43** Impact assessments will be required for developments which affect identified town, district and local centres. An impact assessment may also be required if a development proposal could potentially impact on an adjacent authority's retail centre. Of adjacent centres, Sudbury has been identified as being potentially vulnerable and as such an assessment would be required for development proposals above 400sqm gross which may impact on this centre.

### **Retailing and Regeneration**

To ensure the long-term vitality and viability of the District's Town, District and Local Centres, the Town Centres of Braintree, Halstead and Witham will be the primary location for main town centre uses such as retail, office, leisure and entertainment in the District.

Proposals that positively contribute towards creating attractive, vibrant and safe centres offering a diverse mix of uses, including those uses which offer wider community benefit, and that promote and improve choice will be supported. In the main towns proposals which support the diversification of the evening economy, will be supported subject to amenity impact on residents and the surrounding area.

Convenience (Food) retailing across the District is expected to grow-,. Evidence suggests t5with evidence suggesting that across the District 8966 2927sq.m (gross) of new floorspace will be required. For comparison goods (Non-food retailing) 15,869 10,315sqm (gross) will be required and for food and beverage provision 8,304 4506sqm (gross) is needed.

The improvement and regeneration of the town centres will be promoted and the regeneration of the following locations is proposed to meet the identified need for additional retailing, community facilities and services and other main town centre uses.

- Land at Manor Street/Victoria Street, Braintree
- Land at Sainsbury, Braintree
- Land at Tesco, New Street, Braintree
- Land at Newlands Street, Witham

Proposals for Main Town Centre uses will be permitted when a sequential test, and if required an Impact Assessment, demonstrates that there are no sequentially preferable sites which could accommodate the development.

Impact Assessments will be required for main town centre use proposals for sites that are not within a Town, District, or Local Centre, which are in excess of the following floor space thresholds.

- 2,500 sqm (Gross) Braintree Town Centre
- 1,500 sqm (Gross) Halstead and Witham Town Centres
- 1,000 sqm (Gross) Great Notley District Centre and<sup>(MM18)</sup>
- 500 sqm (Gross) Local Centre
- 400 sqm (Gross) Sudbury

The scale of development will need to be consistent with the following hierarchy with larger scale development focused on the town centres:

- Town Centres Braintree, Witham and Halstead town centres
- District Centre Great Notley Neighbourhood Centre
- Local Centres Coggeshall, Earls Colne, Hatfield Peverel, Kelvedon and Sible Hedingham, within local centres proposed as part of Strategic Growth Locations and at Maltings Lane, Witham.

Local Centres will be protected from inappropriate development and enhanced to provide small-scale shops, services and community facilities for local residents.

# **Primary Shopping Areas**

**6.44** Primary shopping areas are defined on the Proposal Map within Town Centres in Braintree, Witham and Halstead. They are made up of primary and secondary retail frontages, which are also defined on the Proposals Map. Primary frontages have been identified as those which attract a higher level of rental income, footfall and where key stores are present and are therefore considered to be the most attractive retail areas within town centres. The secondary frontages have a lower rent profile and are not as attractive to main retail uses. However, it would still be suitable to promote town centre uses in these locations, although more flexibility is appropriate. Uses acceptable in secondary frontages include A1, A2, A3, A4 and A5 and B1 office, D1 (non-residential institutions) and D2 (assembly and leisure) E, F1, pubs or other drinking establishments, hot food takeaways and cinema, concert halls or other music or community venues which are considered sui generis<sup>(AM18)</sup>.

**6.45** Residential uses will not normally be permitted encouraged within primary shopping areas unless they are part of a mixed-use redevelopment for main town centre uses or they are<sup>(AM19)</sup> located on the first floor or above and do not compromise the ability of a shop unit to operate by, for example, the loss of storage space, preparation areas, or delivery areas. The reference to 'street frontage' refers to the entire length of the relevant side of the road within the primary shopping area, measured at ground floor level.

**6.46** It is not proposed to define a 'continuous frontage' as this will be determined on a case by case basis. A road would be considered a break in a frontage.

### Primary Shopping Areas

Within the Primary Shopping Areas, as defined on the Proposals Maps, primary and secondary frontages have been identified. A balance between <del>A1</del> retail shops and non-retail town centre uses has to be maintained in order to secure the vitality and viability of the primary shopping area.

### The following uses will be permitted within primary frontages:

a. Commercial Retail development (Use Class A1 E)

b. Local Community uses (Use class F.2) Proposals for use classes A2- A5 and D1 - D2 provided that:

- It would not result in 3 or more non A1 Use class units in adjoining premises within the primary shopping area
- It would not break a continuous A1 primary retail frontage

### The following additional uses will be permitted within Secondary Frontages:

- Use Classes A1 to A5, B1 and D1 to D2. Pubs and drinking establishments
- Hot food takeaways
- Cinema, concert halls, music venues and similar<sup>(MM19)</sup>

For proposals within Primary Shopping Areas creating more than 2 residential flats above ground floor level, the development should not result in the loss of ancillary storage space or other beneficial use to the extent that it would make a ground floor unit unviable, and the development would not prevent off-street servicing of any ground floor unit.

## **District and Local Centres**

**6.47** The following District and Local Centres are identified in the Plan and the boundaries are defined on the Proposals Map;

### **District Centre:**

Great Notley

#### Local Centres:

- Coggeshall
- Earls Colne
- Hatfield Peverel
- Kelvedon
- Sible Hedingham
- Maltings Lane, Witham

Additional Local Centres will be identified at other strategic growth locations and garden communities<sup>(AM20)</sup> around the District as work on these sites progresses.

### Policy LPP 12

### **District Centre - Great Notley**

Within the District centre as defined on the Proposals Map, the following uses will be permitted:

a. Retail development (Use Class A1). Commercial E use.

b. Proposals for use classes A2 – A5 and D1 – D2 provided that it does not result in the loss of an existing A1 retail use, or where a A1 unit has become vacant, it can be demonstrated through a marketing and viability assessment that an A1 user cannot be found. Use Classes F1, F2, pubs and drinking establishments, hot food takeaways and cinemas, concert halls, music venues and similar providing this does not lead to an over proliferation of these uses to the detriment of the amenity of the surrounding area or viability of the centre.<sup>(MM20)</sup>

c. For proposals creating more than 2 residential flats above ground floor level, the development would not result in the loss of ancillary storage space or other beneficial use to the extent that it would make a ground floor unit unviable and the development would not prevent off street servicing of any ground floor unit.

# **Out of Town Retailing**

## **Freeport Braintree Village**<sup>(MM1)</sup> Outlet Centre and Braintree Retail Park

**6.48** The Freeport Braintree Village<sup>(MM1)</sup> Designer Village Outlet Centre at Braintree opened in 2000. It offers end of line, surplus goods at a discounted price below that which would be found in town centres. The type of goods sold and the discounts which should apply to them are strictly controlled through section 106 agreements, between the Council and the developer. The Outlet Centre is also allowed to sell food for immediate consumption on or off the site. It attracts visitors from outside the local area.

**6.49** Both Freeport Braintree Village<sup>(MM1)</sup> and Braintree Retail Park are very popular and as such parking can be difficult, particularly at peak times. In order to retain sufficient parking and to prevent problems on adjoining roads, the existing parking areas will be allocated for parking, in order to retain them for that purpose. Improvements and additional car parking proposals will be encouraged.

**6.50** The area is well connected to Braintree Town Centre by an hourly train service and a more frequent bus service, which operates during the opening hours of Freeport.Braintree Village<sup>(MM1)</sup> The Council intends that the Outlet Centre and bulky goods provision should be complementary to Braintree Town Centre, rather than competing with it.

**6.51** The Core Strategy did not include Freeport Braintree Village<sup>(MM1)</sup> or Braintree Retail Park within the retail hierarchy as a town, district or local centre, as they do not provide these functions. The Retail Study Update 2015 has confirmed that Braintree Freeport Village<sup>(MM1)</sup> and Braintree Retail Park do not meet the definition of a district centre. The study confirms that both function as specialised comparison shopping destinations, rather than perform a district centre shopping function.

**6.52** The Retail Study Update 2018 and 2015 assessed whether there was a need to improve the retail offer at Braintree Freeport Village<sup>(MM1)</sup> or Braintree Retail Park. It concluded that there is no requirement to improve the quantum, or range of retail offer at these successful retail destinations, over and above the existing retail park extension commitment; however, an undeveloped 'L' shaped area of land to the north of Freeport is allocated for employment or retail warehousing use<sup>(AM21)</sup>.

Areas are allocated on the proposals map for leisure and entertainment to meet the identified need for these uses. In September 2020 the use class order was amended and a new wider class E was created which included those leisure and entertainment uses previously in use class D2.<sup>(AM22)</sup>

### Policy LPP 13

## Freeport Braintree Village<sup>(MM1)</sup> Outlet Centre

The area defined on the Proposals Map as a Factory Designer Outlet Centre shall be maintained for the purpose of a discount shopping outlet centre, and current associated uses<sup>(MM21)</sup>.

### Leisure and Entertainment

The areas identified on the Proposals Map for Leisure and Entertainment shall be retained for leisure and entertainment-related uses. This includes use for indoor sport, recreation or fitness; local community shops (Use Class F2); bingo halls, music venues and other similar uses; and expansion of the existing cinema will be acceptable. Proposals within use class D2 will be permitted.<sup>(MM22)</sup>

### **Policy LPP 15**

### **Retail Warehouse Development**

Retail warehouse development will be permitted within or immediately adjoining town centres and land identified for retail warehousing on the Proposals Map. If no such sites are available then the sequential approach will be applied, together with an impact assessment, if applicable.

Bulky retail pProposals outside of town centres will be required to satisfy all the following criteria:

a. A sequential test and impact assessment which demonstrates that no material harm to an identified Town, District or Local Centre would occur and that no sequentially preferable sites are available

b. Development to be confined to the sale of non-food retail products, of a weighty or bulky nature and associated ancillary goods

c. A Traffic Impact Assessment and travel plan demonstrating that the proposal would not cause any detriment to the local traffic network.<sup>(MM23)</sup>

## **Retail Allocations**

**6.53** The 2012<sup>(AM1)</sup> NPPF states that Local Planning Authorities should allocate a range of suitable sites to meet the scale and type of town centre developments needed in town centres and that this need is met in full. The Council's Core Strategy has identified sites within the three town centres for regeneration and main town centre uses.

**6.54** The Braintree Retail Study and its update (2015 and 2018<sup>(AM23)</sup>) has identified the retail requirement comparison for convenience goods, food and drink, and other leisure uses for Braintree District.

6.55 Sites allocated in this policy would be expected to primarily provide new retail floor space and other main town centre uses, in order to meet the area's retailing needs. Other uses such as residential, may be acceptable as part of a mixed use scheme which is primarily for retail or other town centre uses.

**6.56** The intensification of retail development on existing sites will be supported subject to normal planning considerations, including traffic impact and the provision of, sufficient parking provision for the existing and proposed development. Intensification proposals would also have to satisfy the requirements of the sequential test and, when required, impact assessments.

## Policy LPP 16

### **Retail Site Allocations**

The following sites are identified in the town centres for retailing and other main town centre uses as shown on the Proposals Map:

### Braintree

- Land at Manor Street
- Tesco Store, Car Park and Pound End Mill, New Street
- Sainsbury's Store and Car Park, Tofts Walk

#### Halstead

Former EMD Site, Kings Road

### Witham

Newlands Precinct

### Out of centre retail allocations

New retail provision will also be provided at strategic growth locations, <del>new garden communities,</del> and a site allocations at <del>land north of Freeport and <sup>(MM24)</sup></del> land off Millennium Way, Braintree.

# Homes

# **Housing Allocations**

**6.57** As set out in the Strategic Plan for North Essex, provision of new homes are critical to meet the needs of a growing population and for the effective functioning of local communities. National government policy as set out in the 2012<sup>(AM1)</sup> NPPF requires us to meet our full objectively assessed need for market and affordable homes. Work has been undertaken to establish this need and is set out in the evidence base.

**6.58** It is very important that the homes that are provided are of a size, type and mix which meet the needs of all those in society including older people, families and people with disabilities and that they are of a high-quality design, set in attractive neighbourhoods that offer good connectivity to places where people work with access to a wide range of community facilities and everyday services.

### Housing provision and delivery

**6.59** The Strategic Plan for North Essex sets out the objectively assessed need. For Braintree this figure is 716 new homes per year across the Local Plan period 2013 - 2033. This equates to a requirement to build 14,320 new homes.

**6.60** The Local Plan Housing Trajectory (Appendix 1) demonstrates has allocated an additional potential supply of at least 10% of homes over and above the residual<sup>(AM24)</sup> Local Plan target. This is to guard against future fluctuations in the figure for objectively assessed need and to ensure that there is sufficient flexibility in the Local Plan so that if a number of sites deliver slower than anticipated for example, the objectively assessed need and the five year housing supply requirement can be met.

### Housing Provision and Delivery

The Council will plan, monitor and facilitate the delivery of a minimum of 14,320 new homes between 2013 and 2033. These homes will be located primarily in the Main Towns and Key Service Villages and on the following strategic growth locations.

Strategic Growth Locations	Number of Homes	
	(within the Plan period)	
West of Braintree Garden Community	<del>2,500</del>	
New Colchester Braintree Borders Garden Community	<del>1,150</del>	
East of Great Notley (in Black Notley Parish)	1,750	
Land East of Broad Road, Braintree	1,000	
Former Towerlands Park site, Braintree	<del>600</del> 575	
Land at Feering	<del>750</del> 795	
Wood End Farm, Witham	<del>450</del> 400	
North West Braintree - Panfield Lane	600 825 <sup>(MM25)</sup>	

Sites suitable for more than 10 homes are allocated on the Proposals Map and are set out in Appendix 3.

**6.61** All sites suitable for delivering ten or more homes are allocated for development on the Proposals Map. These are primarily located in accordance with the spatial strategy in the Main Towns and Key Service Villages. Opportunities for development of less than 10 homes within development boundaries, rural exception sites, prior approvals and windfall sites are not specifically allocated on the Proposals Maps.

**6.62** There are two additional strategic growth locations which were allocated in the 2011 Core Strategy at South West Witham - Lodge Farm (partly in Hatfield Peverel Parish) and North East Witham - Forest Road (Rivenhall Parish) which already have planning permission and so are excluded from this table.<sup>(AM25)</sup>

**6.63** Policies in relation to the garden communities at West of Braintree and Colchester Braintree borders are set out in the Strategic Plan for North Essex. Further details on the Garden Communities will be set out in a site specific Strategic Growth DPD.<sup>(AM26)</sup>

6.64 Appendix 1 to the Local Plan includes a full housing trajectory. This includes all the sites which currently have planning permission and sites of 10 or more which are allocated for future development, as well as an allowance for windfall rate. The phasing of the developments set out in LPP17 can be found in this trajectory.

**6.65** Each of the strategic growth locations has a policy to accompany it which sets out the expectations for the delivery of the site and these are set out on the following pages.

### Land East of Great Notley (within Black Notley Parish)

**6.66** This site is the largest urban extension allocation in the Local Plan and will expect to provide a new community linked to both neighbouring Great Notley and Braintree. Whilst in Black Notley Parish, the development will need to ensure that the character of Black Notley village remains separate to the development. Given the scale of the development, an appropriate level of new community services and facilities will need to be provided on the site, and further detail on the extent and quantum of these will be developed during the planning process in consultation with the local residents and Parish Councils.

**6.67** A high standard of design and layout will be expected for strategic growth locations, the production of master plans, and design codes would be encouraged to ensure developments are of the highest standard. In particularly this site will need to consider the impact of the development on nearby historic assets.<sup>(AM27)</sup>

### Strategic Growth Location - Land East of Great Notley, south of Braintree

A Strategic Growth Location has been identified at land east of Great Notley, south of Braintree and is shown on the Proposals Map. Development will be expected to provide;

- Up to 1750 new homes of a mixed size and type appropriate to the area
- Affordable housing as per the Council's policy requirements
- Contributions to the strategic road network in the vicinity of the site which could include the A120 and A131 corridor
- Appropriate employment uses to support a major new community
- A new primary school with co-located 56 early years and childcare nursery (D1 use) on 2.7 hectares of suitable land allocated for education and childcare use as required by the Local Education Authority through S106 Planning Obligations
- Two new 56 place stand-alonge early years and childcare nurseriesy (D1 use) each on 0.13 hectares of suitable land allocated for education and childcare use as required by the Local Education Authority through S106 Planning Obligations
- Financial contributions to secondary education provision as required by the Local Education Authority through S106 Planning Obligations
- Community facilities including a contribution to or location provision of infrastructure for new NHS facilities
- Local retail and food outlets as part of a village centre
- Public open space in accordance with the Open Space Study, and informal and formal recreation in accordance with the playing pitch strategy
- Provision of or contribution towards a Gypsy and Traveller site

The delivery of each facility shall coincide with the completion of different phases of development to ensure that local services are in place when they are needed.

The main access to the site will be from London Road and local access from Notley Road, with additional minor vehicle access from and Bakers Lane, the latter<sup>(MM26)</sup> only if it is an essential requirement of the development. All access points will have to be agreed to the satisfaction of Essex County Council Highways.

The development will be expected to integrate with existing developments and the wider area through provision of public footpaths, cycleways and, where opportunities exist, bridleways. This could be done through the enhancement of existing or creation of new public rights of way.

The development is expected to be planned and delivered in a holistic way, and not as smaller portions of separate development. Development proposals which could compromise the delivery of an identified Strategic Growth Location will be resisted.

#### Land East of Broad Road, Braintree

**6.68** Land East of Broad Road is a partly brownfield site, located in close proximity to Braintree. This is a partly a historic landfill site which also has some employment uses contained within it. Much of it is wild and is valued by local residents for the formal and informal footpaths across the site. The development of this site must be carried out in partnership with the local community, involving them at all stages on the design and evolution of the site from allocation to planning application and beyond.

### Policy LPP 19

#### Strategic Growth Location - Land East of Broad Road, Braintree

A Strategic Growth Location has been identified at Land East of Broad Road and is shown on the Proposals Map. Development will be expected to provide for;

- Up to 1,000 new homes of a mixed size and type appropriate to the area
- Affordable housing as per the Council's policy requirement
- Employment development
- A new primary school, with co-located 56 place early years and childcare nursery (D1 use) on 2.1 hectares of suitable land allocated for education and childcare use as required by the Local Education Authority through S106 Planning Obligations
- A new 56 place stand-alone early years and childcare nursery (D1 use) on 0.13 hectares of suitable land allocated for education and childcare use as required by the Local Education Authority through S106 Planning Obligations
- Local retail facilities and contributions to other community facilities as appropriate, including local health facilities
- Public open space in accordance with the Open Space Study, formal recreation in accordance with the Playing Pitch strategy and informal recreation, which would include improvements to the River Walk to the south of the site and public right of way suitable for all users linking to the town centre
- Provision of or contributions towards a Gypsy and Traveller site

The main vehicular access to the site will be from a new roundabout on the A131 with an additional local minor<sup>(MM27)</sup> vehicle access from Broad Road. All access points will have to be agreed to the satisfaction of Essex County Council Highways.

The provision of facilities shall coincide with the completion of different phases of development to ensure that local services are in place when they are needed.

#### **Former Towerlands Park Site**

**6.69** The former Towerlands golf, equestrian and conference centre closed a number of years ago and has remained vacant since that time. The site is therefore part previously developed. The site would benefit from working with the developer of the neighbouring North West Braintree Growth Location to ensure a comprehensive redevelopment for this part of Braintree.

### Policy LPP 20

#### Strategic Growth Location - Former Towerlands Park Site

A Strategic Growth Location has been identified at Towerlands Park and is shown on the Proposals Map. Development will be expected to provide;

- Up to 600 575 new homes of a mixed size and type appropriate to the area
- Affordable housing as per the Council's policy requirements
- Primary school or contributions towards new primary school provision in the locality
- A new 56 place stand-alone early years and childcare nursery (D1 use) on 0.13 hectares of suitable land allocated for education and childcare use as required by the Local Education Authority through S106 Planning Obligations
- All access points will have to be agreed to the satisfaction of Essex County Council, as Highway Authority
- Community facilities, including contributions to local or provision of infrastructure for new NHS facilities
- Local retail facilities
- Public open space in accordance with the Open Space Study and formal recreation in accordance with the Playing Pitch Strategy<sup>(MM28)</sup> and informal recreation including landscaping to the rural edge

The main access to the site will be from Deanery Hill/Panfield Lane, an additional vehicle access will be sought from the Growth Location to the south at North West Braintree. All access points will have to be agreed to the satisfaction of Essex County Council Highways.

The delivery of each facility shall coincide with the completion of different phases of development to ensure that local services are in place when they are needed.

#### **North-West Braintree**

**6.70** The north-west Braintree growth location was originally allocated in the Council's Core Strategy (2011) as a mixed use growth location. A Master Plan for the site was agreed in 2013 and will remain as a guide for the general principle of development on the site in terms of layout, design and composition of development including retail provision. The policy below reiterates many of the key expectations for the site, with the addition of greater flexibility on its employment provision. <sup>(AM28)</sup> A spine road linking Panfield Lane and Springwood Drive is an essential piece of infrastructure for this development and must be delivered in the early phase of development. It should also be designed to allow for the possibility of an extended spine road to serve development to the north of this site if required.

### **Policy LPP 21**

#### **Strategic Growth Location - North West Braintree**

A Strategic Growth Location has been identified at North West Braintree, east of Panfield Lane, north of Springwood Drive, Braintree and is shown on the Proposals Map. Development will be expected to provide for;

- Up to 825 600 new homes of a mixed size and type appropriate to the area
- Affordable housing as per the Councils requirement
- 10ha of employment development
- Land for aA new primary school with co-located early years and childcare nursery on 2ha
  of suitable land allocated for education and childcare use and contributions to existing
  education facilities
- Early years and childcare facilities potentially co-located with any new primary school
- A local centre including retail, and other appropriate uses
- Contributions to other community facilities as appropriate, including sports facilities
- Public open space, in accordance with the Open Space Study, formal and informal recreation, in accordance with the Playing Pitch Strategy and community sports facilities
- Public rights of way suitable for all users linking to the existing rights of way network
- A spine road connecting Springwood Drive to Panfield Lane
- Community facilities including a contribution to or provision of infrastructure for new NHS facilities<sup>(MM29)</sup>

### Land at Feering

**6.71** A site to the south east of Feering village, between the current built development and the A12 and between the A12 London Road and the railway line is being promoted for a residential led scheme. To the east of the A12 land is proposed for recreation and, open spaces uses and as such has been excluded from the Strategic Growth Location and/or green infrastructure, subject to the most appropriate masterplanning solution. The landowner also owns land to the south west of the cricket pitches, north of the railway line which may also be appropriate for recreation, open space or green infrastructure uses, this land should also be considered through an illustrative masterplan, parameter plans, design codes<sup>(AM29)</sup>.

**6.72** The site whilst in three parcels is expected to come forward as a single comprehensive development site which tackles the issue of infrastructure and access, community facilities and contributions at a strategic level. A comprehensive masterplan will be required to support the submission of any planning application.<sup>(AM29)</sup>

**6.73** Development will be required to follow any associated neighbourhood policies (e.g. design, housing mix and density) in the Feering Neighbourhood Plan.

**6.74** An all movements access junction onto the A12 at Feering is a requirement of this strategic growth location and as such development will need to be timed to coincide with the provision of that junction. Suitable links from the development to the junction and Inworth Road, will also need to be provided to the satisfaction of the highways authority. Appropriate access to the A12 is a requirement of this strategic growth location. The Council will work with the landowner, Highways England and Local Highway Authority to undertake further modelling/testing to determine the appropriate triggers and timings for the development. Access from the development to the A12, Inworth Road and London Road, will also need to be provided to the satisfaction of the satisfaction of the satisfaction of the satisfaction of the development.

**6.75** In addition to the standard requirements for open space, the landowner is proposing additional land to the other side of the current A12 to be development for community open space. This is allocated as such on the Inset Map. However a revised route of the A12 in the vicinity could have implications for this allocation.<sup>(AM29)</sup>

**6.76** Any development will be expected to contribute to an improved on site drainage infrastructure, gGiven the existence of a the Domsey bBrook on the southern edge tip of the site and some localised areas being at risk of flooding any application must be supported by a Flood Risk Assessment and drainage strategy. The parameter plans will need to ensure that the sequential test is applied within the site and that buildings avoid flood zones 2 or 3. There are other small areas of surface water flooding indicated around the land parcels, but which appear to be localised and it is likely that they could be mitigated by the use of appropriate SuDS techniques and levels.<sup>(AM29)</sup>

### **Strategic Growth Location - Land at Feering**

A Strategic Growth Location has been identified at land south east of Feering and is shown on the Proposals Map. Development will be expected to provide;

- Up to 750 Around 835 new homes of a mixed size and type appropriate to the area
- Affordable housing as per the Council's policy requirements
- Appropriate employment generating uses to support the new community
- Location for a new primary school or community centre A new primary school with co-located early years and childcare nursery on 2.1 ha of suitable land allocated for education and childcare use or the expansion of Feering School
- Financial contributions to primary and secondary education provision as required by the Local Education Authority through S106 Planning Obligations
- Two A new 56 place stand alone early years and childcare facilities, potentially co-located with any new primary school nursery on 0.13 hectares of suitable land allocated for education and childcare use or potentially co-located with any new primary school site
- Provision of a community centre or a financial contribution towards off site provision of the same
- Community facilities including a contribution to or location provision of infrastructutre for new NHS facilities
- Retail Provision
- Public open space in accordance with the Open Spaces Study, and informal and formal recreation in accordance with the playing pitch strategy including a new country park to the south of the current A12.
- Safe cycle and pedestrian access between all parts of the development and Kelvedon and Feering
- Provision for or contributions towards a Gypsy and Traveller site
- Contributions to an all directions A12 junction at Feering highway and transport infrastructure as required by the Highway Authorities
- Provision of a new connection between Inworth Road and London Road

Development must be designed to ensure no substantial harm to should conserve and where opportunities arise enhance the Conservation Areas and their settings, preserve listed buildings and Scheduled Ancient Monuments and other heritage assets located in the vicinity of the site their settings

The delivery of each facility shall coincide with the completion of different phases of development to ensure that local services are in place when they are needed.

Development proposals which would compromise the delivery of an identified and coherent<sup>(MM30)</sup> Strategic Growth Location will be resisted.

### Wood End Farm, Witham

**6.77** This site is adjacent to the Lodge Farm site which is starting to be built out and on the opposite side of the road from the Maltings Lane development which is coming close to completion. The site should contribute to and enhance the facilities, which are already being provided in this area to provide a comprehensive and well-planned gateway into Witham.

## Policy LPP 23

### Strategic Growth Location - Wood End Farm, Witham

A Strategic Growth Location has been identified at Wood End Farm, Witham and is shown on the Proposals Map. Development will be expected to provide;

- Up to 450 400 new homes of a mix size and type appropriate to the area
- Affordable housing as per the Council's policy requirements
- Formal and informal Public open space in accordance with the Open Space Study, informal and formal recreation in accordance with the Playing Pitch Strategy play space and allotments including an appropriate countryside edge to the development and buffering to the railway line
- A new 30 place-stand alone early years and childcare nursery (D1 use) on 0.065 hectares of suitable land allocated for education and childcare use as required by the Local Education Authority through S106 Planning Obligations
- Financial contributions to primary education provision as required by the Local Education Authority through S106 Planning Obligations
- Contributions to other community facilities including health provision as required by the NHS Community facilities including a contribution to or location provision of infrastructure for new NHS facilities<sup>(MM31)</sup>

Appropriate vehicular access and improvements as necessary to local road network. Contributions and a route for a cyclepath/footpath between the site and Hatfield Peverel railway station.

The delivery of each facility shall coincide with the completion of different phases of development to ensure that local services are in place when they are needed.

#### Land East of Halstead High Street

**6.78** This is a substantial site in numerous private ownerships to the rear of the main Halstead High Street. The site is very well located close to the main facilities of the town but has a series of constraints which have made development on the site difficult to achieve.

### **Comprehensive Redevelopment Area - Land East of Halstead High Street**

Land east of Halstead High Street between The Centre and Factory Terrace is allocated as a Comprehensive Redevelopment Area which could include new homes, retail and commercial space, open space and community uses.

Redevelopment of the site will need to address the following issues;

- Satisfactory vehicular, servicing and pedestrian access to the site from the adjoining streets
- Appropriate provision of parking, open space and community space
- Protection of the setting of listed buildings and enhancement of the Conservation Area including the retention and refurbishment of the at least one air raid shelters<sup>(MM32)</sup>
- Retention of protected trees and habitat for protected species
- Protection of important views into the site, including those from across the valley

#### Mount Hill, Halstead

**6.79** This site is allocated, justified on the basis for the need for specialist housing for people with physical impairments and learning disabilities. The scheme is therefore expected to include the minimum market housing necessary to ensure viability of the specialist provision. Any scheme must demonstrate that the minimum market provision has been proposed as part of the application. The extent of County Council involvement in the scheme design should also be made clear. The proposals must conform to the other provisions of the Local Plan with particular attention being paid to the need to prevent adverse impact on the nearby Listed Buildings and their settings and the;<sup>(AM30)</sup> location of access to protect an important veteran tree on the site frontage. The scheme will be subject to a full open book viability appraisal at the cost of the developer.

### Policy LPP 25

#### **Specialist Housing - Mount Hill, Halstead**

Land north of Mount Hill A131 is allocated for 16 units of specialist housing for people with physical impairments and learning disabilities together with the minimum number of ancillary open market housing necessary to ensure their viability. In particular, any application will be expected to address the following;

- If market housing is to be provided, it must be accompanied by, and its numbers fully justified by an open book viability assessment
- Impact on the nearby listed buildings and their settings<sup>(MM33)</sup>
- Details of the specialist housing provision and Essex County Council involvement
- Satisfactory vehicular and pedestrian access which retains frontage trees and vegetation as far as possible

### Factory Lane West/Kings Road, Halstead

**6.80** These areas have been historic locations for employment uses, but have become less attractive for those uses over recent years and some have become vacant. The site however sits mostly within an area at risk of flooding and as such it is proposed that the area be redeveloped as a Comprehensive Redevelopment Area.

## Policy LPP 26

### Comprehensive Redevelopment Area - Factory Lane West/Kings Road, Halstead

Land at the Harrison Works, Kings Road is allocated as a mixed use re-development. Proposals for redevelopment for the following uses will be supported;

- Employment <del>B1</del> uses E and B8
- Small scale retail proposals which do not materially impact on Halstead Town Centre
- Residential uses which are not located on the ground floor
- Parking
- Retention of the boiler house<sup>(MM34)</sup>

Any application for development would have to be accompanied by a flood risk assessment which demonstrates that the proposals would not significantly increase flood risk in Halstead for the lifetime of the development, that occupiers and users of the site are at minimal risk of flooding events, and that in the event of flooding the sites can be evacuated safely.

### Former Dutch Nursery, West Street, Coggeshall

**6.81** The redevelopment of the former Dutch Nursery site in Coggeshall will be supported for a mixed use regeneration scheme. The site will be expected to provide a range of uses including residential, but also commercial uses in order to off-set the loss of employment and retail uses which previously existed on the site.

#### Comprehensive Redevelopment Area - Former Dutch Nursery, West Street, Coggeshall

The Dutch Nursery site has been identified as a comprehensive development area. Redevelopment proposals will be supported which could provide a mixture of uses including;

- Residential
- Employment
- Retail

Community uses will also be encouraged including, but not limited to, public access to the river, and informal recreation space.

Part of the site is within the Flood Zone and built development would not be supported in this area.<sup>(MM35)</sup>

#### Kings Chase, Witham

**6.82** Kings Chase is a key walking and cycling link between the town centre and Maldon Road Park in Witham however the buildings adjacent to the lane were vacated by a department store and require regeneration. Redevelopment should take up opportunities for public realm improvements to upgrade Kings Chase to a shared surface, improve legibility and create a more active frontage along Kings Chase.

**6.83** Kings Chase is located in a Critical Drainage Area (CDA) as defined in the Braintree and Witham Surface Water Management Plan (SWMP). Any developments should address the drainage infrastructure deficit in its immediate area.

### Policy LPP 28

### **Comprehensive Redevelopment Area - Kings Chase, Witham**

Buildings adjacent to Kings Chase, Newland Street in Witham are allocated as mixed-use redevelopment where a combination of retail and residential uses will be supported.

Proposals will have to meet the following requirements;

- Retention of A class<sup>(MM36)</sup> retail uses along the secondary retail frontage
- Provision of C3 residential use
- Adequate parking for a town centre location
- Protect and enhance the character of the Conservation Area
- Satifactory service access can be achieved
- Public realm improvements to Kings Chase
- Provision of a walking and cycling link between the town centre and Maldon Road park

#### **Newlands Precinct**

**6.84** Newlands Precinct shopping centre in Witham town centre is one of the main shopping areas in Witham and includes a wide range of shops selling food, gifts, clothes and other goods. The centre dates from the 1960s and would benefit from refurbishment or redevelopment of both the buildings and the public realm areas. The car park and other land to the rear of the site is included within the policy area to allow for a comprehensive redevelopment of the whole area. Redevelopment will need to respect and enhance the Conservation Area in which the site sits.

### Policy LPP 29

#### **Comprehensive Redevelopment Area - Newlands Precinct, Witham**

Land at Newlands Precinct, Newlands Drive car park, Lockram Lane and Coachhouse Way is allocated as a Comprehensive Development Area for mixed-use development, where a combination of retail, employment, leisure, community facilities, car parking and residential uses will be allowed.

Newlands Precint is located in a Critical Drainage Area (CDA) as defined in the Braintree and Witham Surface Water Management Plan. Any developments or extensions should address the drainage impacts infrastructure deficit in its immediate area.

A development brief will be produced to guide the redevelopment, the brief and any proposals in advance of the brief An illustrative masterplan, design code and parameter plan should be produced which<sup>(MM37)</sup> should address all the following issues:

- Provision of convenience and comparison retail uses
- Refurbishment of Newlands Shopping Centre
- Provision of residential uses
- Enhancement to the frontage to Newland Street, the conservation area and the setting of listed buildings
- Satisfactory service access
- Appropriate provision for any displaced parking
- Retention of pedestrian access through Lockram Lane,
- Public realm improvements

#### **Rickstones Neighbourhood Centre**

**6.85** Rickstones Neighbourhood Centre is an important neighbourhood area for north Witham, providing local shops and facilities. A development brief for this site was prepared in 2009 and was subsequently adopted as a Supplementary Planning Document in 2010. The site includes local shops, a take-away, a public house, a pavilion, car park and garages. The redevelopment of the site could enable improvements of the public realm, through the introduction of new and improved community uses.

### Policy LPP 30

#### **Comprehensive Redevelopment Area - Rickstones Neighbourhood Centre, Witham**

Land at Rickstones Neighbourhood Centre, Dorothy Sayers Drive, Witham is allocated as a Comprehensive Redevelopment Area for a mixed-use development where which could include a combination of retail, community uses, public house, pavilion, and residential development; and Cear parking will be supported.<sup>(MM38)</sup>

Development of the Comprehensive Redevelopment Area should be in accordance with the principles of the adopted Supplementary Planning Document.

#### Land between A12 and the Great Eastern Main Line (GEML), Hatfield Peverel

**6.86** An opportunity exists to bring forward this quarter of Hatfield Peverel as a distinctive Comprehensive Redevelopment Area centred on a disused industrial site. This area north of the A12 and south of the railway line benefits from, good access to services and facilities and high connectivity, particularly by rail.

**6.87** The brownfield site of Arla dairy currently dominates the landscape with large buildings of industrial character.<sup>(AM31)</sup> Both the Great Eastern Main Line and the A12 have noise constraints which could best be overcome by innovative high quality design.

**6.88** Within this comprehensive redevelopment, Bury Farm can be intensified to include additional dwellings provided the sensitive rural-urban edge is respected in accordance with policies in the Local Plan as a whole. The row of dwellings to the west of Station Road each have 150m long gardens to the rear which presents an opportunity for development which would make best use of land within a sustainable location subject to all of this land coming forward. It is proposed to include this within the Comprehensive Redevelopment Area.<sup>(AM32)</sup>

**6.89** Given the pressure on car parking experienced at Hatfield Peverel, the comprehensive redevelopment presents an opportunity to expand or intensify the station car park, and improve public transport. This will be included within the site area.<sup>(AM33)</sup>

### Comprehensive Redvelopment Area - Land between A12 and GEML, Hatfield Peverel

The following dDevelopment is supported within the comprehensive redevelopment area at land between A12 and GEML.

- Mixed use development of up to 200 dwellings on former Arla Dairy site (3.8ha)
- Up to 45 dwellings on Sorrells Field (2ha)
- Up tp 20 dwellings on Bury Farm (2.8ha)
- Up to 20 dwellings to the rear of Station Road, subject to a masterplan to be agreed with the LPA. Piecemeal development of gardens will be resisted
- Access and capacity improvements to Station Road car park

Development of residential dwellings on these sites will be expected to provide;

- A suitable road link between Bury Lane and main vehicular access from the site to be taken from
- Station Road to be agreed with the Highways Authority<sup>(MM39)</sup>
- Contributions towards highways enhancements on Bury Lane including safer access from the A12 slip road, to be agreed with the relevant Highways Authorities
- Contributions towards enhanced pedestrian and cycle access on Station Road and Bury Lane linking up to The Street
- Provision of structural landscaping sufficient to mitigate adverse noise and air pollution from the A12, and to provide visual separation from the strategic highway
- Affordable housing as per the Councils policy
- Financial contributions to early years and childcare provision as required by the Local Education Authority through S106 Planning Obligations
- Contributions towards Primary and Secondary Education facilities
- Contributions to other community facilities including health provision as required by the NHS

### Gimsons, Witham

**6.90** Land behind Newlands Street in Witham has been identified for a residential development requiring special policy to encourage development due to its opportunities and constraints.

**6.91** Gimsons is located in a Critical Drainage Area (CDA) as defined in the Braintree and Witham Srategic Water Management Plan. Any developments should address the drainage infrastructure deficit in its immediate area.

**6.92** The site does not include Gimsons house however the character of the area must be reflected in any proposals. A higher density may be acceptable adjacent to Helen Court.<sup>(AM34)</sup>

### **Residential Allocation - Gimsons, Witham**

Development at land identified at Gimsons will be supported subject to all of the following requirements;

- 40 Up to 78 new homes
- Provision of vehicular access from River View
- Provision of safe, direct pedestrian and cycle access from Kings Chase through to River Walk
- Contributions towards public realm improvements at Kings Chase
- Provision of formal and informal public open space
- Retention of the visual integrity of the character and setting of Gimsons, and its access
- Adequate protection and enhancement of protected trees, local wildlife sites and ecological integrity if the river view corridor
- Enhancement of the parkland setting of Gimsons<sup>(MM40)</sup>

# **Affordable Housing**

**6.93** Affordable housing need is defined with the National Planning Practice Guidance as the 'number of households and projected households who lack their own housing or live in unsuitable housing and who cannot afford to meet their housing needs in the market'.

6.94 The PPG goes on to set out the types of households to be considered in housing need:

'homeless households or insecure tenure (e.g. Housing that is too expensive compared to disposable income) households where there is a mismatch between the housing needed and the actual dwelling (e.g. Overcrowded households) households containing people with social or physical impairment or other specific needs living in unsuitable dwellings (e.g. Accessed via steps) which cannot be made suitable in-situ households that lack basic facilities (e.g. A bathroom or kitchen) and those subject to major disrepair or that are unfit for habitation, households containing people with particular social needs (e.g. Escaping harassment) which cannot be resolved except through a move.'

**6.95** The Council alongside its partner authorities within the housing market area (Chelmsford, Colchester and Tendring) commissioned a Strategic Housing Market Assessment Update which was completed in 2015. This built on other pieces of work carried out on Objectively Assessed Housing Need and is focused on examining affordable housing need in the District. This report, which is available as part of the evidence base for the Local Plan, sets out that 218 affordable homes are needed in the District per year to meet our needs. This is approximately 30% of the total of objectively assessed need now that OAN is 716 new homes per year.

**6.96** The Council separately commissioned a viability study to look at the viability of affordable housing on a range of sites in the District. This report is also available as part of the evidence base and concluded that 30 - 40% affordable housing would be viable in most cases on sites of more than 10.

**6.97** The figures for affordable housing are targets, which given the evidence that we have gathered, will be achievable on almost all new developments. In exceptional circumstances, applicants may seek to provide information to the Local Planning Authority, that it is economically unviable to achieve the affordable housing target. In this instance a full viability appraisal of the whole scheme must be submitted to the Local Planning Authority which will be independently verified at the applicant's expense. If it is agreed that a policy compliant housing target cannot be met, then affordable housing will be required to be provided at the maximum viable level.

**6.98** Legislation is currently being passed to include the requirement for Local Authorities to require starter homes as part of new developments. Starter homes are new homes available to buy at a discount for first-time buyers who meet various criteria set out by the government. The Council will produce an updated supplementary planning document to provide further guidance on affordable housing. Details can be found in the Council's Local Development Scheme.<sup>(AM35)</sup>

**6.99** The implications for this policy on traditional affordable housing supply will be considered and the policy below reviewed when the final requirements for starter homes is clear.<sup>(AM36)</sup>

#### **Affordable Housing**

Affordable housing will be directly provided by the developer within housing schemes at the targets set out below.

A target requirement of 30% of the total number of residential units dwellings on sites located in the main towns of Braintree (including Great Notley, Bocking and High Garrett), Witham, Halstead, Sible Hedingham and development sites directly adjacent to these areas.

A target requirement of 40% of the total dwellings number of residential units sites in all other areas.

A threshold of 15 dwellings or 0.50ha will apply in the main towns of Braintree (including Great Notley, Bocking and High Garrett), Witham and Halstead.

A threshold of <del>110</del> dwellings or more or where a site area is 0.5 hectares or more with a maximum combined gross internal floor space of 1,000sqm will apply in all other areas of the District.

10% of all homes on individual sites should be affordable home ownership products, including starter homes and shared ownership. The mix of ownership options will be subject to identified local needs.

Where it is impractical to achieve on-site or off-site provision, a financial contribution in lieu of broadly equivalent value, may be accepted.

A mix of units to reflect the current local need will be required to be delivered on the site.

If the affordable housing targets set out in the policy cannot be met then the applicant must provide a viability appraisal which will be independently verified and the affordable housing contribution will be set at the maximum viable level.

Standalone new settlements by virtue of their size will be subject to separate viability appraisals, including on affordable housing.<sup>(MM41)</sup>

# **Affordable Housing In Rural Areas**

**6.100** In rural areas, whilst there is a lower site threshold for affordable housing, the limited number of housing developments that come forward may mean that some villages still need additional affordable housing to meet identified local needs. In these cases, as set out by the 2012<sup>(AM1)</sup> NPPF paragraph 54, small rural exception sites for affordable housing can be provided outside the development boundary to meet the needs of that village or a collection of villages. Some open-market

housing can be provided on these sites to ensure viable delivery of affordable homes. The host village would have to have a population of less than 3000, in order to maintain affordable housing in perpetuity, otherwise the right to buy would apply.

**6.101** Affordable housing exception sites should be developed only where there is a clear local need for affordable housing which cannot be met through allocated development sites in the area. All rural affordable housing schemes are subject to a full open-book viability appraisal so the minimum possible open market housing is built on site to support the affordable housing. The 2012<sup>(AM1)</sup> NPPF sets out that these sites would need to deliver significant affordable housing and therefore the maximum open market housing on a site would be 30%.

**6.102** The policy below sets out the criteria under which proposals would be judged and is an exception to the normal policies of restraint in the countryside.

## Policy LPP 34

#### Affordable Housing in Rural Areas

In rural areas, schemes to provide affordable housing will be permitted, providing that all the following criteria are met;

- a. The development is adjacent to a development boundary with reasonable access to services and facilities
- b. The settlement within which the development is to take place should have a population of less than 3,000 in order to provide for affordable homes in perpetuity The site is located within an area designated as a rural area by the Secretary of State under the Housing Act 1996 (or any successor legislation)<sup>(MM42)</sup>
- c. A proven local need for affordable housing must exist to the satisfaction of the local planning authority, which cannot be met within the development boundary
- d. Market housing should be provided at the minimum level to support viability and at no more than 30%
- e. The development should be for less than 15 dwellings

# **Specialist Housing and Care Homes**

**6.103** National government guidance states that local authorities should plan for a mix of housing based on current and future demographic trends and needs of the different groups in society. Some people, such as the elderly or disabled, may need specialist housing provision, which is specially designed for their needs. Specialist provision can include extra care (including Independent Living), sheltered and registered care homes for the elderly and disabled, as well as other facilities for the

homeless or those escaping violence. These uses generally fall within the C2 residential institutions or in some cases C3 dwelling homes use class and this is determined usually by the amount of care available on site and whether the units are self contained.

**6.104** Essex County Council produces guidance regarding monitor the Independent Living requirements of the District. It is currently estimated that there are 591 eligible social care clients amongst the 54,187 persons aged 55 or over. By 2020 it is estimated that 128 social/affordable rented units and 185 shared ownership units (41/59 split between social rented/shared ownership) will need to be provided. Developers will be required to have regard for the most up to date Independent Living information from Essex County Council.<sup>(AM37)</sup>

**6.105** Many of the considerations for specialist housing will be similar to those of general housing, such as attractive and practical design and materials, bulk, impact on neighbourhood amenity etc, but each use will have specific needs. For example, elderly or disabled accommodation should provide storage and charging points for wheelchairs and other walking aids; whilst those accommodating children should have appropriate indoor and outdoor play space. In all cases, residents are less likely to have access to a private vehicle and so the nearby provision of shops and services is essential, in addition to good public transport links for trips further afield.

**6.106** Specialist housing has the potential to be an intensive use of a site and care should be taken to ensure the privacy and amenities of neighbouring properties. The cumulative impact of a number of such developments in an area will also be taken into account.

#### **Specialist Housing**

Specialist housing is defined as accommodation, which has been specifically designed and built to meet the needs of the elderly, disabled, young or vulnerable adults, and may include some elements of care and support for everyone who lives there.

Proposals for specialist housing provision are allocated on the Proposals Map and will be permitted within development boundaries providing that all the following criteria are met:

- a. Everyday services that users would expect to access, such as shops should be available on site or should be located close by and be able to be accessed by a range of transport modes
- b. Health services should be available on site or in close proximity and have capacity to accommodate the additional services required from residents, or proposals should provide appropriate mitigation
- c. Parking should be provided in line with the Council's adopted standards
- d. There is an appropriate level of private amenity space to meet the needs of residents

Minor extensions to, or the expansion of existing specialist housing in the countryside, may be acceptable if, in addition to the criteria a; b; c and d above,<sup>(MM43)</sup> all the following criteria are met;

- i. The scale, siting and design of proposals is sympathetic to the landscape character and host property
- ii. The Council will have regard to the cumulative impact of extensions on the original character of the property and its surroundings
- iii. A travel plan should be provided, which sets out how additional staff, visitors and residents will access the site and ways to minimise the number of journeys by private vehicle

New specialist housing on unallocated sites in the countryside will not be supported.

On sites allocated for specialist housing, general needs housing will not be permitted.

# **Gypsy and Traveller and Travelling Showpersons Accommodation**

**6.107** Government guidance sets out the approach Local Authorities should take when making provision for Gypsy and Travellers. It requires Local Authorities to make their own assessment of need, develop fair and effective strategies to meet need through the identification of land for sites, to plan for sites over a reasonable timescale, to increase the number of traveller sites in appropriate locations in order to address under provision and maintain an appropriate level of supply.

**6.108** In August 2015, a new definition of Gypsy and Traveller was introduced into the Planning Policy for Traveller sites (2015). This meant that the Council's existing Gypsy Traveller Accommodation Assessment (2014 GTAA) evidence base needed to be updated to reflect the new definition. This new study looked at the new definition and only those households that fall within the planning definition now need to be formally assessed as part of the GTAA process.

Gypsies and Travellers	GTAA	SHMA	Total
Meet Planning Definition	2	θ	2
May meet Planning Definition	4	4	8
Not meeting Planning Definition	θ	<del>20</del>	<del>20</del>
Total	6	<del>24</del>	<del>30</del>
Travelling Showpeople	GTAA	SHMA	Total
Meet Planning Definition	5	θ	5
May meet Planning Definition	1	θ	1
Not meeting Planning Definition	θ	θ	θ
Total	6	θ	6 <sup>(MM44)</sup>

6.109 The new requirements are set out in the table below;

**6.110** Whilst the requirement has dropped considerably, it is still necessary to provide for the housing requirements of Gypsy and Travellers who no longer meet the planning definition.

**6.111** Of the identified need for travelling Gypsy and Traveller pitches, none are needed in the first five years of the Plan. One pitch will be required between 2021-2026 with a further pitch in 2026-2031. For show persons plots, one will be required between 2016 and 2021, and eleven are needed between 2021 and 2033.

**6.112** For those not meeting the new planning definition, nine pitches are required between 2016 and 2021, and eleven are needed between 2021 and 2033.

#### Gypsy and Traveller and Travelling Showpersons' Accommodation

The Council will allocate seek up to 30 26 pitches for Gypsy and Traveller accommodation, at Strategic Growth Locations and the garden communities, or through the planning application process.

(text and table moved from text to policy)

The new requirements are set out in the table below, including the source of the requirement. The highest figure from each source is taken.;

Gypsies and Travellers	GTAA	SHMA	Total
Meet Planning Definition	2	0	2
May meet Planning Definition	4	4	<del>8</del> 4 <sup>ª</sup>
Not meeting Planning Definition	0	20	20
Total	6	24	<del>30</del> 26
Travelling Showpeople	GTAA	SHMA	Total
Meet Planning Definition	5	0	5
May meet Planning Definition	1	0	1
Not meeting Planning Definition	0	0	0
Total	6	0	6

<sup>a</sup>The GTAA and SHMA studies double counted pitch needs which fall under this definition

Additional proposals may be considered through the planning application process if additional need is identified in future.

6 travelling showpersons plots will be sought at the Strategic Growth Locations and garden communities, through the planning application process, or through the expansion or intensification of existing sites.

However if insufficient sites have been proposed or sites are no longer likely to come forward then any additional sites Planning applications for Gypsy and Traveller or Travelling showpersons sites must meet all the following criteria;

a. Are well-related to existing communities in terms of size, location, local population size, and density

- b. Are within a reasonable distance of services and amenities such as shops, schools and medical facilities
- c. Are located, designed and landscaped to minimise their impact on the environment and to protect local amenity
- d. Have a safe vehicular, pedestrian, and cycle access to and from the public highway
- e. Are not located within areas at risk of flooding
- f. Are capable of being provided with appropriate drainage, water supply and other necessary utility services. For sewerage, a connection to the main sewer system will be preferable except when it is impractical to achieve
- g. Are of an appropriate size to provide the planned number of caravans, parking, turning and servicing vehicles, amenity blocks, play areas, access roads and structural landscaping, and should be safe and secure

In addition, plots for travelling showpersons must be large enough for the safe storage and maintenance of rides and equipment, and to protect local amenity.<sup>(MM45)</sup>.

# **Housing Mix and Density**

**6.113** The Council seeks to create sustainable, inclusive and mixed communities in line with government guidance set out in the 2012<sup>(AM1)</sup> NPPF. New housing developments can help secure a good social mix by avoiding the creation of large areas of similar housing. A mix of housing, based on current and future demographic trends and on the needs of different groups in society, should be provided.

**6.114** Evidence carried out for the Council by independent consultants indicates that the need for open market housing in the District is 4% one bedroom, 31% two bedroom, 45% three bedroom and 20% four bedroom. All new developments are expected to meet this broad range of sizes for open-market housing, unless it can be proven to the satisfaction of the Local Planning Authority that the site may be more suited to an alternative mix of housing types.

**6.115** The density of a new development will depend on a number of factors, including the location of the site, access points, local road network and characteristics of the surrounding area. The layout will need to provide garden sizes and car parking in line with the Council's standards and any required landscaping, open space and requirements for water and drainage.

**6.116** As a general guide the Council would expect densities in the District to be at least 30 dwellings per hectare to ensure the most efficient use of land. In neighbourhood centres, town centres or sites well served by public transport and walking and cycling facilities, higher densities could be appropriate. This could include local centres and public transport hubs on the allocated strategic sites referred to in Policy LPP17.

**6.117** Although the detailed internal layout of buildings is not generally a planning matter all units must have a satisfactorily aspect and access to appropriate natural daylight. In 2015 the government introduced technical housing standards which are a nationally described internal space standard. All new development should be in accordance with these standards.

**6.118** Part M of the building regulations was also updated in 2015 and dwelling types were separated into a number of types defined as category 1 visitable, category 2 accessible and adoptable and category 3 wheelchair user dwellings.<sup>(AM38)</sup> Homes which are more adaptable and accessible will ensure that people can live safely in their homes for longer and may prevent accidents in the home which could led to injuries such as hip fractures, which are over the national average in the District. This policy therefore specifies that 10% of all new market homes on larger sites in the District should be built to category 2 or category 3 standards.

**6.119** Local authorities are required to hold a self build or custom build register and must find land for those seeking a custom build home in the area. The Council will be supportive of these types of development on sites within development boundaries or meeting other policies in this Plan. In addition the policy proposes to allocate specific targets for self build and custom build plots as part of the mix on larger developments in the area, to ensure that that need is met.

#### Housing Mix, Type and Density and Accessibility

Development should seek to shall create sustainable, inclusive and mixed communities through providing a mix of house types and size at an appropriate density for the area, which reflects local need.

The density and massing of residential development will be related to all the following criteria;

- a. The character of the site and its immediate surroundings, as well as the wider locality
- b. The adequacy of the access and the local road system to accommodate the traffic likely to be generated
- c. The existing vegetation, including trees on the site and the necessity for further landscaping
- d. On-site amenity space to be provided in accordance with the adopted guidance
- e. An appropriate standard of residential accommodation is provided for the occupants

Housing mix should be in line with the identified local need as set out in the 2015 SHMA update (or its successor), unless material considerations indicate otherwise.

All new development should be in accordance with the national technical housing standards.

10% of new market homes on sites of 10 or more dwellings must meet category 2 or 3 of part M of Building Regulations 2015 as appropriate. A minimum of 10% of new market homes on sites of 10 or more dwellings must meet Category M4(2) or Category M4(3)(2)(a)/(b) – Wheelchair Accessible' dwellings of Building Regulations 2015, or as superseded, as appropriate.

10% of new affordable homes on all sites must meet category 2 or 3 of part M of Building Regulations 2015 as appropriate. All new affordable homes on ground floor level must meet Category M4(2) or M4(3). For developments within or adjacent to the Main Towns and Key Service Villages, 5% of all new affordable homes will be required to meet Category M4(3)(2)(a)/(b) – Wheelchair Accessible' dwellings - of Building Regulations 2015, or as superseded, as appropriate.

Within the main towns 5% of all affordable units will be required to meet category 3 of part M of Building Regulations 2015 as appropriate.

On sites of 500 dwellings or more, serviced plots equating to 2% of overall homes will be required to be made<sup>(MM46)</sup> available for self or custom builders

# **Extensions, Alterations and Outbuildings**

**6.120** Within development boundaries, the extension or alteration of existing dwellings is normally considered acceptable in principle, subject to the other policies in this document, in particular those relating to design and protection of residential amenity and which maintain the Council's adopted standards of parking, access and private amenity space. Listed buildings or buildings within a conservation area would be subject to further controls.

**6.121** Inappropriate extensions or alterations of existing dwellings in the countryside can have a detrimental effect on the openness and rural character of the countryside. One of the key objectives of the policy is therefore to restrict the extension or replacement of dwellings, outside development boundaries, to that which is appropriate to the countryside setting.

**6.122** In all cases proposals should respect the character of the locality and of the nearby dwellings. Proposals which result in a dwelling which is considerably larger than the original dwelling or adjoining dwellings or which result in a cramped or over-developed plot, compared with the characteristics of surrounding development, will not be considered acceptable. In this context original refers to the dwelling as at 1<sup>st</sup> July 1948 or, if built after this date, as originally built.

6.123 Permitted development rights may be removed from dwellings extended under this policy.

#### **Residential Alterations, Extensions and Outbuildings**

Residential alterations, extensions and outbuildings will be permitted, provided they meet all the following criteria;

- a. There should be no over-development of the plot when taking into account the footprint of the existing dwelling and the relationship to plot boundaries. The Council will have regard to the cumulative impact of extensions and outbuildings on the original character of the property and its surroundings
- b. The property design, siting, bulk, form and materials of the alteration, extension or outbuilding should be compatible with the original dwelling and character of the area
- c. Extensions and outbuildings will be required to be subordinate to the original dwelling in terms of bulk, height and position
- d. There should be no unacceptable adverse impact on the amenities of adjoining residential properties, including on privacy, overshadowing of light or an overbearing impact
- e. There should be no adverse material unacceptable impact on the identity of the street scene and/or the appearance of the countryside
- f. There should be no unacceptable adverse impact on any heritage asset or their setting
- g. In the countryside, new outbuildings should be well related to the existing development on the site and within the curtilage of the dwelling
- h. Annexes shall not be self-contained and shall share a physical and functional relationship with the host dwelling<sup>(MM47)</sup>

# **Replacement Dwellings in the Countryside**

**6.124** The replacement of existing dwellings in the countryside with new dwellings will be considered in certain circumstances, but should not result in the replacement of smaller buildings with much larger dwellings or the consolidation of the footprint or volume of outbuildings not containing residential living space into the new dwelling.

**6.125** The size of the replacement dwelling should be commensurate with the original building and in most cases in the same position on the plot, in order to minimise the impacts of the replacement dwelling on the local landscape character and the rural character of the area. Whilst no specific

volume increase is specified here, the amount acceptable will need to be compatible with the size and shape of the original dwelling and the plot upon which it stands. In general terms it is considered that the volume of the original dwelling, plus that increase allowed by permitted development rights, is an appropriate guide to the likely permissible size of any replacement dwelling. The impact of the replacement dwelling will be considered alongside any outbuildings such as cart lodges which are being proposed. The Council, where appropriate, will seek to restrict outbuildings associated with new dwellings in the countryside to protect the character and appearance of the countryside.<sup>(MM48)</sup>

**6.126** The original plot must be able to accommodate the replacement dwelling plus private amenity space and car parking and turning arrangements in line with the Council's adopted standards. No increases in the size of the plot into the open countryside will be permitted.

6.127 In some cases permitted development rights for any additional outbuildings will be restricted when a replacement dwelling is allowed under this policy.<sup>(MM48)</sup>

**6.128** The Council will expect a very high standard of design of replacement dwellings to meet the criteria set out in other policies in this document.

**6.129** In order to offset the often unsustainable location of replacement dwellings within the countryside, all proposals which are considered under this policy should conform to high standards of sustainability, both in terms of the build and the ongoing running costs.

#### **Replacement Dwellings in the Countryside**

Proposals to replace an existing habitable, permanent dwelling of conventional construction in the countryside, with a single new dwelling, will be acceptable if all the following criteria are met;

- a. The existing dwelling is not a building of architectural or historical value, which makes a positive contribution to the locality
- b. The replacement dwelling and any outbuildings would not have a more harmful impact, or be more intrusive in the landscape, or countryside setting, or the setting of <del>any</del> heritage assets and their settings<sup>(MM49)</sup>, than the original dwelling, by virtue of its siting, scale, height, character and design
- c. Any new replacement dwelling should be positioned on or close to the footprint of the existing dwelling, unless design, landscape, highway safety, residential amenity or other environmental grounds indicate that a more appropriate location on the plot can be justified
- d. The size of the replacement dwelling should not be significantly larger than the original dwelling, irrespective of any outbuildings demolished on the site and should be appropriate to the countryside setting

Exceptions may be made to criteria b and d above where a truly outstanding or innovative design is proposed which reflects the highest standards of architecture and energy efficiency. Applications considered under this policy would be expected to provide a detailed analysis of the visual impacts of the new dwelling on the landscape or countryside setting. The application would be required to be assessed by an independent design review panel at the cost of the applicant.

Increases in plot size to form additional garden, parking or amenity land will not be permitted.

# **Rural Workers Dwellings**

**6.130** Paragraph 55 of the 2012<sup>(AM1)</sup> NPPF makes clear that Local Planning Authorities should avoid isolated new homes in the countryside, unless there are special circumstances. One of these circumstances is, 'the essential need for a rural worker to live permanently at or near their place of work in the countryside'. Rural workers are normally those involved in the agricultural or forestry industries but in exceptional circumstances may be associated with other rural-based enterprises. It will often be as convenient and more sustainable for such workers to live in nearby towns or villages, or suitable existing dwellings, so avoiding new and potentially intrusive development in the countryside.

**6.131** However, there will be some cases where the nature and demand of work in agriculture, forestry or other rural industries makes it essential for one or more people engaged in the enterprise to live at, or very close to, the site of their work.

**6.132** The Council will assess all applications for planning permission for new rural workers dwellings in the countryside in detail, to ensure that these are genuine proposals, which are reasonably likely to materialise and are capable of being sustained for a reasonable period of time. To this end all applications will need to pass both a functional and financial test.

**6.133** A functional test is necessary to establish whether it is essential for the proper functioning of the enterprise that one or more worker to be readily available at most times. Such a requirement might arise for example in the case where animals or agricultural processes require essential care at short notice.

**6.134** The protection of livestock from theft or injury by intruders may contribute, on animal welfare grounds, to the need for an agricultural dwelling, although it will not by itself justify one. Requirements arising from food processing or retirement homes for farmers cannot be used to justify an agricultural dwelling.

**6.135** A financial test will also need to be passed to ensure that the rural enterprise is economically viable. The Council will take a realistic and robust approach to the level of profitability noting that some rural enterprises, particularly where there are wider benefits, can be sustained on relatively low financial returns. The financial test will also assess whether the proposed dwelling can be sustained in the long term by the agricultural activity. It should be noted that it is the agricultural enterprise, rather than the owner or occupier's personal circumstances or preferences that are relevant in determining the size of the dwelling that is appropriate.

**6.136** The applicant will need to ensure that all necessary information is included with any planning applications, in order for the Council to carry out to its satisfaction, the functional and financial tests at the cost of the applicant.

**6.137** If permission is given for a temporary dwelling, the period of the temporary permission will be clearly set out and extensions to the temporary period beyond three years will not normally be given. If permanent permission is granted, or the agricultural use of the site ceases, the temporary dwelling will be required to be removed.

**6.138** The Council will also consider removing certain permitted development rights for any dwelling permitted under this policy, to ensure that the dwelling remains at a size which can be justified by the functional need and can be supported by the income from the agricultural unit.

#### **Rural Workers Dwellings in the Countryside**

Applications for rural worker's dwellings in the countryside will only be permitted in the following circumstances;

a. There is a clearly-established functional need for a full-time worker to live on this the site in the countryside

b. The functional need could not be fulfilled by an existing dwelling either on the site or in the vicinity

c. There is no building on the site, or in the vicinity, which is capable of conversion to such a dwelling

d. The new dwelling should be well-related to any<sup>(MM50)</sup> existing buildings, whilst retaining the ability to meet the identified functional need

e. The dwelling should be of a size commensurate with the rural enterprise's need and should be able to be supported long-term by the rural enterprise

f. The unit and the rural activity concerned have been established for at least three years, have been profitable for at least one, are currently financially viable, and have a clear prospect of remaining so.

An application for a temporary rural workers' dwelling in the form of a caravan, wooden building, or other easily dismantled structure, which does not comply with criteria (f) above may be granted for a period of up to three years if;

- There is clear evidence of a firm intention to develop the enterprise concerned
- There is clear evidence that the proposed enterprise has been planned on a sound financial basis

Applications for the removal of occupancy conditions will only be considered if evidence is provided to show that the need for a dwelling on that unit has ceased and that the property has been marketed in a way that reflects its limited occupancy condition.

# Hamlets

**6.139** There are some small groups of dwellings in the countryside, which do not have a defined development boundary, but which clearly form a small hamlet, normally around a crossroads or road junction. Occasionally within these groups, there are gaps between existing residential buildings along a classified road frontage, which may be able to accommodate a single dwelling, without adversely affecting the character and appearance of the area. Properties which are situated

substantially away from the classified road frontages, set within large grounds with a sizeable gap to neighbouring properties, or which are part of very small groups of less than ten dwellings, are not considered to form part of a hamlet.

**6.140** The size of the gap which may be considered suitable for development under this policy is not set and will be comparable to the size and scale of the plots of adjoining and nearby properties. However, large gaps which could accommodate more than one dwelling, field parcels, artificially separated plots or land, including private gardens, which make a positive contribution to the character and appearance of the locality, will not be considered acceptable. If a suitable plot has been identified the siting, design and materials of the new dwelling should be in harmony with the countryside setting and the scale and character of the dwelling should reflect other properties in the hamlet and the character of the locality and there should be no adverse impact upon protected species.

**6.141** This policy should not be used for individual isolated new dwellings, or the consolidation of sporadic development, such as that which is commonly found on the main routes into many villages. The former Land Settlement Estate housing between Great Yeldham, Little Yeldham and Tilbury Juxta Clare is not suitable for infill, in order to protect its historical character. Properties which are permitted under this policy are expected to meet the criteria set out in the policy on Residential Alterations, Extensions and Outbuildings within Development Boundaries<sup>(AM39)</sup>.

#### Policy LPP 41

#### **Infill Development in Hamlets**

Where there is a defined nucleus of at least ten existing dwellings and where it would not be detrimental to the character of the surroundings, exceptions may be made for the filling of a gap, for a single dwelling, between existing dwellings in hamlets and small groups of dwellings.

This policy will not apply to proposals for isolated new dwellings or<sup>(MM51)</sup> the extension of ribbon development and will not apply to gaps which could accommodate more than one dwelling. Proposals for the consolidation or extension of sporadic or ribbon development will also be resisted.

# **Conversion of Buildings in the Countryside**

**6.142** Existing buildings in the countryside can provide opportunities for sustainable economic growth and enterprise in rural areas which is supported by the 2012<sup>(AM1)</sup> NPPF. If these buildings are no longer suitable for commercial uses, and therefore have become redundant or disused,<sup>(AM40)</sup> then the site must have been marketed for commercial uses for at least a year and the application must be accompanied by a marketing appraisal which may be independently verified at the expense of the applicant.

**6.143** Applications for residential development of a redundant building in the countryside are also required to show that a significant environmental improvement will be achieved through the residential redevelopment of the site. The deliberate mismanagement of a site or building, in order to achieve an environmental improvement, will not be considered as a benefit for the purposes of this policy.

The site should be served by a suitable existing access to ensure that the reuse of the site does not lead to unacceptable intensification which may harm the existing character of the countryside.<sup>(MM52)</sup>

**6.144** This policy will only come into effect in cases where permitted development rights do not apply.

6.145 Any application for residential development would need to concur with other policies in this Plan in relation to development impacts and suitable amenity, parking and access available.

#### **Residential Conversion of Buildings in the Countryside**

The conversion of rural buildings that are of permanent and substantial construction and capable of conversion without complete re-building to residential use will be permitted where they meet all the following criteria;

a. The location of the site is accessible and sustainable in the terms of the framework The site is no longer suitable and has been marketed for commercial use<sup>(MM53)</sup>

b. There is no unacceptable impact on protected species or heritage assets and their settings

c. The site is served by a suitable existing access

d. There is no unacceptable impact on residential amenity

e. There is no unacceptable impact on the character of the site or the surrounding countryside and its landscape value

Applications for such proposals must be supported by a frame survey, structural survey and, where listed, a heritage statement setting out the implications of the development on the special architectural or historic interest of the subject building/s and their setting. Where considered appropriate surveys will be required for protected species that may include but is not limited to, bats and barn owls.

# **Garden Extensions**

**6.146** Uncontrolled garden extensions, particularly in the countryside, can have a serious impact on the landscape. This can be due to the domestic garden paraphernalia which normally accompanies garden use such as garden furniture, sheds and children's play equipment extending out into undeveloped areas, as well as changes to the way in which the land is used and looked after with mown grass and flower beds. As such, the inclusion of agricultural land, including paddocks or other land, within the curtilege curtilage<sup>(AM41)</sup> of a dwelling, or the incorporation of 'open space' within residential areas into a garden is a material change of use requiring planning permission.

**6.147** In all cases garden extensions should relate well to the existing built form of the settlement. Therefore the character of the landscape and the area in general will be important considerations in the determination of applications. Proposals which abut an established boundary, such as an existing field hedgerow or fence, or which do not extend beyond the extent of neighbouring properties' gardens are more likely to be considered acceptable. Furthermore the Council will consider issues such as privacy, overlooking and the impact of the proposal on existing public rights of way, when examining proposals to extend gardens.

#### **Garden Extensions**

The extension of a garden within a defined settlement boundary or the countryside will only be permitted where all the following criteria are met;

a. The size of the garden extension is proportionate with the size of the dwelling

b. There is no material adverse impact on the character and appearance of the surrounding countryside or street scene or any heritage asset and their setting

c. It would have no adverse impact on the amenity of neighbouring properties

d. It does not enclose areas intended for amenity open space including, but not limited to those identified on the Proposals Map for visually important open space, allotments, structural landscaping, informal or formal recreation

e. There would be no loss of protected natural features, or areas of high wildlife value

f. It would not enclose a public right of way, or impact on highway safety or visibility

g. It would not interfere with any neighbouring use, including farming agriculture

In the countryside, garden extensions along road frontages will be resisted.

The Council will impose conditions removing permitted development rights over the new area of the garden. Appropriate boundary treatments for the area to be enclosed, including the planting of native species will be specified.<sup>(MM54)</sup>

# **Transport & Infrastructure**

## **Sustainable Transport**

**6.148** The Council will ensure that development set out in this document contributes to the creation of sustainable communities, where appropriate infrastructure is provided. Infrastructure can be very large schemes such as a piece of new road, or much smaller such as a piece of play equipment or signage. Infrastructure could also include community facilities and open space which are covered in detail in other parts of the Local Plan.

**6.149** The 2012<sup>(AM1)</sup> NPPF requires that the transport system should be balanced in favour of sustainable transport modes such as buses and cycling. However it is also recognised that different policies and solutions will be necessary in different areas.

**6.150** The availability of high speed and reliable broadband, particularly in rural parts of the District is a key factor in unlocking new development opportunities and ensuring that people can access services online and work from home.

**6.151** Other infrastructure requirements of new development include the availability of utilities such as telecommunications, electricity, gas, water and waste water treatment facilities, and the Council will need to work with the organisations responsible for delivering this essential infrastructure in the District.

**6.152** There are particular stretches of roads or junctions in the District that can become congested, especially at peak times when people are travelling to and from school or work and solutions are being sought to this congestion, including encouraging changes to travel behaviour, new roads or changes to junction arrangements or new roads as appropriate. Traffic growth can also occur when new homes or offices are built in neighbouring Districts, and Councils must work together to minimise these impacts on all communities.<sup>(AM42)</sup> Transport and congestion can have a negative impact on air quality and this will need to be carefully monitored and managed. Encouraging alternative approaches such as electric cars and facilitating the infrastructure required to support them, such as charging points, may assist in reducing harmful emissions which can impact on health.

**6.153** Essex County Council is responsible for roads and public transport in the District, whilst Highways England National Highways<sup>(MM2)</sup> is responsible for the major routes of the A120 and A12. Braintree District Council has a good relationship with these organisations and will need to continue to work in partnership with them and our neighbouring authorities to deliver the required projects. Major schemes for road improvement in Braintree District and the wider region have been set out in the strategic section. The Essex Local Transport Plan (2011) contains the Essex Transport Strategy (2011) and sets out the 15 year vision to improve travel in the county and underlines the importance of the transport network in achieving sustainable, long term economic growth and enriching the life of residents. The LTP is supported by a suite of more specific documents including the Bus Strategy, the Cycling Strategy, Development Management Policies, Vehicle Parking Standards and the Sustainable Modes of Travel Strategy, and implementation plans that are also periodically updated by ECC.<sup>(AM43)</sup>

**6.154** Public transport networks in the town are adequate during the day and weekdays but during the evening and in rural areas the availability of public transport can be limited. With an aging population in the District, we need to ensure that public transport is accessible and available to all, providing access to key facilities. Fragmented cycleway networks are also available in Witham and Braintree.

**6.155** The Essex Cycling Strategy recommended that Cycling Actions Plans are prepared for each district. These will consider the current level of cycle demand, how cycling levels can be increased; cycle safety issues, gaps in the existing cycle provision, particularly relating to key routes; how any gaps can be closed through enhancements, better connectivity to recreation, key employment areas, development zones and schools; and ways of marketing existing and proposed routes. The ECC Sustainable Modes of Travel Strategy provides further detail on requirements relating to the preparation of a number of types of Travel Plans for businesses, schools and developers.<sup>(AM44)</sup>

**6.156** The internal design of new developments should prioritise walking and cycling, as well as public transport, over private vehicle movements, to ensure that they encourage shorter internal journeys to take place by these modes. New developments will also be expected to connect safely and directly to the existing external footpath and cycle way routes in the local area, and contributions will be sought as appropriate to improve connections from new developments to the main commuter, community and retail centres or recreational links. Public rights of way which are impacted upon by new development may require protection or enhancement to accommodate new users.

**6.157** Cycle parking will also be expected to be provided at homes and also at destination points such as work places, train stations and the town centre. The amount of cycle parking required is set out in the Essex County Council vehicle parking standards, as adopted. This document also includes guidance on layout and positioning of the parking.

#### Sustainable Transport

Sustainable modes of transport should be facilitated through new developments to promote accessibility and integration into the wider community and existing networks.

Priority should be given to cycle and pedestrian movements and access to public transport.

Development proposals should provide appropriate provision for all the following transport modes;

- Pedestrians (including disabled persons and those with impaired mobility), through safe, accessible, direct and convenient design and layout of routes within the new development and wider pedestrian network. Safeguarding existing Public Rights of Way and promoting enhancements to the network, where appropriate, to offer multi-user routes for walking, cycling and other recreational opportunities such as horse riding
- Cyclists, through safe design and layout of routes integrated into the new development and contributing towards the development and enhancement of the cycle network and provision of secure cycle parking and where appropriate, changing and shower facilities
- Public transport, through measures that will improve and support public transport and provide new public transport routes
- Community transport, through measures that will promote car pools, car sharing and voluntary community buses, community services and cycle schemes
- Servicing, refuse and emergency vehicles where viable and practical
- Facilities for charging plug-in and other ultra-low emission vehicles will be provided at all new residential properties

Development will be required to be consistent with and contribute to the implementation of the 'Essex Transport Strategy' Local Transport Plan for Essex or its successors.

Developers may be required to produce Travel Plans, Transport Assessments and Statements as considered appropriate by the Local Planning Authority. The Essex County Council Transportation Development Management Policies provide further detail on requirements relating to accessibility and access including Transport Assessment and Statement thresholds for each land use category.

Highway works(S278) and/or Ffinancial contributions (S106) from development proposals will be sought, where appropriate and viable, towards achieving the above objectives including the construction of new or improvement of the existing PROW network off-site cycleway and footpaths<sup>(MM55)</sup>, and additional off-site public car parking, if required.

Development which would adversely affect the character of, or result in loss of existing or proposed rights of way, will not be permitted unless alternative provision or diversions can be arranged which are at least as attractive, safe and convenient for public use. This will apply to rights of way for pedestrian, cyclist or horse rider use.

Improvements to such rights will be sought in association with new development to enable new or improved links to the created within the settlement, between settlements and/or providing access to the countryside or green infrastructure sites.

# **Parking Provision**

**6.158** The geography of the District is predominantly rural and therefore people travel substantial distances to reach some of the main service centres, often by private vehicle. Car parking, therefore, will always be a key issue for the towns and villages in the District.

**6.159** As well as the main shopping areas and town centres, the main parking requirements are related to the train stations, particularly those on the mainline to London but to a lesser extent those stations on the branch line between Witham and Braintree. Due to the quick frequent service from mainline stations, commuters are attracted in from the wider area. It is important that residents have good access to rail stations as this can ensure there is the opportunity to travel longer distances by train.

**6.160** Parking on new developments, both commercial and residential, is covered in the Essex County Council Vehicle Parking Standards. This sets out the amount of car parking and visitor spaces that are required for new developments, the size of bays and suggestions of layouts. Developments are expected to meet the requirements of this document in all cases. Developments with new external car parking areas should make all efforts to ensure that they are permeable to minimise water run off rates.

**6.161** Parking courts in existing residential areas are protected for that use where they are considered to be critical to local parking provision. Parking courts are occasionally put forward for residential development, but where the courts are critical for local parking needs they will be protected for that use.

**6.162** The provision of additional off-street car parking provision, either through improvements to existing car parks or the provision of new car parks, will be supported in appropriate locations.

#### **Parking Provision**

Development will be required to provide vehicular and cycle parking in accordance with the Essex County Council's Vehicle Parking Standards.

Existing car parks serving the main town centres, retail, leisure facilities and train stations, are allocated on the Proposals Maps and set out below, and will be protected for this use.

- (a) Station Car Park, Braintree
- (b) Station Approach, Braintree
- (c) Freeport Braintree Village<sup>(MM1)</sup> South
- (d) Braintree Retail Park
- (e) Freeport Braintree Village<sup>(MM1)</sup> North & West
- (f) Station Car Park, Bures
- (g) Station Forecourt, Hatfield Peverel
- (h) Station Car Park, Hatfield Peverel
- (i) Station Car Park, Kelvedon
- (j) Rear of Village Hall, Little Yeldham
- (k) Albert Road, Witham
- (I) Station Car Park, Witham
- (m) Station Car Park Extension, Witham

Proposals for alternative uses of the above sites<sup>(MM56)</sup> will only be acceptable where it can be shown to the satisfaction of the Local Planning Authority that these car parking spaces are being re-provided in an equal or better position to serve that main use.

# **Protected Lanes**

#### Move text and Policy to the Districts Natural Environment - after LPP72

6.163 There are a number of lanes within the District, which have been identified as having a particular historic and landscape value for the character of the countryside. An assessment of Protected Lanes in the District has been produced and is available in the evidence base for the Local Plan.

6.164 Protected Lanes are often enclosed by a mix of deciduous hedges and raised verges that can be indications of great age. The Council will seek to protect and influence others to protect the features of a Protected Lane including their verges. Material increases in traffic using a protected lane due to development proposals will not be permitted.

## **Policy LPP 46**

POLICY MOVED MOVED TO AFTER LPP72 (Green Buffers)<sup>(will become LPP 71)</sup>

#### Protected Lanes

The District Council will conserve the traditional landscape and nature conservation character of roads designated on the Proposals Map as Protected Lanes, including their verges, banks, ditches and natural features such as hedgerows and other structural elements contributing to the historic features of the lanes.

Any proposals that would have a materially adverse impact on the physical appearance of these Protected Lanes or generate traffic of a type or amount inappropriate for the traditional landscape and nature conservation character of a protected lane, will not be permitted.<sup>(MM57)</sup>

# **Transport Related Road Areas**

**6.165** The 2012<sup>(AM1)</sup> NPPF refers to the provision of roadside facilities for motorists to support strategies for the growth of ports, airports, or other major generators of travel demand in their area.

**6.166** The area around Galleys Corner roundabout on the A120 to the south of Braintree has been developed for transport related uses to serve users of the A120. The site forms part of the gap between Braintree and Cressing and control of development is required to limit the type and extent of development, preventing coalescence of the two settlements. The coverage of buildings, excluding any car parking areas, are controlled for this reason.<sup>(AM45)</sup> The area east of Panners roundabout is also on the A120 between Braintree and Great Notley, where the Council also wishes to provide roadside facilities for motorists and to prevent coalescence between Braintree and Great Notley.

# Transport-Related Policy Areas (Will become LPP46)

The following areas, as identified on the Proposals Map, are designated as Transport Related Policy Areas:

- (a) Galleys Corner between Braintree and Cressing
- (b) East of Panners roundabout between Braintree and Great Notley

These are gateways into Braintree and therefore the quality of design is important. Measures to improve the sustainability of these areas will be sought including through better on-site energy efficiency and better connectivity to nearby settlements for cyclists and pedestrians. The improvement of these areas by substantial planting and landscaping will be a requirement of any permission that is granted. Buildings should not normally cover more than 20% of the site area.

Strict control will be exercised over development in these areas to, which will be restricted to the following Use Classes below: Ttransport-related development, comprising of either;

- C1 oOvernight accommodation,
- Appropriate sui generis, such as petrol filling station, car showrooms, car wash, car rental or garden centres and ancillary retail b uses, or
- D1 Nursery and cafe/restaurants which fall within the E use class.
- A3 cafe/restaurant.<sup>(MM58)</sup>

# **New Road Infrastructure**

**6.167** In order to facilitate the development, which is set out within this document, a number of road improvement schemes are being proposed across the District, which will help relieve congestion, aid highway safety or provide routes to new developments. These are in addition to the strategic highway improvements including on the A12 and A120 and other junction improvements.

**6.168** The A12 widening project is being delivered early in the plan period by Highways England National Highways<sup>(MM2)</sup>. It is expected to increase overall capacity and upgrade junctions to make the network safer and smooth traffic flow. The Council will work with Highways England National Highways<sup>(MM2)</sup> to ensure that safe, convenient and suitable access to local roads is provided to meet the needs of Hatfield Peverel, Witham, Kelvedon and Feering.

**6.169** The District Council will work with local land owners, Essex County Council and Highways England National Highways<sup>(MM2)</sup> where appropriate to ensure that these schemes are carried out. Contributions will be required from development which impacts on these roads or junctions as well as funding from other sources. **6.170** The Council's Infrastructure Delivery Plan (IDP) sets out delivery timescales for the new road infrastructure schemes required to support Local Plan allocations. The IDP is a 'live' document and will be updated throughout the lifetime of the Local Plan.

**6.171** The Halstead Bypass (A131) is a longer term proposal aimed at supporting the integrity of the A131 Primary Route, which runs from Chelmsford to Sudbury catering for longer distance traffic travelling from mid Essex and south Suffolk, and in combination with other Primary Routes, such as the A130 and A134 connects the A12 with the A14. As a result of combining the A131 route with other road improvements (such as the A120 at Braintree), only Halstead remains as a town that the A131 has to pass through.

**6.172** The New Anglia Local Transport Body has agreed funding to develop the business case for a Sudbury Western bypass, which will enable the progression of design work, together with traffic modelling and environmental assessment. The delivery of this scheme and other planned infrastructure improvements in the area is likely to have a significant impact on traffic flows in the area.<sup>(AM46)</sup>

**6.173** The road at present is a single carriageway with a major pinch-point at the two mini roundabout junctions of the A131 Head St / A1124 Hedingham Road / A1124 Colchester Road intersection within Halstead town centre. The junction currently operates at capacity and will be further exacerbated in the plan period, with minimal opportunities for mitigation. There will be a significant need to encourage modal shift measures such as improving public transport and cycling, which is being considered by the A131 Braintree to Sudbury Route Based Strategy and Braintree Cycling Action Plan.

**6.174** The Halstead bypass scheme was first developed and protected from development in the 1990s. Whilst the scheme has not come forward in the intervening time it remains a priority for the County Council and it is likely that growth on the corridor from north Chelmsford, Braintree and at Sudbury will result in a need to commence development work on the scheme during the plan period.

## New Road Infrastructure<sup>(Will become LPP47)</sup>

The following schemes are proposed in the District and will be safeguarded from development.

- A131 Halstead Bypass (The bypass route has not been subject to recent survey or design and is therefore shown as a diagrammatic corridor only, which will be subject to change)
- A131 Sudbury Western Bypass as it passes through the District
- Second road access into Witham Station Car Park from Station Road
- A new road link to Cut Throat Lane/Albert Road, Witham

The following schemes are proposed to support development allocated in the Local Plan.

- A new road connecting Springwood Drive with Panfield Lane.
- A new link road between Inworth Road and the A12 Kelvedon North/Feering junction Provision of a new connection between Inworth Road and London Road<sup>(MM59)</sup>

# **Broadband**

**6.175** This is a new section which recognises the key importance of broadband to modern life. The policy aims to strike a balance between what is reasonable and proportional for developers to provide, with the need for fast and reliable broadband within all new developments. The policy also recognises that in a small proportion of cases, it will be more complex and costly to provide fast broadband to new developments due to their very rural location. The policy therefore includes the potential to fit suitable ducting and provide a sum of money to contribute towards a solution.

**6.176** The availability of fast and reliable broadband is now seen as an essential component of everyday life and as such will be a requirement for all new commercial and residential development in Braintree District. This will allow residents and businesses to have the most up to date speeds and technological improvements and will improve commercial opportunities and facilitate working from home and improve residents' connections to essential online services and social networks.

**6.177** The Council is cooperating with broadband infrastructure providers and the County Council to ensure as wider coverage as possible with high speed, reliable broadband. National broadband operators offer superfast broadband connection for all new developments, either free of charge or as part of a co-funded partnership. Contribution requirements increase with increasing rurality or decreasing development size and developers are encouraged to take advantage of these commercial offers and consider co-funding where necessary.

**6.178** The Council aspires to have ultrafast broadband or better (300Mbps+) available at all new employment areas and all new residential developments through fibre to the premises (FTTP). FTTP is available free of charge by Openreach and some other providers to housing developments with 30 or more dwellings. Developments smaller than this may have to provide contributions towards FTTP connection. Copper connections to premises and additional ducting for future provision will be considered if developers can show that FTTP is not viable.

**6.179** However it is recognised that as a rural District, there will be some properties and areas where at present fast, reliable broadband is not available as it is uneconomic or unviable to serve small numbers of properties in isolated locations. These places generally have poor access to other facilities and as such would not be expected to provide significant levels of growth. Lack of fast, reliable broadband or lack of scale to deliver broadband may be considered as unsustainable in these locations.

**6.180** Where new development is proposed in rural areas, investment in superfast reliable broadband will be required, subject to viability. This means that developers should explore all the options, and evidence of this engagement should be submitted with a planning statement.

**6.181** When placing infrastructure to support broadband and mobile connectivity providers should have regard to the Cabinet Siting and Pole Siting Code of Practice.<sup>(AM47)</sup>

## Policy LPP 49

## Broadband<sup>(Will become LPP48)</sup>

The Council will work with the telecommunications and broadband industry to maximise access to broadband, wireless hotspots and improved mobile signals for all residents and businesses, assisting them in delivering their investment plans and securing funding to address any infrastructure deficiencies or barriers.

All new residential and commercial developments must be served by a fast and reliable broadband connection to the premises. Connection should include the installation of appropriate cabling within the homes or business units as well as a fully enabled connection of the developed areas to the full main telecommunications network to provide capability for<sup>(MM60)</sup> the fastest available broadband access.

In exceptional circumstances applicants may be able to demonstrate, through consultation with broadband infrastructure providers, that fast broadband would not be, practical or economically viable. In these cases an equivalent developer contribution towards off-site works, or contributions to other Next Generation Access complaint solutions, and suitable ducting to all premises that can be accessed by broadband providers in the future, will be sought which could enable greater access in the future.

**Creating Better Places** 

# **7 Creating Better Places**

#### **Built and Historic Environment**

**7.1** The built and historic environment is the physical evidence for human activity that connects people with place, linked with the associations we can see, feel and understand. The value of the historic built environment lies in defining and enhancing that connection of people to a place. The built environment can enhance regional and local distinctiveness and it forges connections between people and the places where they live and visit. Good planning policy takes into account and is sensitive to the built and historic environment when assessing new development applications.

#### Policy LPP 50

#### Built and Historic Environment<sup>(Will become LPP49)</sup>

The Council will promote and secure the highest possible a high standards of design and layout in all new development and the protection and enhancement of the historic environment in order to:

a. Respect and respond to the local context, especially in the District's historic areas, where development may affect the setting of listed buildings and other buildings of historic or architectural significance, conservation areas, registered parks and gardens, scheduled monuments and areas of high archaeological and landscape sensitivity including designated heritage assets<sup>(MMG1)</sup>

b. Promote and encourage the contribution that heritage assets can make towards driving regeneration, economic development, tourism and leisure provision in the District

c. Actively encourage local groups to formulate Local Lists of buildings and structures of historic or architectural significance

d. Create built environments which are safe and accessible to everyone and which will contribute towards the quality of life in all towns and villages

e. Create good quality built environments in commercial and business districts and in the public realm as well as in residential areas

f. Be capable of meeting the changing future needs of occupiers

g. Promote the sympathetic re-use of buildings, particularly where they make a positive contribution to the delivery of sustainable development and regeneration

#### **An Inclusive Environment**

**7.2** Inclusive environments are about designing places for the diverse needs of all users, including families, disabled people and older people.

**7.3** Paragraph 57 of the PPF states that it is important to plan positively for the achievement of high quality and inclusive design for all development, including individual buildings, public and private spaces and wider area development schemes. The NPPG adds that public spaces and routes should be attractive, accessible, safe and uncluttered for all users.

**7.4** Under the Equality Act 2010, the Council has a statutory duty to promote the interests of access for disabled people. As design can have potential to include or exclude from the outset, applicants should demonstrate in their design and access statements how they will ensure inclusive and accessible environments. All users should be able to access retail, services and employment and live dignified and independent lives.

**7.5** Standard accessible toilets meet the needs of some disabled people but not all. Being mindful of the Council's responsibility under the Equality Act, developments where there is public access such as major leisure facilities, shopping centres, transport hubs, and other large buildings where the public have access, are encouraged to provide a Changing Places toilet in addition to a standard accessible toilet.

**7.6** Part M of the Building Regulations and BS 8300 provides a minimum standard for inclusive design. The Council expects these to be considered at the beginning of the design process. Where conflict between inclusive design and conservation exists, the Council will work positively with the developer to arrive at an acceptable solution.

## Policy LPP 51

## An Inclusive Environment<sup>(Will become LPP50)</sup>

Developments shall achieve a high the highest standards<sup>(MM62)</sup> of accessible and inclusive design to ensure that they;

- Can be used safely, easily and with dignity by all
- Are convenient and welcoming with no disabling barriers, so everyone can use them independently without undue effort, separation or special treatment
- Are flexible and responsive taking account of the needs of different users
- Are maintained and managed to ensure they remain inclusive

# A Healthy and Active District

**7.7** The 2012<sup>(AM1)</sup> NPPF emphasises that planning principles should 'take account of and support local strategies to improve health, social and cultural wellbeing for all, and deliver sufficient community and cultural facilities and services to meet local needs'.

**7.8** Planning is important in shaping the environment in which we live, work and play. Providing leisure and recreation opportunities, or spaces for those activities to happen informally, can deliver significant environmental and economic benefits, opportunities for cultural activities and generally improve health and wellbeing by promoting an increase in physical activity. Providing opportunities to create these services and facilities can create happier, healthier and more resilient communities.

**7.9** There is a strong relationship between spatial planning and the wider determinants of health. The planning system can shape the built environment and influence human behaviour and lifestyles. Planning policy has a crucial role to play in ensuring that the opportunities exist for people to be able to make healthier life choices and also in addressing health inequalities. This includes promoting opportunities for allotments for healthy locally produced food and gardens for exercise and recreation.

**7.10** There is a wealth of evidence which shows the importance of the physical, social and economic environment to health and wellbeing. In particular, more studies in the area of mind-body medicine show the mental health benefits of physical exercise. It is imperative to ensure that the design of the built environment and new developments does not exacerbate health inequalities and make it harder for people to live healthy lives. In planning terms, the evidence suggests that the following issues impact on physical and mental health which should be addressed in the Health Impact Assessment where appropriate<sup>(AM48)</sup>;

- The location, density and mix of land uses
- Street layout and connectivity
- Access to public services, employment, local fresh food, education, leisure and recreation activities and other community services
- Safety and security
- Open and green space
- Affordable and energy efficient housing
- Air quality and noise
- Extreme weather events and a changing climate
- Community interaction
- Transport

**7.11** Statistics indicate higher than national average levels of excess weight amongst adults in the Braintree District and slightly above average participation in physical activity. 66.7% of adults living in the district are classed as having excess weight, which is higher than the English average of 64.8% (Public Health England 2016). Figures for the district from the National Child Measurement Programme have identified that 21.1% of reception children and 32.6% of year 6 children are classed as having excess weight (NHS Digital 2016).

**7.12** Hot food takeaways are often linked to obesity and being overweight. However, there are also behavioural and cultural factors associated with them. Hot food takeaways contribute to the mix of town centre retail, however it is important that they do not dominate the local retail food offer in the area. Over-abundance can displace other shop and food options and impact on the vitality and viability of town and neighbourhood centres. A5 use (hot food takeaways) are considered town centre uses and so will not normally be permitted beyond core retail areas and neighbourhood and local centres.

**7.13** The Council and partners will create opportunities to provide safe, healthy, active lifestyles by requiring Health Impact Assessments to seek contributions towards new or enhanced provision of infrastructure to help meet health service requirements, and ensure developments are designed to encourage walking and cycling, provide sufficient open space, sport, recreational facilities and services and facilities to create opportunities for healthy living.

**7.14** Developers will be expected to contact the Council at pre-application stage, in line with the guidance set out in the Statement of Community Involvement, to enable joint discussions to take place on the likely health and wellbeing impacts of proposals. This is an opportunity to strengthen the process of spatial planning through partnership working, community engagement, evidence sharing and co-ordination.

**7.15** Open space can serve different needs. It can provide wildlife habitats in built-up areas, generate economic benefits, attract business and tourism, create opportunities to grow food and contribute towards mental and physical health. There is a need to ensure that the District has a good provision of high quality and accessible green space, including publicly accessible natural green space, space for more formal recreation and allotments.

**7.16** The Braintree District is predominately rural which provides opportunities for recreational access to the open countryside. The rural lanes, off-road cycle routes such as the Flitch Way and national cycle routes all provide extensive opportunities for cycling activities throughout the District. There are also plenty of public footpaths and routes such as The John Ray Walk and The Essex Way which encourage walking in the countryside.

**7.17** The 2012<sup>(AM1)</sup> NPPF requires local planning authorities to set out policies to help enable communities to access high-quality open spaces and opportunities for sport and recreation. These policies are required to be based on a thorough understanding of local needs for such facilities and opportunities available for new provision. The needs of the Braintree District have been assessed in the Open Space, Sports and Recreational Facilities Study (2016). This study aims to develop and provide a strategy to determine the actions and resources required to guide the Council's decision making up until 2033 in these subjects.

# Health and Wellbeing Impact Assessment<sup>(Will become LPP51)</sup>

To ensure new development is designed to promote good health all developments over 50 residential units and non-residential developments over 1,000sqm will be required to undertake a Health Impact Assessment having regard to the Essex Design Guide Supplementary Guidance on Health Impact Assessments. Negative health impacts identified in a Health Impact Assessment must be resolved in the development or mitigations secured through planning condition(s) and / or a Section 106 Agreement.

Development proposals will be required to assess their impact upon health and wellbeing, the capacity of existing health services and facilities, and the promotion of health improvement activities.

For all Use Class C2 developments comprising residential care homes and nursing homes, Use Class C3 residential developments in excess of 50 units and non-residential developments in excess of 1,000sqm, this will take the form of a Health and Wellbeing Impact Assessment. This will measure the wider impact upon healthy living and the demands placed upon the capacity of health services and facilities arising from the development.

For Use Class A5 developments (hot food takeaways), a Health Impact Assessment will be required to be included in an application. Where an unacceptable adverse impact on health is established, permission will not be granted. In addition proposals for new hot food takeaways within 400m walking distance from the entrance points of primary or secondary schools will be restricted in order to promote the health and wellbeing of school pupils. Hours of opening will be limited to after 5pm on school days and lunch time opening will only be permitted where schools within 400m do not allow pupils to freely leave school premises during lunch breaks.

Where significant adverse health and wellbeing impacts are identified, planning permission will be refused unless infrastructure provision and/or funding to reasonably meet the health service requirements of the development are provided and/or secured by planning obligations or by the Community Infrastructure Levy (CIL) as appropriate.

The District Council will require Health and Wellbeing Impact Assessments to be prepared in accordance with the advice and best practise for such assessments as published by the Department of Health and other agencies such as NHS organisations across Essex. The impact of the development on health and wellbeing will need to be explained.<sup>(MM64)</sup>

#### Protection and provision of open space, sport and recreation

**7.18** The District Council's Open Space Study shows that the distribution of open space varies across the authority area but there are identified shortages of a least one type of open space in all wards. As such it is necessary to protect those open spaces unless suitable alternative provision can be provided to compensate for any loss.

**7.19** If a development is required to provide open space on site, the developer would be expected to set out, manage and maintain the open space in perpetuity. Arrangements will be submitted and approved by the Council. All types of development will be expected to contribute, except housing for the elderly will not have to contribute toward play space.

**7.20** The Council's evidence base outlines the type and level of open spaces required in the District. In order to meet this provision, a holistic approach will be used, to ensure that the most appropriate open space, and sports facilities are provided taking into account existing surplus and deficits, and the quality of existing facilities. The co-location of facilities will be encouraged to enhance their long term financial sustainability.

**7.21** To this end the Council will establish a Sports and Open Space delivery body involving key partners such as town and parish council's, local sports groups, Sport England, developers and Essex County Council to identify opportunities to improve and provide facilities over the life of the Plan.

7.22 Open space may also be co-located with other types of landscaping and natural features or SUDs. Successful dual use of areas are encouraged but require careful site planning and may not always be possible. The suitability for this type of dual use depends therefore on a site-by-site assessment in relation to both the proposal and existing development. The application of the sequential and (if necessary) exception tests together with analysis of surface water flows and groundwater issues remains the basis from which other layout proposals can then be considered. Features such as fencing or other surface alterations which would have a negative effect on the functioning of SUDs features should be avoided in a successful scheme. Similarly, if there are likely impacts arising from the use such as soil compaction these too should be considered. If the recreation value, of the area proposed for dual use is undermined by the requirements of flood risk design, then dual use may not be appropriate, or other layouts should be considered. This could happen where for example steep topography exists or swales are used in areas intended as being suitable for informal recreation such as children's play or ball games particularly where they fragment such areas. Such unsuitable areas should not be counted as recreational space. Recreational areas shall be designed to be safe for their users. Water storage features are particularly encouraged where they include features which nurture biodiversity and include safe public access. (AM50)

Туре	1-19 dwellings	20-49 dwellings	50-99 dwellings	100+ dwellings	250+ dwellings
Allotments	N	N	N	N	Y
Amenity/Natural Green Space	N	Y	Y	Y	Y
Parks and Sports and Recreation Grounds	N	N	N	N	Y
Play Space (Children)	N	N	Y	Y	Y

**7.23** The following table outlines what type and when provision would be required on site.

Туре	1-19	20-49	50-99	100+	250+
	dwellings	dwellings	dwellings	dwellings	dwellings
Play Space (Youth)	Ν	Ν	Ν	Ν	Y

Open Space Type of Provision

# Provision for Open Space, Sport and Recreation<sup>(Will become LPP52)</sup>

All developments will be expected to provide new open spaces in line with the requirements set out in the Open Spaces Supplementary Planning Document 2009 or successor document.

Where the Council has identified, in an up-to-date and robust evidence base and strategy, a surplus in one type of open space or sports and recreational facility but a deficit or qualitative issues in another type, planning conditions or obligations may be used to secure part of the development site for the type of open space or sports and recreational facility that is in deficit or needs quality improvements to increase capacity. The Council will also consider where development may also provide the opportunity to exchange the use of one site for another to substitute for any loss of open space, or sports or recreational facility. Such replacement provision should be equivalent or better in terms of quality and quantity and be in a suitable location.

For small sites where on-site provision is impractical, consideration will be given to opportunities for off-site provision or improvements within the ward or an adjacent ward.

Open space, and sports and recreational land and buildings facilities that are identified as needed in the Council's Open Space Study and/or are of high quality, or of particular value to a local community, will be recognised and given protectioned by the Council. Areas of particular quality may include;

- Small areas of open space in urban areas that provide an important local amenity and offer recreational and play opportunities
- Areas of open space that provide a community resource and can be used for informal or formal events such as community, religious and cultural festivals
- Areas of open space that particularly benefit wildlife and biodiversity
- Areas identified as visually important on the proposals map
- Play areas, and sport and recreation grounds and associated facilities

Existing open space, sports and recreational buildings and land shall not be built on unless ana robust and up to date assessment has been undertaken which has clearly demonstrated that the open space or the buildings and land to be they are surplus to requirements or the proposed development is otherwise compliant with this policy as a whole<sup>(MM65)</sup>. For open space, 'surplus to requirements' should include consideration of all the functions that open space can perform. Not all open space, sport and recreational land and buildings are of equal merit and some may be available for alternative uses. Developers will need to consult the local community and demonstrate that any proposals are widely supported by them.

In considering planning applications which could impact on open space, the Council shall weigh any benefits being offered to the community against the loss of open space that will occur. The Council will seek to ensure that all proposed development takes account of, and is sensitive to, the local context. In this regard, the Council shall consider applications with the intention of;

- Avoiding any erosion of recreational function and maintaining or enhancing the character of open spaces
- Ensuring that open spaces do not suffer from increased overlooking, traffic flows or other encroachment
- Protecting and enhancing those parts of the rights of way network that may benefit open space and access to the wider countryside
- Mitigating the impact of any development on biodiversity and nature conservation

#### **Equestrian Facilities**

**7.24** Equestrian-related development refers to all horse-related facilities including commercial and householder development of stables, manèges and ancillary buildings. Whilst it is recognised that equestrian development is a rural use, development needs to be carefully managed to ensure that there is not a detrimental impact on the countryside character or other rural uses.

**7.25** For most proposals, the availability of suitable off road routes will need to be considered, providing a safe and traffic free route for horse riders to use. However in some circumstances the availability of on site facilities may lessen this need and would be considered on a case by case basis. These should not be related to the personal circumstances of the applicant.

**7.26** Equestrian development should be well-related to the person managing the facility's existing dwelling to avoid the creation of new journeys within the countryside, to assist with security and animal welfare and to remove the pressure for new residential accommodation in support of the development. External Lighting must meet the criteria of the External Lighting Policy LPP 81.

# Equestrian Facilities<sup>(Will become LPP53)</sup>

New riding schools, stable buildings or other equestrian facilities, or extensions to such facilities, will be permitted where they meet all the following criteria;

a. There is no significant effect on important landscape or nature conservation interests or any adjacent residential area

b. No alterations to vehicular highways in the area are required The vehicle movements generated by any new building should be able to be safely and efficiently accommodated on the existing road network without detriment to the character of the local area

c. Bridleways, byways or other usable off-road routes in the vicinity are designed to accommodate horse riders

d. Sufficient land is available for grazing and exercise where necessary

e. There is no significant effect on the setting of designated or non-designated heritage assets.

Proposals for new or extended residential accommodation will only be permitted if a submitted business plan demonstrates that there is a convincing case for residential accommodation, and provided that they accord with criteria above. The accommodation permitted will only be the minimum required to meet the needs of the relevant business.<sup>(MM66)</sup>

# **Creating High Quality Spaces**

**7.27** Where people live has a major effect on their life. If where people live is well-planned, appropriately designed and effectively managed, their environmental quality of life is more likely to be of a good standard. This chapter establishes the link between planning and design to help produce improved living environments which results in a better quality of life for all. The objective is to encourage and assist those involved in the planning of new developments to think more imaginatively about the best possible design and layout.

7.28 In general, an effective approach to planning, design and development is one which;

- Makes efficient use of the available land and buildings and reduces the demand for green field development
- Provides homes which are attractive and environmentally friendly
- Encourages well laid out urban areas with good quality buildings, well-designed streets and good quality public open spaces
- Allows people to get to work easily and to the services they need like local shops and health and leisure facilities
- Makes good public transport viable and makes walking and cycling attractive options

**7.29** The Council is committed to ensuring high standards of planning, design and layout in the District as well as recognising the importance of the quality of the environment and its heritage assets. The 2012<sup>(AM1)</sup> NPPF emphasises that it is important to plan positively for the achievement of high-quality and inclusive design for all development, including individual buildings, public and private spaces and wider area development schemes. In accordance with the 2012<sup>(AM1)</sup> NPPF, the Council will require good development design and also the protection and enhancement of the historic environment, including within its historic market towns, conservation areas, listed buildings, scheduled monuments, factory garden village (Silver End), historic parks and gardens, rural landscapes and archaeological assets.

**7.30** The Essex Design Guide is a useful starting point for a development and provides guidance regarding amenity standards, layouts and separation distances for dwellings. The guide should be used flexibly and should not prevent innovative layouts or design proposals.

The Essex Design Guide encourages the creation of residential environments which provide the opportunity for people to be active. The advice in the Guide should be used as a starting point for considering how to encourage physical activity in design and layout of developments. This should be supplemented by consideration of Sport England's Active Design guidance which provides further detail. Assessing proposals against the 10 Active Design principles and the checklist in the guidance will help demonstrate that opportunities for encouraging physical activity have been fully considered as well as a high standard of design and layout in a development.<sup>(AM51)</sup>

**7.31** Noise category C and D in the policy below, refers to noise situations such as development adjacent to trunk roads or railway lines, and is noise level which would not permit the opening of windows.

# Layout and Design of Development<sup>(Will become LPP54)</sup>

The Council will seek a high standard of layout and design in all developments in the District and encourage innovative design where appropriate. Planning permission will be granted where the relevant following criteria are met;

- 1. The scale, layout, height and massing of buildings and overall elevation design should reflect or enhance the area's local distinctiveness and shall be in harmony with the character and appearance of the surrounding area; including their form, scale and impact on the skyline and the building line
- 2. Buildings and structures should be of the highest architectural quality, be of a proportion, composition, scale and orientation that enhances, activates and appropriately defines the public realm, comprise details and materials that complement, but not necessarily replicate, the local architectural character
- 3. There shall be no unacceptable impact on the amenity of any nearby properties including on privacy, overshadowing, loss of light and overbearing impact
- 4. The public realm including buildings, open areas, circulation spaces, and other townscape and landscape features shall be of a high standard of design and materials and they shall be consistent with affordable long term maintenance which is appropriate to the character and historic value of the area
- 5. Designs shall be sensitive to the need to conserve and enhance local features of architectural, historic and landscape importance, particularly within Conservation Areas and in proximity to heritage assets
- 6. Development proposals will incorporate measures for environmental sustainability throughout the construction, occupation and demolition of the development; in relation to energy conservation, water efficiency, waste separation (internal and external), climate change, flood resilience and resistant construction and the use of materials with low overall energy requirements
- 7. Designs shall incorporate details of waste storage and collection arrangements, including provision for recycling, within the site to ensure that the impact on amenity and character are considered and recycling is optimised
- 8. Designs and layouts shall promote a safe and secure environment, crime reduction and prevention, and shall encourage the related objective of enhancing personal safety with the maximum amount of natural surveillance of roads, paths and all other open areas and all open spaces incorporated into schemes
- 9. Landscape proposals should consist of native plant species and their design shall promote and enhance local biodiversity and historic environmental assets. Biodiversity net gain through the provision of new priority habitat where appropriate is encouraged. Development layouts must be appropriately designed to accommodate structural tree and hedge planting and ensure that future interference with highway safety, roads, pavements, services and properties is minimised The planting of trees in inappropriate places such as highway verges and in close proximity to dwellings shall be avoided in order to prevent interference with highway sight lines and root damage to roads, pavements and properties

- 10. The design and level of any lighting proposals will need to be in context with the local area, comply with national policy and avoid or minimise glare, spill and light pollution on local amenity, intrinsically dark landscapes and nature conservation
- 11. Use of sustainable modes of transport are promoted in the design and layout of new development, the highway impact shall be assessed and the resultant traffic generation and its management shall seek to address safety concerns. and avoid significant increases in traffic movement, particularly in residential areas Developments which will result in a severe impact upon the highway network (taking into account cumulative impacts) will be refused unless they can be effectively mitigated
- 12. Proposals for the long-term maintenance of public areas and landscaping are included
- 13. The development proposed should not have a detrimental impact on the safety of highways or any other public right of way and its users
- 14. Developments shall be legible and accessible to all and create or contribute to a coherent sense of place that is well articulated and visually interesting and welcoming
- 15. Developments shall be permeable and well-connected to walking and cycling networks, open spaces and facilities
- 16. Residential developments shall provide a high standard of accommodation and amenity for all prospective occupants.
- 17. Developments should avoid single aspect dwellings that are: North facing; exposed to noise categories C or D; or contain three or more bedrooms. Where single aspect dwellings are proposed, the designer should demonstrate how good levels of ventilation, daylight and privacy will be provided to each habitable room
- 18. The provision of Pprivate outdoor amenity space shall be provided in accordance with having regard to the standards set out in the Essex Design Guide, or it's successor, and shall be accessible, usable and well-related to the development.
- 19. Development proposals should demonstrate that adequate foul water treatment and disposal already exists or can be provided in time to serve the development<sup>(MM67)</sup>

# **Heritage Assets**

#### **Conservation Areas**(AM52)

**7.32** Conservation Areas are designated under the Planning (Listed Building and Conservation Areas) Act 1990. There are 39 Conservation Areas within the District, which are identified on the Proposals Map and Insets. These areas make an important contribution to the high-quality of the built environment. The Council has a duty to preserve and enhance these areas and to ensure that development preserves or enhances the character and appearance of Conservation Areas in the District. Such areas should be regularly monitored and reviewed from time-to-time in order to ensure that they are of sufficient architectural or historic value to justify their status. The Council will encourage enhancement works in Conservation Areas where opportunities arise through development proposals.

**7.33** Residential properties within Conservation Areas have additional restrictions on what can and cannot be done without consent from the Council. This includes reduced permitted development rights for domestic buildings, demolition, work to trees and the positioning of satellite dishes. Persons living within Conservation Areas should check with the Council prior to commencing any works which may require a consent. Parts of Silver End are covered by additional restrictions and further guidance is available from the Local Planning Authority on this.

There are currently two conservation Areas on the Heritage at Risk Register (Sible Hedingham and Silver End). The Council will work with partners and look for opportunities to improve the condition of these conservation areas where possible.<sup>(AM53)</sup>

**7.34** Development proposals in Conservation Areas should be of a quality that respects the historic and architectural character of the area.

## Policy LPP 56

#### Conservation Areas<sup>(Will become LPP55)</sup>

The Council will encourage the preservation and enhancement of the character and appearance of designated Conservation Areas and their settings. These include the buildings, open spaces, landscape and historic features and views into, out from and within the constituent parts of designated areas. Built or other development within or adjacent to a Conservation Area and affecting its setting will be permitted provided that all the following criteria are met;

a. Where the proposal enhances the character, appearance and essential feature of the Conservation Area or its setting

b. Details of existing buildings which make a positive contribution to the character and appearance of the Conservation Area will be retained

c. Building materials are of high quality and appropriate to the local context.

## Demolition In Conservation Areas<sup>(Will become LPP56)</sup>

Demolition of an unlisted building or structure in a Conservation Area will only be granted in the most exceptional circumstances, where all the following criteria are fully satisfied;

a. Its removal would not have a negative or neutral impact on the street-scene

b. The structure to be demolished makes a negative contribution to the character or appearance of the Conservation Area

c. Its removal would be beneficial to the local environment or infrastructure

d. A detailed redevelopment scheme is included and approved as part of the demolition proposal which would preserve or enhance the character <del>and</del> or<sup>(MM68)</sup> appearance of the area

**7.35** Where the display of advertisements is within a designated Conservation Area, or impacts its character or appearance, the Council will utilise the policies outlined overleaf.

# Shop Fronts, Fascias and Signs in Conservation Areas<sup>(Will become LPP57)</sup>

The Council will apply all the following policies for the control of fascias and signs in Conservation Areas;

a. Large or unduly deep fascias will be discouraged as they tend to assume bold proportions, which detract from the vertical emphasis of historic and other buildings, particularly if applied across more than one frontage without an interval

b. Lettering and symbols should be in scale with both the building and any board or structure on which they are located. They should avoid enlarged type-faces and cramped spacing. Individual cast metal or cut-out serif letters are considered appropriate since they should not detract from the major focal interest of the facade and they have the added advantage of strong definition

c. Dominant or overpowering signs and those which appear unnecessary and repetitive will be resisted. In particular, many national identity signs are disruptive to domestic scale and inappropriate for conservation areas. Hanging signs may be acceptable where fascia signs are inappropriate

d. Any undue proliferation of advertisement displays will be opposed and signs above groundfloor level will normally be refused

e. All advertisements should be designed as an integral part of the host building, of a size and design, which is in harmony with the character of the Conservation Area

f. Display windows should be sub-divided into areas which create proportional harmony and relate to the character and features of the building

g. Traditional materials should be used wherever possible

h. Inappropriate division of the buildings behind their facades will not be permitted

i. Stall risers should always be provided: They should be between 450mm and 700mm high and have a moulded projecting sill, to provide a strong junction with the glass

# Illuminated Signs in Conservation Areas<sup>(Will become LPP58)</sup>

The Council will apply all the following criteria for the control of illuminated fascia and projecting signs in Conservation Areas;

a. Well-designed and proportioned fascia signs will be considered favourably, depending upon the building and the setting, provided that the lettering only is illuminated

b. Wholly illuminated fascia signs, which are badly designed, using high glossed materials and large lettering out of keeping with the character of the area or the building on which they are to be displayed, will not be permitted

c. Well-designed hanging signs using traditional materials and lettering will be considered on their merits in relation to the buildings and the setting. Any illumination necessary shall take the form of discreet external down lighting

d. Projecting and hanging signs should be non-illuminated and at, or just below, fascia level

e. Where illumination is proposed for shop fronts it should always be provided externally, internally illuminated signage will be resisted

#### Heritage Assets (AM54)

**7.36** The National Heritage List for England shows that in 2017 the District had 3,237 heritage assets including 3,189 listed buildings of all grades, 40 Scheduled Ancient Monuments, 39 Conservation Areas and 8 Historic Parks and Gardens.

**7.37** Buildings listed as being of special architectural or historic significance are subject to additional legislative controls, due to their intrinsic significance and their contribution to the character and appearance of their setting. Listed buildings often dominate the character of Conservation Areas, lying at the historic core of towns and villages. A number of listed buildings in the District are in rural locations, where their settings can affect wider tracts of land.

**7.38** A number of Historic Parks and Gardens (many of which are associated with surviving or demolished manor houses) have been identified by Historic England as worthy of protection and included in its register. Although inclusion does not convey any additional powers over development, the protection of their special character is a material consideration, to be taken fully into account in any development proposals affecting registered parks or gardens, or their settings.

**7.39** A schedule has been kept since 1882 of monuments considered to be of national importance by the Government. The Ancient Monuments and Archaeological Areas Act 1979 supports a formal system of Scheduled Monument consent for any work to a designated monument.

**7.40** The 2012<sup>(AM1)</sup> NPPF makes it clear that great weight should be given to the conservation of heritage assets. Non-designated heritage assets of archaeological interest that are demonstrably of equivalent significance to scheduled monuments should also be considered subject to the policies for designated heritage assets. Heritage assets should be conserved for their contribution to the quality of life of local residents and visitors as they offer significant social, cultural, economic and environmental benefits. Substantial harm such as the total or partial loss of an asset or setting, or loss of Grade II heritage assets should be exceptional and in the case of designated heritage assets of the highest significance (Grade I or II\*, Registered Parks and Gardens, and Scheduled monuments), should be wholly exceptional. AsM such, applications for total or partial demolition of listed buildings and other heritage assets will not be permitted unless there are very clear circumstances indicating that there are no practical alternatives to demolition and that the intended development will produce substantial public benefits.

**7.41** The Council will support the preparation of a local heritage list by local community volunteers to be based upon selection criteria in accordance with the Historic England Good Practice Guidance. This local list would be used to identify significant local heritage assets and would strengthen their role as a material planning consideration.

# Heritage Assets and their Settings<sup>(Will become LPP59)</sup>

Development of internal, or external alterations, or extensions, to a listed building or listed structure (including any structures defined as having equivalent status due to being situated within the curtilage of a listed building and locally listed heritage assets) and changes of use will be permitted when all the following criteria are met;

#### For designated heritage assets:

the development meets the tests set out in national policy.

a. The works or uses do not harm the significance of the setting, character, structural stability, and fabric of the building or structure

b. The works or uses do not result in substantial harm, or damage to the building or structures historic and architectural elements which are considered to be of significance or special importance

#### For All heritage assets:

ea. The works or uses include the use of appropriate materials and finishes

db. The application submitted contains details of the significance of the heritage asset, within a Heritage Statement which should include any contribution made by their setting

ec<sup>(MM69)</sup>. There may be a requirement for appropriate specialist recording to be carried out prior to the change of use, demolition or conversion of a listed building or associated historic building

The Council will seek to preserve and enhance the immediate settings of heritage assets by appropriate control over the development, design and use of adjoining land.

# **Demolition of Listed Buildings or Structures**

**7.42** Proposals for the demolition of listed buildings will only be considered appropriate in exceptional circumstances. The preservation of all heritage assets will be the default position of the Council.

# Demolition of Listed Buildings or Structures<sup>(Will become LPP60)</sup>

Consent for the partial or total demolition of a listed building or structure will only be granted in the most exceptional circumstances where all the following criteria are fully satisfied:

ea. All reasonable efforts have been made to sustain existing uses, find viable new uses through appropriate marketing or secure preservation through a form of charitable or community an alternative ownership and that these efforts have failed

ab. The demolition is demonstrably unavoidable for structural safety reasons

<del>bc</del>. The redevelopment of the site would provide an extraordinary benefit for the local area which would decisively outweigh the loss resulting from demolition

ed. Demolition works are made conditional upon planning permission being granted and a contract agreed for when redevelopment is intended

de. Appropriate specialist recording is carried out prior to demolition<sup>(MM70)</sup>

## Enabling Development - Detete - MM71

**7.43** Enabling development is defined as development within the vicinity of a heritage asset for the claimed purpose of assisting its repair, restoration or improvement.

7.44 The NPPF requires local authorities to assess whether the benefits of a proposal for enabling development (which would otherwise conflict with planning policies, but would secure the future conservation of a heritage asset) outweigh the disadvantages of departing from those policies. The Historic England Enabling Development Guidance (updated in 2012) provides further guidance on this matter and this will help the Council determine the suitability of 'enabling development proposals'.

#### **Enabling Development**

Development proposals to secure the future of a heritage asset will be considered on their merits and assessed on the basis of the need to preserve the heritage asset. Such proposals will be permitted subject to meeting all the following criteria;

- a. It will not materially harm the heritage values of the place or its setting
- b. It avoids detrimental fragmentation of management of the heritage assets
- c. It will secure the long-term future of the place and where applicable its continued use for a sympathetic purpose
- d. It is necessary to resolve problems arising from the inherent needs of the place rather than the circumstances of the present owner or the purchase price paid
- e. Sufficient subsidy is not available from any other source
- f. It is demonstrated that the amount of enabling development is the minimum necessary to secure the future of the place and that its form minimises harm to other public interests
- g. The public benefit of securing the future of the significant place, through such enabling development, decisively outweighs the dis-benefits of breaching other public policies<sup>(MM71)</sup>

# **Sites of Archaeological Importance**

**7.45** A Historic Environment Characterisation Report (HECR) has been produced for the Braintree District which outlines the sensitivity, diversity and value of the historic environment within the District. It provides a comprehensive account of the character of the District's historic environment and the heritage assets that contribute towards that character. The Historic Environment Record contains 6,622 records relating to the historic environment in the Braintree District. The majority of archaeological sites are not designated; however, it is recognised that many are of a similar significance to designated assets.

**7.46** Where a site on which development is proposed includes, or has the potential to include, heritage assets with of<sup>(AM55)</sup> archaeological interests the applicant should describe the significance of any heritage assets affected. As a minimum, the Historic Environment Record should have been consulted and an appropriate assessment produced.

**7.47** Although it may not always be feasible to retain archaeological remains where they are found there will be presumption in favour of retaining such remains wherever possible. Proposals will be encouraged which incorporate any archaeological or historic features that are discovered within the development.

# Policy LPP 63

# Archaeological Evaluation, Excavation and Recording<sup>(Will become LPP61)</sup>

Where important archaeological remains are thought to be at risk from development, or if the development could impact on a Scheduled Monument or Historic Registered<sup>(MM72)</sup> Park and Garden, the developer will be required to arrange for an archaeological evaluation of the site to be undertaken and submitted as part of the planning application. The Essex Historic Environment Record should be the primary source for assessment for archaeological potential. The evaluation will assess the character, significance and extent of the archaeological remains and will allow an informed decision to be made on the planning application. Such assessments should be proportionate to the importance of the site and a programme of archaeological investigation may be necessary for sites likely to contain significant archaeology.

Planning permission will not be granted if the remains identified are of sufficient importance to be preserved in situ and cannot be so preserved in the context of the development proposed, taking account of the necessary construction techniques to be used.

Where archaeological potential is identified but there is no overriding case for any remains to be preserved in situ, development which would destroy or disturb potential remains will be permitted, subject to conditions ensuring an appropriate programme of archaeological investigation, recording, reporting and archiving prior to development commencing. There will be a requirement to make the result of these investigations publicly accessible.

# **Community Facilities**

**7.48** The District Council, with the help of the community, has to plan positively for the provision of community facilities and other local services, to ensure people have access to the services they need. These can act as hubs for local communities to come together and act as valuable community assets.

**7.49** The Local Plan aims to stop the unnecessary loss of valued facilities and services, particularly when this reduces the communities ability to meet its day to day needs and support the needs for facilities and services to expand and modernise in a way that is sustainable.

#### **Educational Establishments**

**7.50** New primary schools, secondary schools and early years provision will be needed in the District to support the new homes and communities that are being created. Paragraph 72 of the 2012<sup>(AM1)</sup> NPPF sets out that great importance should be placed on the need to provide new school places. It also states that the Local Planning Authorities take a proactive, positive and collaborative approach to meeting this requirement giving great weight to the need to create, expand or alter schools or education facilities.

**7.51** Existing schools will be supported to ensure they are able to deliver high-quality educational provision and act as hubs for their local community. Remodelling and expansion of schools will be supported wherever possible. The loss of school grounds or school buildings themselves will only be supported where it has been proven that there is not an educational need for the site, now or in the future, or that improved accommodation is being provided in an alternative location. In applications involving loss of school playing fields, the proposal will need to include as assessment against Paragraph 74 of the 2012<sup>(AM1)</sup> NPPF and Sport England's policy exceptions for the development of playing fields.

**7.52** Applications for existing schools are often dealt with by the County Council, but in some circumstances the District Council will be the relevant Local Planning Authority. The policy below will apply to decisions made by Braintree District Council, and will be used to inform any consultation responses submitted to applications which are determined by Essex County Council.

# Educational Establishments<sup>(Will become LPP62)</sup>

Sites proposed or in current educational use are protected on the Proposals Map for that use. The change of use or re-development of educational establishments and their grounds will not be permitted unless:

a. It can be clearly demonstrated that the use of the site is genuinely redundant and no other alternative educational or community use can be found

b. Satisfactory alternative and improved facilities will be provided

c. The area of the site to be redeveloped is genuinely in excess of Government guidelines for playing field provision, taking into account future educational projections

The Council will support appropriate and well-designed proposals for new school and education facilities in sustainable locations on sites of a sufficient size to accommodate the range of facilities required. The following sites are identified on the Proposals Map for new educational facilities;

a. Land at Ravens Avenue, Halstead

b. Lodge Farm, Witham<sup>(MM73)</sup>

Where necessary, the Council will utilise planning obligations to help to mitigate any adverse impacts of an educational development and assist in delivering development that has a positive impact on the community.

The Council recognises the differences in location and design requirements between rural and urban based new education proposals in the District and will assess applications accordingly.

#### **Local Community Services and Facilities**

**7.53** In existing communities the Local Planning Authority seeks to protect existing community facilities and will aim to ensure new facilities are created with the establishment of new communities. These facilities can include village and community halls, shops, public houses, post offices, banks, places of worship, doctors surgeries and other services. Together, they provide facilities to meet local needs, create sustainable communities and reduce the need to travel. The provision and enhancement of these facilities or their diversification to support their ongoing viability will be supported wherever possible, subject to other policies within this Plan.

**7.54** The policy is mainly applicable to all areas outside of the three main towns of the District. Within the towns the provision and retention of local community facilities will continue to be strongly supported. However, there is more likely to be alternative facilities close by for residents to access. Within the villages and the countryside there is less likely to be alternative local facilities located within reasonable distance which makes their provision and enhancement key to local life.

**7.55** There are some community facilities in the District such as public houses which have been successfully nominated as assets of community value. Where applications involve the change of use of an asset of community value, the period for community purchase of the asset before sale must be adhered to and the fact that the building or land is an asset of community value will be a material consideration in the determination of the planning application.

**7.56** Applications for the change of use or loss of a community facility will be expected to be accompanied by a marketing and viability appraisal which will be independently verified at the cost of the applicant before the application is determined. The appraisal will be expected to cover at least a 12 month period.

## Policy LPP 65

# Local Community Services and Facilities<sup>(Will become LPP63)</sup>

The Council will seek the retention of all existing community facilities and services where they meet an identified local need. In addition to community facilities as specified in the NPPF,<sup>(MM74)</sup> the following assets are identified for community use:

- a. Land off Temple Lane, Community Woodland, Silver End
- b. Molly's Wood, Community Woodland & Orchard, Sible Hedingham

Proposals for the change of use of community facilities to other uses will be permitted where all the following criteria are met;

- 1. An independently verified and robust marketing exercise has been carried out and submitted with the application demonstrating that the facility is unviable and there is little or no prospect of being viable in the future,
- 2. All other reasonable options for retaining the facility have been considered
- 3. Proposals for the change of use of health care facilities to other uses will not be permitted unless proposals are consistent with the service provider's strategy for infrastructure provision in the wider area and/or modernisation programme for delivery of that service or facility
- 4. If a proposal involves the redevelopment of an existing community facility which is still in use, a replacement facility of equal or better quality will be provided

The provision of new or enhanced community facilities will be supported wherever possible. Sites for the construction of new community facilities are safeguarded on the Proposal Map as follows:

- a) Butler Road, Halstead
- b) Community Facility on Land Adjacent Nuns Walk, Great Yeldham
- b) Community Facility on Land at Hunnable Industrial Estate, Great Yeldham

127

#### **Cemeteries and Churchyards**

**7.57** Community facilities include places of worship and the District's towns and villages include a tapestry of churches, cemeteries and churchyards. These facilities are protected for their heritage value and character, as well as the provision of community facilities and green space.

**7.58** Applications for new burial grounds must take into consideration the risk of groundwater contamination and must not create other nuisances. The Environment Agency is a statutory consultee on any proposals for new burial sites and applications are advised to refer to their guide for assessing the groundwater pollution potential of cemeteries.

## Policy LPP 66

### Cemeteries and Churchvards<sup>(Will become LPP64)</sup>

The Local Planning Authority will seek retention of all existing cemeteries and churchyards unless the following criteria is met;

- All other reasonable options for retaining the facility have been considered, or
- A replacement facility or equal or better quality will be provided.

An extension to Bocking Cemetery and to the churchyard at St Mary The Virgin, Great Bardfield are allocated and are shown on the Proposals Map

# The District's Natural Environment

| Section 2 - Local Plan Proposed Mods November 2021

# **8 The District's Natural Environment**

**8.1** Braintree is a largely rural District that enjoys a high quality natural environment, representing a wide range of landscapes and habitats. These reflect the varied landscape and topography in the District, which in turn is underlaid by an extensive and varied range of geological formations of limestones, clays and greensands. The Council is committed to protecting the character and diversity of landscapes of local and national importance, their distinctiveness, wildlife, biodiversity and geodiversity.

**8.2** The National Planning Policy Framework (2012) states that the planning system should recognise the wider benefits of ecosystem services. Information about ecosystem services is in 'Biodiversity 2020, A Strategy for England's biodiversity and ecosystems services', published by Defra, and updated in 'Biodiversity 2020: A Strategy for England's wildlife and ecosystem service indicators'. An introductory guide to valuing ecosystems services has also been published by Defra along with a practice guide which could, where appropriate, inform plan-making and decision-making on planning applications. The 25 Year Environment Plan published in 2019 set out how the government will improve the environment over a generation by creating richer habitats for wildlife and improving air and water quality. This created environmental indicators which were reviewed in a progress report in 2021<sup>(AM56)</sup>.

**8.3** The Council seeks to maintain and enhance the extent, quality and diversity of the area's heritage of wild flora and fauna and, safeguard its habitats from harm where new development is proposed. Planning applications are screened and assessed for wildlife impact. Where there is a reasonable likelihood of any impact, adequate site surveys and suitable mitigation measures are proposed. Protected species are animals and plants that receive protection under a variety of legislation including the Wildlife and Countryside Act 1981 (as amended), Natural Environment and Rural Communities Act 2006 the Conservation of Habitats and Species Regulations 2010 (as amended), and the Protection of Badgers Act 1992 (as amended).

**8.4** In applying policy to avoid, mitigate or compensate for significant harm to biodiversity, the 2012<sup>(AM1)</sup> NPPF promotes the following hierarchy: information, avoidance, mitigation, and compensation. The usual means to ensure that mitigation or compensation measures are secured is through planning conditions or planning obligations, depending on circumstances. Where compensation is required, a number of avenues are available. The applicant might offer a scheme tailored to the specific context or consider the potential for biodiversity offsetting with the Local Planning Authority.

**8.5** The 2012<sup>(AM1)</sup> NPPF describes Green Infrastructure as 'A network of multi-functional green space, urban and rural, which is capable of delivering a wide range of environmental and quality of life benefits for local communities'. Natural England consider that open space and Green Infrastructure within the District play an important role in providing recreational alternatives to Nature Conservation Sites of International, European and National Importance. In particular those sites on the Essex Coast identified in the HRA and also the River Ter SSSI. It is important that this role is maintained into the longer term by maintaining and managing these areas.<sup>(AM57)</sup>

**8.6** The District has a range of existing green and blue infrastructure assets which serve a number of different functions. Assets such as open spaces, parks and gardens allotments, woodlands, trees, fields hedges, lakes, ponds, meadows and grassland, playing fields, footpaths, former railways, cycleways and waterways, ponds and lakes all represent elements which can be considered as Green or Blue<sup>(AM58)</sup> Infrastructure.

**8.7** The concept of Green Infrastructure encourages connecting such spaces and seeking opportunities to increase their function and connectivity to the benefit of the community and natural world. While connectivity is to be encouraged, there will be instances where it will not be appropriate e.g. public access to fragile priority habitats or sensitive wildlife sites.

**8.8** Green Infrastructure, including open spaces and sports provision contributes to the quality of life and health of its residents. Green space and functioning ecosystems help in human and biodiversity's adaptation to the extremes of climate change. These areas counterbalance the heat island effect of built-up areas and particularly, where there is tree planting, can provide opportunities for people to keep cool in hot weather.

**8.9** Green Infrastructure will be implemented provided through application of the other a range of policies in the Local Plan including those covering climate change, development design, and application of the Open Space Strategy well as through the application of the and Trees Strategyies<sup>(MM75)</sup>.

## Policy LPP 67

# Natural Environment and Green Infrastructure<sup>(Will become LPP65)</sup>

Development proposals must take available measures to ensure the protection, and where possible, the enhancement of the natural environment, habitats, biodiversity and geodiversity of the District and to be acceptable, also taking climate change and water scarcity into account in their design. This will include, where appropriate, protection from pollution. Proposals inside the district which are likely to adversely affect, either individually or cumulatively, International or Nationally designated nature conservation sites within and outside the district will not normally be acceptable.

The Council will expect all development proposals, where appropriate, to contribute towards the delivery of new Green Infrastructure which develops and enhances a network of multi-functional spaces and natural features throughout the District. This will be proportionate to the scale of the proposed development and the rural or urban context. The Council will support and encourage development which contributes to the District's existing Green Infrastructure and where possible, enhances and protects networks and adds to their functions. It will secure additional provision where deficiencies have been identified. Open space and green infrastructure may in some instances be required to provide alternatives to European sites and that such sites should be designed and managed appropriately to maximise their potential effectiveness in this role.<sup>(MM76)</sup> Proposals which undermine these principles will not be acceptable.

# **Biodiversity, Landscape Character and Agriculture**

**8.10** Biodiversity is the variety of different types of life found on the planet and the variations within species. Geodiversity is the variety of earth materials, forms and processes that constitute and shape the Earth, either the whole or a specific part of it. Biodiversity and geodiversity are fundamentally important to conserve for their own sake and they also offer significant social, environmental and economic benefits which are essential to life as we know it.

**8.11** There are various designations given to sites of particular environmental and/or biodiversity and geodiversity importance in Britain. As of 2017, the landscape in the Braintree District includes four areas protected Special Scientific Interest (SSSIs), as well as seven Local Nature Reserves, Local Wildlife Sites, and Special Roadside Verges. Designations outside of the District boundary may also be affected by development within the District, and will be monitored as appropriate.<sup>(AM59)</sup>

**8.12** The Essex Biodiversity Action Plan was updated in 2011 and the current plan sets out conservation targets and contains action plans for various priority habitats and species in Essex through the period 2010 - 2020. The Council will seek to optimise conditions for wildlife to improve biodiversity, tackle habitat loss and fragmentation, and continue to implement the guidance of the current Essex Biodiversity Action Plan.

**8.13** Applications for development affecting, or with the potential to affect, a nationally or locally designated site, protected species, priority species or priority habitat on the Red Data List, or habitat suitable for a protected species or species on this list, will need to be accompanied by an ecological survey. This survey shall be undertaken to reflect the standards set out by BS42020:2013 (as superseeded)<sup>(AM60)</sup>. This should explain how the proposed development is acceptable in accordance with the relevant sections of the strategic policy.

**8.14** Green Infrastructure is a phrase used to describe all green and blue spaces in and around urban areas, consisting of component elements such as trees, hedges, parks, private gardens, green roofs, green walls, agricultural fields, rivers and ponds. The term covers all land containing these features, regardless of its ownership, condition or size. Green Infrastructure networks are important to both create and enhance the biodiversity value of wildlife corridors and ecological networks. They are also capable of delivering a wide range of environmental and associated quality of life benefits for local communities. Trees are an important component in their own right both within and outside Green Infrastructure networks. They make positive impacts on health, biodiversity, in mitigating climate change and in linking elements of green infrastructure network. These roles shall be recognized in their protection, planting location, method and maintenance to ensure existing and new trees do not die prematurely they must be planted and maintained to a good standard.<sup>(AM61)</sup>

**8.15** The Council will look to create and enhance the biodiversity value of wildlife corridors through Green Infrastructure networks and other methods where it is possible to do so, and seek the protection of Local Nature Reserves and Local Wildlife Sites. Designating new reserves and sites will be examined where appropriate. Development proposals will be supported where they protect and enhance sites that are locally and/or nationally designated for their importance to nature conservation, ecological or geological value as well as non-designated sites of ecological or geological value.

# Protected Sites Species, Priority Species and Priority Habitat<sup>(Will become LPP66)</sup>

#### National and International Designations

Sites designated for their international, European and national importance to nature conservation; including Ramsar sites, Special Protection Areas (SPA), Special Areas of Conservation (SAC), should be protected from development likely to have an adverse effect on their integrity whether they are inside or outside the District. Proposals likely to have an adverse effect will require a full assessment in line with European legislation.

Planning permission for major development will be refused in these areas except in exceptional circumstances where overriding public interest be demonstrated.

Proposals which are considered to have a likely significant effect on these sites will require an Appropriate Assessment (AA) in line with European and domestic legislation. Developers should provide information sufficient to inform this assessment. Planning permission will only be granted if, in light of the AA, it can be ascertained that the development would not adversely affect the integrity of these sites or, if there are no alternative solutions, imperative reasons of overriding public interest can be demonstrated.

In accordance with the Habitats Regulations, development proposals should follow the avoid-mitigate-compensate hierarchy. Where this cannot be achieved, development proposals will not be permitted.

Residential developments must contribute to the Essex Coast Recreational disturbance Avoidance and Mitigation Strategy 2018-2038 (RAMS) where they fall within the Zones of Influence of international designations as defined in the RAMS, in accordance with SP2.

#### Nationally Designated sites

Sites designated for their national importance to nature conservation; including Sites of Special Scientific Interest (SSSIs) and should also be protected from development which is likely to adversely affect the features for which they are designated. Where necessary, developers should therefore ensure that sufficient assessment of potential impacts to SSSIs is also submitted with any planning application.

#### Locally Designated sites

Proposals likely to have an adverse effect on a Local Wildlife Site (LWS), Local Nature Reserve (LNR) and Special Roadside Verge will not be permitted unless the benefits of the development clearly outweigh the harm to the nature conservation value of the site. If such benefits exist, the developer will be required to demonstrate that impacts will be avoided, and impacts that cannot be avoided will be mitigated on-site.

#### **Protected Species, Priority Species and Priority Habitat**

Proposals that result in a net gain in priority habitat will in principle be supported in principle, subject to other policies in this plan. Where priority habitats are likely to be adversely impacted by the proposal, the developer must demonstrate that adverse impacts will be avoided, and impacts that cannot be avoided are mitigated on-site. Where residual impacts remain, off-site compensation will be required so that there is no net loss in quantity and quality of priority habitat in Braintree District.

Where there is a confirmed presence or reasonable likelihood of protected species or priority species being present on or immediately adjacent to a development site, the developer will be required to undertake an ecological survey and will be required to demonstrate that an adequate mitigation plan is place to ensure no harm to protected species and no net loss of priority species.

#### Sites of Special Scientific Interest and Irreplaceable Habitat

Development proposals should be controlled through avoidance, on-site management and on-site mitigation. Where this cannot be achieved, development proposals will not be permitted. Proposals resulting in the loss, deterioration or fragmentation of irreplaceable habitats such as ancient woodland or veteran trees will not normally be acceptable unless the need for, and benefits of the development in that location clearly outweigh the loss.

#### All development proposals

In all cases a<sup>(MM77)</sup> precautionary approach will be taken where insufficient information is provided about avoidance, management, mitigation and compensation measures. Management, mitigation and compensation measures will be secured through planning conditions/obligations where necessary.

# Tree Protection<sup>(Will become LPP67)</sup>

The Council will consider the protection of established healthy trees which offer significant amenity value to the locality by

- Assessing the value and contribution made by trees to the Conservation Areas in which they are located when determining S211 notifications for works to trees, including their removal
- Serving Tree Preservation Orders in response to an objection to such a notification or in other circumstances as detailed below

Prominent trees which contribute to the character of the local landscape and are considered to have reasonable life expectancy will be protected by tree preservation orders particularly if they are considered to be under threat from removal.

Trees which make a significant positive contribution to the character and appearance of their surroundings will be retained unless there is a good arboricultural reason for their removal for example they are considered to be dangerous or in poor condition. Similarly alterations to trees such as pruning or crown lifting should not harm the tree or disfigure it; any tree surgery should be carried out to reflect BS3998:2010 (as superseded).

When considering the impact of development on good quality trees the Council will expect developers to follow reflect the best practice guidance set out in BS5837:2012 (as amended). The standard recommends that trees of higher quality are a material consideration in the development process.

Where trees are to be retained on new development sites there must be a suitable distance provided between the established tree and any new development to allow for its continued wellbeing and ensure it is less vulnerable to pressures from adjacent properties for its removal. Planning conditions will be applied to protect trees during development. New landscape proposals for tree planting on development sites should conform reflect to the recommendations set out in BS5837:2012 (as amendeded) and BS8545:2014 (as superseded)<sup>(MM78)</sup>.

In considering works to trees, new planting and the trees in new development schemes the Council will expect proposals to be in general conformity to and contribute to the aims of Braintree District's Tree Strategy.

# Protection, Enhancement, Management and Monitoring of Biodiversity<sup>(Will become LPP68)</sup>

Development proposals shall provide for the protection of biodiversity and the mitigation or compensation of any adverse impacts. Additionally, enhancement of biodiversity should be included in all proposals, commensurate with the scale of the development. For example, such enhancement could include watercourse improvements to benefit biodiversity and improve water quality, habitat creation, wildlife links (including as part of green or blue infrastructure) and building design which creates wildlife habitat (e.g. green roofs, bird or bat boxes as integral parts of buildings in partnership with organisations such as The Swift Conservation Group and Essex Wildlife Trust).

The Council will require development to be in compliance with and contribute positively towards delivering the aims and objectives of the Anglian River Basin Management Plan.<sup>(MM79)</sup>

Previously developed land (brownfield sites) can harbour biodiversity. The reuse of such sites must be undertaken carefully with regard to existing features of biodiversity interest. Development proposals on such sites will be expected to include measures that maintain and enhance important features and appropriately incorporate them within any development of the site.

If significant harm resulting from a development cannot be avoided (through locating on an alternative site with less harmful impacts), adequately mitigated, or as a last resort, compensated for then planning permission should be refused.

**8.16** The European Water Framework Directive imposes legal requirements to improve the water environment. All waterbodies must achieve 'good ecological status' by 2027, prevent deterioration of surface water and groundwater and seek enhancements where rivers, lakes and estuaries are not achieving good ecological status or potential. The Council supports the directive and proposals which seek to further these aims where it is possible to do so. In pursuit of this aim, proposals should seek to minimise disturbance to riverbeds.

**8.17** Proposals are encouraged to be in compliance with have regard to the Anglian River Basin Management Plan (2015), as superseeded, which addresses pressures on the water environment and whose environmental objectives are legally binding on all public bodies whose decisions affect the quality of the water environment. Development proposals with river frontages should make provision for ecological buffer strips with a view to protecting and where appropriate, enhancing water dependant habitats and species. Where development proposals will be carried out on land with a culverted watercourse, opportunities for de-culverting and restoration to an open watercourse should be sought as a means of creating blue infrastructure and enhancing the development site.<sup>(AM62)</sup>

**8.18** Opportunities to create new habitat can be explored where appropriate, including creating wetland areas which would provide people with a connection to nature, whilst helping to manage flood risk and reduce pollution. The developer must demonstrate that adverse impacts will be avoided, or impacts that cannot be avoided are mitigated on-site. If exceptionally this cannot be done, biodiversity offsetting should be provided.

**8.19** These improvements shall be sought through planning conditions and legal S106 agreements. Proposals coming forward through the Tree Strategy will be managed and monitored according to its provisions.

**8.20** To promote ecosystem resilience and enhance the ability of the ecosystem to adapt to climate change the opportunity to link isolated or fragmented pockets of habitat or add to wildlife corridors will be taken unless unpracticable.

#### Landscape Character

**8.21** The National Planning Policy Framework states that 'the planning system should contribute to and enhance the natural and local environment by protecting and enhancing valued landscapes'. High quality design can make a positive contribution to the protection and enhancement of landscape value and as such is encouraged by the Local Plan.

**8.22** The European Landscape Convention defines landscape as 'An area, as perceived by people, whose character is the result of the action and interaction of natural and/or human factors'. Landscape and townscape includes the look and form of buildings and includes heritage assets, for example, ancient field patterns and the layout of towns. Valued landscapes are those that generally offer services and benefits which can be broadly divided into three categories: (a) landscape as a resource in its own right, dealing with changes in the fabric, character, qualities and quality of the landscape and relating to factors such as, landscape typologies, distribution, rarity, character, condition and quality; (b) visual qualities and the effects these may have on aesthetic experience and visual amenity; and (c) historical and cultural qualities associated with human interaction with a particular landscape over time.

**8.23** The rural area of Braintree District consists of distinctive and attractive landscapes, an essential asset which should be protected for its own sake. It also contributes to maintaining and preserving the individual character of settlements. Landscape Character Assessment is a technique that has been developed for the systematic analysis, description and classification of the landscape. It identifies the features, or combination of elements, that contribute to the landscape, enabling the special character and qualities of the area to be understood. It also helps to develop appropriate recommendations for the future conservation and management of the landscape.

**8.24** The Braintree District Landscape Character Assessment was originally carried out in 2006 to evaluate and record the landscape quality of the District, and forms part of the Local Plan evidence base approved by the Council. The assessment resulted in the identification of three main character types within the District. A range of individual landscape character areas are identified within each of these types with their own key characteristics. These are:

- River Valley Landscapes
- Farmland Plateau Landscapes
- Wooded Farmland Landscapes

**8.25** In 2015, the Council commissioned consultants to produce an evaluation of the Landscape Capacity Analysis studies for the fringes of Braintree, Witham, Halstead, Silver End, Earls Colne, Hatfield Peverel, Coggeshall, Kelvedon and Feering and Sible Hedingham. This provides a finer grain assessment of areas identified as low and low/medium capacity to accommodate development.

This helps to determine which parts of these areas could absorb development with appropriate mitigation measures and minimal impact on the landscape. These analysis documents form part of the Local Plan evidence base.

**8.26** Every landscape character area is important although some may be more sensitive to change than others. Therefore, when considering development proposals it will be necessary to consider specific details contained in the Landscape Capacity Analysis and Landscape Character Assessment for that particular landscape character area.

#### Dedham Vale Area of Outstanding Natural Beauty

**8.27** Just outside the District, the Dedham Vale Area of Outstanding Natural Beauty (AONB) covers a 90km<sup>2</sup> area centred on the lower Stour Valley. This area benefits from the highest level of protection in relation to landscape and scenic beauty as set out in the 2012<sup>(AM1)</sup> NPPF. Legislation in Section 85 of the Countryside and Rights of Way Act 2000 requires that in exercising or performing any functions in relation to, or affecting land in an AONB, a relevant authority shall have regard to the statutory purpose for which the land is designated. In case of an AONB, this is to conserve and enhance the natural beauty of the area. The upper Stour Valley, adjoining the AONB, is partly located along the north and east boundary of Braintree District and is an important and sensitive rural landscape, recognised by the fact that it is part of the wider project area covered by the Dedham Vale AONB and Stour Valley Project. The impact of development proposals in the upper Stour Valley will be particularly carefully assessed in light of the sensitive nature of this landscape. Proposed developments here should support the wider environmental, social and economic objectives as set out in the Dedham Vale AONB and Stour Valley Management Plan, and should not prejudice the long term aim to enlarge the area included within the AONB designation.

# Landscape Character and Features<sup>(Will become LPP69)</sup>

In its decision-making on applications, the Local Planning Authority will take into account the different roles and character of the various landscape areas in the District, and recognise the intrinsic character and beauty of the countryside, in order to ensure that any development permitted is suitable for the local context. In doing so regard must be given to the hierarchy of designations as expressed in NPPF 2012 paragraph 113.

At a landscape scale, Braintree is located primarily in the South Suffolk and North Essex Clayland National Character Area and this character assessment is relevant in considering applications for development.

Proposals for new development should be informed by, and be sympathetic to, the character of the landscape as identified in the District Council's Landscape Character Assessments. Applications Proposals which may impact on the landscape such as settlement edge, countryside or large schemes<sup>(MM80)</sup> will be required to include an assessment of their impact on the landscape and should not be detrimental to the distinctive landscape features of the area such as trees, hedges, woodlands, grasslands, ponds and rivers. Development which would not successfully integrate into the local landscape will not be permitted.

Where development is proposed close to existing features, it should be designed and located to ensure that the condition and future retention/management will not be prejudiced but enhanced where appropriate.

Additional landscaping including planting of native species of trees, hedgerows and other flora may be required to maintain and enhance these features.

The restoration and enhancement of the natural environment will be encouraged through:

- Maximising opportunities for creation of new green infrastructure and networks in sites allocated for development;
- Creating green infrastructure networks to link urban areas to the countryside, and creating and enhancing the biodiversity value of wildlife corridors

Development proposals which result in harm to the setting of the AONB will not be permitted

## **Agricultural Land**

**8.28** The majority of agricultural land in Braintree District is classified as Grade 2 or 3, with 65.8% (40,243 hectares) of agricultural land classified as Grade 2, and 29.9% (18,304 hectares) as Grade 3. Grade 1, 2 and 3a agricultural land is considered to represent the best and most versatile agricultural land (note the national agricultural land classification maps do not distinguish between grade 3a and 3b agricultural land, which can only be established through more detailed survey work).

**8.29** The amount of agricultural land in the Braintree District has a significant influence on the landscape. As stated in the 2012<sup>(AM1)</sup> NPPF, the best and most versatile agricultural land can provide economic and other benefits. Where significant development of agricultural land is demonstrated to be necessary, local planning authorities should seek to use areas of poorer quality land in preference to that of a higher quality. As stated above, the majority of agricultural land in the Braintree District is considered to be the 'best and most versatile'. Whilst the Council will seek to develop poorer quality agricultural land, it is inevitable that due to the significant increased housing provision requirement, this will lead to unavoidable development on 'best and most versatile agricultural land', as there are insufficient brownfield sites to meet this demand.

**8.30** The countryside is a working and living landscape with farming, mineral extraction and other rural industries making an impact on landscape quality and the local economy. There are also opportunities for tourism, leisure and recreation activities within the countryside. A careful balance needs to be achieved between development and the protection and enhancement of the natural environment.

### **Green Buffers**

**8.31** Uncertainty over which locations may be appropriate for development has led to a need for further measures to be taken to ensure that gaps are maintained between urban areas and the surrounding villages. It is considered necessary for green buffers to be used to prevent the main towns and villages in the District coalescing with neighbouring villages. Development proposals outside of green buffers would still be considered on their merits through the presumption in favour of sustainable development and Local Plan policy.

**8.32** The green buffers are identified on the Proposals Map and are located where they would prevent the coalescence of two settlements. They are predominantly within areas of low to low medium landscape capacity, or have other constraints such as flood zones, and group TPOs etc.

**8.33** When assessing proposals for development which are not allocated within a Local or Neighbourhood Plan, it will be necessary to assess the contribution a site makes to the physical separation between settlements.

**8.34** Development proposals which would cause significant impact to the setting of towns and villages, cause coalescence, or have a significant harmful<sup>(MM81)</sup> impact on the physical separation of settlements, would not be considered to be sustainable development due to their impact on the character of those settlements.

**8.35** Green buffers are identified around Braintree, Great Notley, Witham and between Sible and Castle Hedingham, in order to prevent to coalescence with neighbouring villages.

**8.36** Further green buffers will be identified for the garden communities during the master planning process, which will be intended to protect the settings of Coggeshall, Surrex Hamlet, Feering, Bardfield Saling, Great Saling and Rayne.<sup>(AM63)</sup>

## Policy LPP 72

## Green Buffers<sup>(Will become LPP70)</sup>

The following areas are identified on the proposals map as Green Buffers;

- Land between Braintree, Rayne, Deanery Hill, Panfield, Bocking and High Garrett
- Land between Earls Colne and White Colne<sup>(MM82)</sup>
- Land between Great Notley and Black Notley
- Land between Witham, Rivenhall and Rivenhall End
- Land between Sible Hedingham and Castle Hedingham

Uses considered appropriate in green buffers include agricultural and forestry development, formal and informal recreation, footpaths and cycle ways, cemetries, the re-development of suitable brownfield sites, development which relates to an existing use, and the extension or replacement of existing homes. Proposals for strategic infrastructure within green buffers would be supported provided suitable consideration is given to their impact on the surrounding area.

Where development is necessary it will have regard to the local landscape character and be of a design, density and layout which minimises the coalescence and consolidation between built areas and preserves the setting of those areas.

An assessment of the local landscape and physical separation between settlements will be required, demonstrating that the development is to be located on an area which has the least detrimental impact to the character of the countryside and does not reduce the visually sensitive buffer between settlements or groups of houses.

Appropriate landscaping, comprising of local native species, will be required in order to enhance the countryside character of these areas, and encourage biodiversity.

## **Protected Lanes**

#### Moved from Transport & Infrastructure (MM57)

<sup>(Was 6.163)</sup> There are a number of lanes within the District, which have been identified as having a particular historic and landscape value for the character of the countryside. An assessment of Protected Lanes in the District has been produced and is available in the evidence base for the Local Plan.

<sup>(Was 6.164)</sup> Protected Lanes are often enclosed by a mix of deciduous hedges and raised verges that can be indications of great age. The Council will seek to protect and influence others to protect the features of a Protected Lane including their verges. Material increases in traffic using a protected lane due to development proposals will not be permitted.

#### **Protected Lanes**

# Policy moved from LPP46<sup>(will become LPP71)</sup>

The District Council will conserve the traditional landscape and nature conservation character of roads designated on the Proposals Map as Protected Lanes, including their verges, banks, ditches and natural features such as hedgerows, hedgerow trees<sup>(MM57)</sup> and other structural elements contributing to the historic features of the lanes.

Any proposals that would have a materially adverse impact on the physical appearance of these Protected Lanes or generate traffic of a type or amount inappropriate for the traditional landscape and nature conservation character of a protected lane, will not be permitted.

# Land, Water and Air Quality

**8.37** The existence of large historical manufacturing industries in the Braintree District has led to some degree of contamination of sites through associated industrial processes, or activities which are now defunct. Contamination of land can have adverse impacts on human health and wellbeing as well as negatively impacting on wildlife and contributing to pollution of water bodies.

**8.38** The Council wishes to encourage the use of previously developed land, sometimes known as brownfield land, and seeks to ensure appropriate uses of such sites. Where necessary, the Council wishes to secure appropriate treatment of sites affected by contamination to bring these sites back into use and remove any visual blemishes on the landscape.

**8.39** The protection of groundwater is one of the important considerations in dealing with contaminated sites. We have a duty to maintain and protect the quality and quantity of groundwater resources for current and future abstraction, for dependent ecosystems and indirect uses. The Environment Agency may object (through planning or their permitted controls) to development activities which are thought to represent a particular hazard to groundwater and therefore reference to their published guidance will be necessary when considering development on or near a site where contamination exists.

**8.40** To comply with the 2012<sup>(AM1)</sup> NPPF, all investigations of land potentially affected by contamination should be carried out in accordance with the established procedures. Where a site is affected by contamination or land stability issues, responsibility for securing safe development rests with the developer and/or landowner who are to carry out any necessary investigation, remediation and verification works.

**8.41** Government advice emphasises the need to separate potentially polluting and other land-uses to reduce conflicts. The Environment Agency has a wide range of powers and duties to control pollution using systems of consents and licenses. All new developments are required to gain prior agreement from the wastewater undertaker in order to connect to the public foul/surface water sewers. There may be separate advice to developers on means of treatment.

**8.42** Developers will be required to have regard to the Integrated Pollution Prevention and Control Regulations, which are designed to prevent, reduce and eliminate pollution at source through the prudent use of natural resources and are intended to help industrial operators move towards greater environmental sustainability.

**8.43** Developers will need to submit a noise assessment in cases where proposals could potentially cause harm to nearby residents and amenity.

**8.44** Local Authorities are responsible for Local Air Quality Management. Maintaining good air quality in the District is important in terms of its impact on the health of residents and in contributing to the reduction of greenhouse gases. Poor air quality has been identified as a significant cause of respiratory health problems and it accounts for a significant number of premature deaths each year in Britain.

**8.45** Planning policy can play an important role in the minimisation of the sources of air pollution. For example, in line with other sustainable development policies, proposed residential development is likely to be favoured where it is situated close to available public transport options and there are provisions in place to promote and increase cycling rates. This can help reduce private vehicle usage and hence minimise local emissions.

**8.46** When assessing new developments, particularly larger proposals, the Council will look positively on measures put forward such as;

- The provision and maintenance of trees to mitigate the effects of air pollution and of climate change by provision of shade and reduction in the heat island effect associated with anticipated increased temperatures<sup>(AM65)</sup>
- Design considerations to avoid traffic 'pinch points' or contribution to existing pinch points
- Avoidance of air quality concerns caused by 'canyoning' of residential streets
- Renewable energy within the development
- High quality build with particular emphasis on insulation
- Consideration for District heating schemes

Protecting and Enhancing Natural Resources, Minimising Pollution and Safeguarding from Hazards<sup>(Will become LPP72)</sup>

Proposals for all new developments should prevent unacceptable risks from all emissions and other forms of pollution (including light and noise pollution) and ensure no deterioration to either air or water quality. All applications for development where the existence of, or potential for creation of, pollution is suspected must contain sufficient information to enable the Local Planning Authority to make a full assessment of potential hazards. Development will not be permitted where, individually or cumulatively and after mitigation, there are likely to be unacceptable impacts arising from the development on;

a. The natural environment, general amenity and the tranquillity of the wider rural area

b. Health and safety of the public including existing residents, and future occupiers of all new developments

#### c. Air quality

d. Surface water and groundwater quality, groundwater source protection areas, drinking water protected zones

e. Land and soil quality and condition Odour

f. Compliance with statutory environmental quality standards

#### h. Noise

Development will be permitted when there is no unacceptable risk due to;

- Siting on known or suspected unstable land
- Siting on land which is known to be or potentially affected by contamination or where the land may have a particularly sensitive end use
- The storage or use of hazardous substances

Proposals for development on, or adjacent to land which is known to be potentially affected by contamination, or land which may have a particular sensitive end use, or involving the storage and/or use of hazardous substances, will be required to submit an appropriate assessment of the risk levels, site investigations and other relevant studies, remediation proposals and implementation schedule prior to, or as part of any planning application.

Soil quality must be protected during development to protect good quality land and to protect the ability of soil to allow water penetration by avoiding compaction.

In appropriate cases, the Local Planning Authority may impose planning conditions or, including through a legal obligation, secure mitigation measures,<sup>(MM83)</sup> remedial works and/or monitoring processes.

# **Climate Change & Energy**

#### **Climate Change**

**8.47** The best available evidence shows that we are seeing and can expect to see future changes in the global climate as a consequence of past and ongoing greenhouse gas emissions. In 2015, global temperatures rose more than one degree above pre-industrial levels, according to data from the Met Office. Temperatures are predicted to escalate in the future and it is therefore essential that in Braintree District we prepare for greater frequency of extreme weather events and plan for greater energy efficiency and generation of energy from renewable sources. There can also be economic benefits to be gained.

**8.48** The 2012<sup>(AM1)</sup> NPPF sets out that Local Planning Authorities should; 'adopt proactive strategies to mitigate and adapt to climate change, taking full account of flood risk, coastal change and water supply and demand considerations'.

**8.49** The Climate Change Act 2008 sets legally binding targets for reducing emissions by 80% from 1990 levels by 2050. Britain's Renewable Energy Strategy sets out to achieve 15% of energy to be generated from renewable energy sources by 2020.

In 2015 the UK government joined 195 others from around the world and signed the Paris Agreement. The Agreement legally ratified a commitment to prevent average global temperature increasing by no more than 1.5 °C. In addition to the global agreement. In June 2019, parliament passed legislation requiring the government to reduce the UK's net emissions of greenhouse gases by 100% relative to 1990 levels by 2050.<sup>(AM65)</sup>

**8.50** Braintree District Council signed the Nottingham Declaration in 2006 and produced the Braintree District Climate Change Strategy and Action Plan (2009). The Replacement Climate Change Strategy and Action Plan 2015 – 2018 has recently been subject to public consultation. This Strategy has a broader scope than the planning process, however one of its objectives is to use Council regulatory powers to ensure future development is sustainable and prepared for climate change.

The Council declared a climate emergency in July 2019 and is currently working on an update to its Climate Change policy.<sup>(AM66)</sup>

**8.51** The built and natural environment are critical factors in helping to adapt to climate change. Climate change mitigation means taking action to reduce the causes of climate change, primarily through reductions in greenhouse gas emissions. Designing and constructing developments that are extremely energy efficient or make the best use of renewable energy technologies are both ways of helping to mitigate and adapt to further climate change.

**8.52** To mitigate climate change, proposals should demonstrate:

- High levels of energy efficiency (Building Regulations)
- Use and promotion of sustainable forms of transport, such as using buses, cycling or walking, and reduction of car use (locating development in settlements with good levels of services)
- Recycling and waste reduction (provision of bin storage)
- Inclusion of high speed broadband to facilitate home working

**8.53** Climate change adaptation means ways that a development can be adapted to deal with the weather related consequences of climate change. Using water more efficiently, reducing overheating and controlling rainwater run-off are all examples of adapting a development to respond to changes in our climate. The plan already proposes some such strategies.

8.54 To adapt to the effects of climate change, proposals should;

- Manage and conserve water resources
- Demonstrate that flood risk from all sources has been avoided or managed
- Use Sustainable Drainage Systems (SuDS)
- Use layout, building orientation, design, and materials to ensure properties are not susceptible to overheating
- Include open space and trees/vegetation for shading and cooling, and to control surface water run-off (Green Infrastructure, Open space Strategy)
- Create a better linked habitat network by conserving, creating or enlarging existing habitats (Green Infrastructure, Open space Strategy)

**8.55** Higher temperatures can have more serious health impacts for vulnerable groups such as the old and the young. New buildings catering specifically for these age groups and other vulnerable groups should show that the need to mitigate high temperatures without sacrificing winter heat retention has been incorporated into the design of the scheme. It is recognised however, that modification of existing buildings will be limited by the existing building fabric. It is also highly desirable that higher temperatures should not lead to greater demand for energy by for example increasing the demand for air conditioning.

Applicants will be expected to submit a Sustainability Statement with their planning application to demonstrate how these principles have been embedded into the design of the development proposal and will be considered as part of the means by which climate change and mitigation is considered. This will show what and how mitigation and carbon reduction measures have been incorporated into the scheme design. The Council will produce an updated supplementary planning document which will include further guidance on the Sustainability Statement. Details can be found in the Council's Local Development Scheme.<sup>(MM84)</sup>

# Climate Change<sup>(Will become LPP73)</sup>

The Council will adopt strategies to mitigate and adapt to climate change. In addressing the move to a low carbon future for Braintree District, the Council will plan for new development in locations and ways that reduce greenhouse gas emissions.

Applicants will be expected to demonstrate that measures to lower carbon emissions, increase renewable energy provision and adapt to the expected impacts of climate change have been incorporated into their schemes, other than for very minor development. Planning permission will only be granted for proposals that demonstrate the principles of climate change mitigation and adaptation into the development. Applicants must submit a Sustainability Statement to demonstrate how these principles have been embedded into the design of the development proposal. Guidance will be made available by the Council on the contents to be included in the Sustainability Statement. The Council intends the District to meet part of its future energy needs through renewable or and low carbon energy sources and will therefore encourage and support the provision of renewable and low carbon these technologies subject to their impacts on landscape and visual amenity, residential amenities including noise, pollution, heritage assets and their settings<sup>(MMBS)</sup>, biodiversity and designated nature conservation sites, soils, and impact on the highway, being acceptable.

#### **Energy Efficiency**

8.56 Studies have shown that the thermal performance of housing stock in Britain ranks it as one of the very lowest in the European Union. Carbon emission from Britain's housing stock makes up over 25% of the country's carbon emissions. Other countries such as Germany have used Building Regulations requiring new development to achieve efficient Passive House standard to reduce utility costs. The Government follows the fabric first approach by improving energy efficiency through Part L of the Building Regulations. 15% of the country's greenhouse gas emissions come from residential sources according to the 2019 UK Greenhouse Gas Emissions: Final Figures – statistical summary.<sup>(AM67)</sup>

**8.57** The development of new buildings, extension of residential properties and the conversion of buildings are also opportunities to improve energy efficiency and lower demand for energy. Simple cost effective, efficient measures could include upgrading loft insulation, insulating cavity walls improving heating controls, installation of reflective panels behind radiators, installation of low energy lighting or upgrading heating systems. Many of these changes will either not require planning permission or be allowable without consent under permitted development rights. The siting, layout and design of development, construction methods, building fabric and materials and air tightness standards play an essential part in reducing total energy requirements by reducing energy demand. It should be recognised that making buildings airtight can have adverse consequences for wildlife for example by reducing nesting opportunities.

**8.58** It is important to support adaptations which improve the energy efficiency of historic and traditionally constructed buildings but do not not harm their built fabric, nor detract from their special character or appearance or that of their curtilage or setting. Similarly, the appearance of energy efficiency measures should not seriously harm the character or significance of any Conservation Area.

**8.59** Developers and the Local Authority shall have regard to Historic England's advice Energy Efficiency and Historic Buildings - Application of Part L of the Building Regulations to historic and traditionally constructed buildings outlines categories of buildings which are exempt from Part L (Listed Buildings, Scheduled Monuments, buildings within Conservation Areas) or where 'special considerations' apply (Locally Listed Buildings, traditionally constructed buildings or those within AONBs, registered Historic Parks and Gardens, curtilages of Scheduled Monuments).

**8.60** The Council recognises that associated increased construction costs of more efficient energy buildings have fallen significantly and therefore strongly encourages new development to exceed building regulations requirements. However, major development schemes will be encouraged to take the lead and deliver more sustainable buildings in advance of changes to building regulations.

#### Policy LPP 75

Energy Efficiency Resource Efficiency, Energy Generation and Energy Efficiency<sup>(Combine with</sup> LPP77 -Will become LPP74)

The Local Planning Authority will encourage appropriate energy conservation and efficiency measures in the design of all new development. Such measures could include site layout and building orientation, natural light and ventilation, air tightness, solar shading, reducing water consumption and increasing water recycling in order to contribute to the reduction in their total energy consumption.

Opportunities for decentralised energy networks will be encouraged and promoted where possible and where they conform to other Local Plan policies in order to reduce carbon emissions.

All new dwellings shall meet the Building Regulations optional requirement for water efficiency of 110 litres/person/day

All planning applications for new residential dwellings shall include renewable and low carbon energy technology to provide at least a 19% improvement in energy performance over the requirements of the Building Regulations (2013) unless;

(i) revised Building Regulations standards exceed this requirement, or

(ii) All new non-residential buildings with a floor area in excess of 500sqm shall achieve a minimum BREEAM rating (or its successor) of 'Very Good'.<sup>(MM86)</sup>

#### **Renewable Energy**

**8.61** The 2012<sup>(AM1)</sup> NPPF recognises that planning plays a key role in supporting the delivery of renewable and low carbon energy and associated infrastructure. This contributes to the economic, social and environmental dimensions of sustainable development.

**8.62** The increase in sources of renewable energy in the District could contribute towards diversity and security of supply, reduce demand on the national power network, address fuel poverty, support the local economy and reduce harmful emissions to the environment.

**8.63** The Council is committed to addressing the increasing social and economic concern of fuel poverty in domestic properties. In 200919, 16.513.1% of households in Braintree District were classified as being in fuel poverty, according to the Local Government Association. in certain parts of the District this figure almost reaches 30%.<sup>(AM68)</sup> This can be addressed by encouraging energy-efficiency improvements to existing development and to ensure new development meets the highest energy efficiency standards available to reduce energy consumption. It is important to recognise that small-scale housing schemes although limited, provide a valuable contribution to the overall outputs of renewable energy and to meeting energy needs locally and nationally.

**8.64** For new development, the Council's aspiration is for energy efficient development that minimises space heating requirements and primary energy demand. This works in parallel with Building Regulation targets to deliver reductions in CO2 emissions.

**8.65** The Sustainable Design and Construction Checklist will be used to support the implementation of this policy. This is required to be completed for all planning applications which require a Design and Access Statement. It should be submitted with a sustainability summary for which it provides a framework. The checklist is intended to assist developers to take account of sustainability at the design stage, to ensure environment features are an integral part of development projects. The checklist will be reviewed and updated with emerging technologies and national policy.<sup>(AM69)</sup>

**8.66** The 2012<sup>(AM1)</sup> NPPF supports the identification of opportunities for development to draw its energy from decentralised sources and for co-locating potential heat customers and suppliers. Decentralised energy can achieve greater carbon reduction and is more viable and cost-effective where connections can be made between day and night-time users, including new and existing development. This principle forms the basis of the Combined Heat and Power (CHP) concept. This combines electricity generation with heat production processes, which results in systems that achieve greater efficiency levels.

**8.67** Decentralised energy is generally expensive to retrofit and the most viable opportunities will arise from very large new developments of a scale similar to a new settlement and location of installations which generate excess heat adjacent to areas where new development would be acceptable. In these circumstances decentralised energy installations will be encouraged.

**8.68** The installation of renewable energy equipment attached to or within the curtilage of a listed building or Conservation Area may require listed building consent and/or planning permission in most cases. When considering undertaking any works to a listed building advice should be sought at the earliest opportunity.

**8.69** In addition to planning permission from the District Council for a renewable energy scheme, there may also be a need for other consents from agencies such as the Environment Agency.

Renewable energy schemes, such as solar farms and wind turbines can have significant landscape and other impacts on their surroundings. The Council will produce an updated supplementary planning document which will include guidance on location and design of such proposals to minimise such impacts, as well as a review of the district in relation to finding suitable areas for wind related development. Details can be found in the Council's Local Development Scheme.<sup>(MM87)</sup>

A forthcoming Supplementary Planning Document shall include a review of the district in order to identify an area suitable for renewable energy schemes. The document shall set out the considerations to be taken into account in designating such an area, and to be taken account when considering specific proposals.<sup>(AM70)</sup>

#### **Renewable Energy Schemes**

Proposals for renewable energy schemes will be encouraged where the benefit in terms of low carbon energy generating potential <del>does not result,</del> outweighs individually or cumulatively, in serious minor harm to or loss of;

- Natural landscape or other natural assets
- Landscape character
- Nature conservation
- Best and most versatile agricultural land
- Heritage assets, including the setting of heritage assets
- Public rights of way
- Air traffic and safety
- Ministry of Defence operations
- Watercourse engineering and hydrological impact

Renewable energy schemes should not result in pollution to air, land or water.

Renewable energy schemes will also need to demonstrate that they will not result in unacceptable impacts on residential amenity including visual impact, noise, shadow flicker, reflection, odour, fumes and traffic generation.

The development must be capable of efficient connection to existing national energy infrastructure, or it can be demonstrated that the energy generated would be used for on-site needs only. In considering planning applications, the Local Planning Authority will take into account the energy generating potential of the scheme.

Where appropriate, large scale solar farms shall be accompanied by a sequential assessment which considers alternative brownfield sites and lower quality agricultural land. Compelling justification must be provided for proposals on high quality agricultural land. Where proposals are accepted on agricultural land, they should demonstrate how the installation allows for continued agricultural use and/or enhances biodiversity around the panels.

A condition will be attached to planning permissions for energy development schemes to require the site to be decommissioned and restored when energy generation use ceases or becomes non-functioning for a period of 6 months or more. Such a scheme shall include, if appropriate, measures to restore and protect soil quality.

Where any application for wind turbine(s) is submitted, it must include a consultation exercise which demonstrates that the planning impacts identified by affected local communities have been fully addressed and therefore the proposal has their backing.

The benefits of low carbon energy generating potential should be taken into consideration as part of the assessment.<sup>(MM88)</sup>

#### Renewable energy within new developments

All planning applications shall include renewable energy technology to provide at least 20% of the projected energy requirements of major developments, and 10% of minor developments, unless viability evidence demonstrates otherwise.

Developments may consider a contribution in lieu of renewable installation to be used as renewable seedcorn funding for other community renewable energy projects.<sup>(MMBG)</sup>

# Flood Risk & Surface Water Drainage

#### Introduction

**8.70** In response to the severe floods of 2007 across England and Wales the government commissioned the Pitt Review to undertake a review of flood risk management.

**8.71** The Flood and Water Management Act 2010 established Lead Local Flood Authorities (LLFA). Essex County Council as LLFA gained responsibilities for developing, applying and monitoring flood risk management strategies including risk from surface water runoff, groundwater and ordinary watercourses. These also include encouraging integration of SuDs into proposals and acting as statutory consultee.

**8.72** The Environment Agency retains a strategic overview of flood risk management relating to main rivers and is a statutory consultee for development (other than minor development) within Floodzones 2 and 3 as well as development within the river bed or within 20m of a main river. The fluvial flood risk zones are mapped by the Agency and are presently being occasionally reviewed but the results are not yet available and the Strategic Flood Risk Assessment (SFRA) is based on the existing maps<sup>(AM71)</sup>. Developers will be expected to use the updated maps when they become available together with the up to date climate change allowances to assess flood risk which accords with the requirements of the Environment Agency and Lead Local Flood Authority.

**8.73** The 2012<sup>(AM1)</sup> NPPF requires the Plan to reduce and manage flood risk by firstly assessing that risk and applying the sequential test, to allocating or developing land to avoid locating development in areas of higher risk and where that is not possible managing and mitigating that risk taking into account the vulnerability of site users.

**8.74** Where a site proposed for development includes an area within Floodzone 2 or 3 development shall be located in accordance with the principles of the sequential test approach<sup>(AM72)</sup> within the site, namely to avoid development in the areas of higher risk and where this has not been possible to manage and mitigate that risk. Where a site borders or lies in close proximity to Zones 2 or 3 the

application will need to demonstrate that the impacts of climate change do not result in an unacceptable risk to the property and its occupants. Development classed as inappropriate according the Planning Practice Guidance will be resisted.

**8.75** Flood risk arises from a number of sources; River Flooding (fluvial), Surface Water, groundwater, sewers and where ordinary watercourses become overwhelmed. These sources have been examined in the SFRA which informs this plan. Developers should refer to the Strategic Flood Risk Assessment which preparing proposals and their approach should reflect and take into account its contents.

**8.76** Flood risk was identified in the Climate Change Risk Assessment (20<del>12</del>17<sup>(AM73)</sup>) as one of the greatest risks arising from climate change and the 2012<sup>(AM1)</sup> NPPF and Planning Practice Guidance set out to minimise risk.

**8.77** Climate change will increase peak rainfall intensity and river flow which could result in more frequent and severe flooding events. The Environment Agency published revised guidance on climate change allowances to take account of these changes in rainfall.

**8.78** The aim of the allowances is to calculate the flood risk for a use/development over its lifetime of the use as a result of climate change. Instead of a single percentage being used to denote climate change, a range of figures is used across 3 time periods up to 2115. Allowances also vary according to the severity of the climate change impact according to the vulnerability of the use.

**8.79** The modelling used in this Flood Risk Assessment for climate change are applied as a 20% do not use the new allowances sought by the Environment Agency. The Environment Agency is undertaking studies of the Blackwater, Brain and Stour. It is anticipated that they will use these studies and will take account of the new allowances however in the interim period there will be greater emphasis on site specific Flood Risk Assessments including for additional modelling scenarios to determine the future risk relating to climate change.<sup>(AM74)</sup>

**8.80** For the purposes of calculating climate change for the sequential test a conservative approach has been adopted by using the existing Zone 2 extent as a proxy for Flood zone 3a and climate change. This represents the higher central allowance. The existing Zone 2 plus 20% can be used to provide an indication for the upper end allowance. All subsequent site specific FRAs will be required to determine the appropriate climate change allowances in more detail. Thus all proposals on allocations which contain areas of Flood risk 2 and / or Flood risk 3, or whose boundaries lie adjacent or close to such a Flood risk 2 and / or Flood risk 3, or whose boundaries lie adjacent to such a Flood risk 2 and / or Flood risk 3, or whose boundaries lie adjacent or close to such a Flood risk 2 and / or Flood risk 3, or whose boundaries lie adjacent to close to such a Flood risk 2 and / or Flood risk 3, or whose boundaries lie adjacent to close to such a Flood risk 2 and / or Flood risk 3, or whose boundaries lie adjacent to close to such a Flood risk 2 and / or Flood risk 3, or whose boundaries lie adjacent to close to such a Flood risk 2 and / or Flood risk 3, or whose boundaries lie adjacent to close to such a Flood risk 2 and / or Flood risk 3, or whose boundaries lie adjacent to close to such a Flood risk 2 and / or Flood risk 3, or whose boundaries lie adjacent or close to such a Flood risk 2 and / or Flood risk 3, or whose boundaries lie adjacent or close to such a Flood risk 2 and / or Flood risk 3, or whose boundaries lie adjacent or close to such a Flood risk 2 and / or Flood risk 3, or whose boundaries lie adjacent or close to such a Flood risk 2 and / or Flood risk 3, or whose boundaries lie adjacent or close to such a Flood risk 2 and / or Flood risk 3, or whose boundaries lie adjacent or close to such a Flood risk 4 and 4 or Flood risk 3, or whose boundaries lie adjacent or close to such a Flood risk 4 and 4 or Flood risk 4 and 4 or Flood risk 4 and 4 or Flood 7 and 4 or Flood 7 and 4 or Flood 7 and 4 or Flood

**8.81** Developers are strongly advised to contact the Environment Agency at the pre-planning stage to confirm the assessment approach on a case by case basis as the climate change allowances are a guide only and can vary according to site specific factors.

**8.82** Development in areas of flood risk will be designed to minimise damage and the following should be strongly considered;

- a. In areas at risk of flooding of low depths (<0.3m), flood resistance measures can be considered such including using materials and construction with low permeability, land raising or landscaping with low bunds (only if impacts are acceptable and not increasing flood risk elsewhere). Raising thresholds/floor levels (porches with higher thresholds than main entrances) and using flood gates with waterproof seals.
- b. In areas at risk of frequent or prolonged flooding, the following flood resilience measures could be considered. Use materials with, good drying/cleaning properties, or, sacrificial materials that can easily be replaced post flood. Use plastic water resistant internal doors. Design for water to drain after flooding and access to all spaces for drying and cleaning. Raise the level of electrical wiring, appliances and utility meters. Coat walls with internal cement based renders. Ground supported floors with concrete slabs coated with impermeable membrane.
- c. In areas of fluvial flooding it is important that safe access/egress is considered. All new development in Flood Zones 2 and 3 should not adversely affect flood routing and thereby increase flood risk elsewhere. Opportunities should be sought within the site design to make space for water such as;
- Removing boundary walls or replacing with other boundary treatments such as hedges, fences (with gaps)
- Considering alternatives to solid wooden gates, or ensuring that there is a gap beneath the gates to allow the passage of floodwater
- On uneven or sloping sites consider lowering ground levels to extend the floodplain without creating ponds. The area of lowered ground must remain connected to the floodplain to allow water to flow back to river when levels recede
- Create under croft car park or consider reducing ground floor footprint and creating an open area under the building to allow flood water storage
- Where proposals entail floodable garages or outbuildings, consider designing a proportion of the external walls to be committed to free flow of floodwater

**8.83** For developments located in areas at risk of fluvial flooding, safe access/egress must be provided for new development in the order of preference mentioned in the policy. In all these cases a 'dry' access/egress is a route located above the 1% annual probability flood level (1 in 100 year) including an allowance for climate change.<sup>(AM75)</sup>

**8.84** For all developments (excluding minor developments and change of use) proposed in Floodzone 2 or 3, a Flood Warning and Evacuation Plan should be prepared.<sup>(AM75)</sup>

**8.85** The Environment Agency has a tool on their website to create a Personal Flood Plan. The plan comprises a checklist of things to do before, during and after a flood and a place to record important contact details. Where proposed development comprises of a non-residential extension <250m2 and householder developments (minor development), it is recommended that the use of this tool to create a Personal Flood Plan will be appropriate.<sup>(AM75)</sup>

Any proposed development within 8m of a main river watercourse will require an environmental permit from the Environment Agency, and any development that could impact the flow within an ordinary watercourse will require consent from Essex County Council as Lead Local Flood Authority.<sup>(AM76)</sup>

# Flooding Risk and Surface Water Drainage<sup>(Will become LPP76)</sup>

The Council will ensure that all proposals will be located to avoid the risk of flooding and wWhere development must be located in an area of higher flood risk, development it must be designed to be flood resilient and resistant and safe for its users for the lifetime of the development taking climate change and the vulnerability of the residents into account. Development will take climate change into account in accordance with the most up to date analysis of flood risk and will not increase flood risk elsewhere.

New Edevelopment shall be located on Floodz Zone 1 or areas with the lowest probability of flooding, taking climate change into account, and will not increase flood risk elsewhere. Any proposals for new development (except water compatible uses) within Flood Zones 2 and 3a will be required to provide sufficient evidence for the Council to assess whether the requirements of the sequential test and exception test have been satisfied, taking climate change into account. Where development must be located in an area of higher flood risk, it must be designed to be flood resilient and resistant and safe for its users for the lifetime of the development, taking climate change and the vulnerability of any residents into account. Inappropriate development will be steered away from flood zones and

For developments within Flood Zones 2 and 3, and for developments elsewhere involving sites of 1ha or more, development proposals must be accompanied by a site specific Flood Risk Assessment will be submitted which meet the requirements of the 2012<sup>(AM1)</sup> NPPF and Planning Practice Guidance. Flood Risk Assessments submitted must take into account an assessment of flood risk across the life of the development taking climate change into account by using the most up to date allowances available.

- Retain at least an 8m wide undeveloped buffer strip alongside Main Rivers and explore opportunities for riverside restoration. Any proposed development within 8m of a main river watercourse will require an environmental permit from the Environment Agency.
- Retain at least a 3m buffer strip on at least one side of an Ordinary watercourse. Any
  development that could impact the flow within and ordinary watercourse will require consent
  from Essex County Council (as LLFA).
- All new development within Floodzone 2 and 3 must not result in a net loss of flood storage capacity. Where possible opportunities should be sought to achieve an increase in the provision of floodplain storage.
- Ensure there is no adverse impact on the operational functions of any existing flood defence infrastructure and new development should not be positioned in areas which would be in an area of hazard should defences fail. Where the development sites will benefit from the construction of Flood Management Infrastructure such as Flood Alleviation Schemes, appropriate financial contributions will be sought.

For all developments (excluding minor developments and change of use) proposed in Flood Zone 2 or 3, a Flood Warning and Evacuation Plan should be prepared.

For developments located in areas at risk of fluvial flooding, safe access/egress must be provided for new development as follows in order of preference;

a. Safe dry route for people and vehicles

b. Safe dry route for people

c. If a. is not possible a route for people where the flood hazard is low and should not cause risk to people

d. If b. is not possible, a route for vehicles where the flood hazard permits access for emergency vehicles If a-c is not possible planning permission will not usually be granted

All new development in Flood<del>z</del> Zones 2 and 3 should not adversely affect flood routing and thereby increase flood risk elsewhere. <del>Opportunities should be sought within the site design to make a space for water.</del>

All Nnew development in Floodz Zones 2 and 3 must provide adequate flood storage and not result in a net loss of flood storage capacity. unless there is compensation on site or, rarely if not possible, off site capacity. Where possible opportunities must be sought to achieve an increase in floodplain storage.

All more Vulnerable and Highly Vulnerable development within Flood Zones 2 and 3 should set finished floor levels 300mm above the known or modelled 1 in 100 annual probability (1% AEP) flood level including an allowance for climate change.

In areas at risk of flooding of at low depths (<0.3m), flood resistance measures should be considered as part of the design and in areas at risk of frequent or prolonged flooding, flood resilience measures should also be included.

Where applicable proposals for new development should:

- Demonstrate that the Scheme does not have an adverse impact on any watercourse, floodplain or flood defence;
- Not impede access to flood defence and management facilities;
- demonstrate that the cumulative impact of development would not have a significant effect on local flood storage capacity of flood flows;
- Where appropriate opportunities may be taken to reduce wider flood risk issues by removing development from the floodplain through land swapping.
- Where applicable retain at least an 8m wide undeveloped buffer strip alongside Main Rivers, or at least a 3m buffer strip on at least one side of an Ordinary watercourse, and explore opportunities for riverside restoration.
- Ensure there is no adverse impact on the operational functions of any existing flood defence infrastructure and new development should not be positioned in areas which would be in an area of hazard should defences fail.

Where the development site would benefit from the construction of Flood Management Infrastructure such as Flood Alleviation Schemes, appropriate financial contributions will be sought.

Flood Risk Assessments submitted must take into account an assessment of flood risk across the life of the development taking climate change into account by using the most up to date allowances available.

a. Development shall not: Have an adverse impact on a watercourse, floodplain or its flood defences

b. Should not impede access to flood defence and management facilities

c. Where the cumulative impact of such developments would have a significant effect on local flood storage capacity of flood flows

d. Where appropriate opportunities may be taken to reduce wider flood risk issues by removing development from the floodplain through land swapping<sup>(MM89)</sup>

#### **Surface Water Management Plan**

**8.86** A Surface Water Management Plan (SWMP) investigates local flooding issues from a variety of sources including as a result of heavy rainfall. They consider where flood risk is considered to be most severe. SWMPs focus on areas of highest surface water flood risk identified in the Essex County Council Local Flood Risk Management Strategy. The Braintree and Witham SWMP was commissioned by Essex County Council as Lead Local Flood Authority in partnership with Braintree District Council and other risk management authorities. The provisions of the Braintree and Witham SWMP shall in general be supported unless material considerations indicate otherwise and, where of relevance, be taken into account and given great weight when determining planning applications. Proposals which undermine SWMP mitigation proposals shall in general be viewed negatively. Areas where the flood risk is considered to be most significant are identified as Critical Drainage Areas (CDAs).

# Surface Water Management Plan<sup>(Will become LPP77)</sup>

The Council will require development to be in compliance with have regard to and contribute positively towards delivering the aims and objectives of the Braintree and Witham Surface Water Management Plan as may be updated or superseded.

Developments located in Critical Drainage Areas (CDAs), Local Flood Risk Zones (LFRZs) and for redevelopments of more than one property or area greater than 0.1 hectare should seek betterment to a greenfield runoff rate.

All developments in Critical Drainage Areas (excluding minor housing extensions less than 50m<sup>2</sup>) which relate to a net increase in impermeable area are to must<sup>(MM90)</sup> include at least one 'at source' SUDs measure (e.g. water butt, permeable surface). This is to assist in reducing the peak volume of discharge from the site.

#### Sustainable Urban Drainage Systems

**8.87** 2012<sup>(AM1)</sup> NPPF paragraph 103 sets out the need for priority to be given to the use of Sustainable Drainage Systems wherever possible. The SuDs National Standards and Building Regulations Part H set out a clear hierarchy for surface water management, which states that new developments should manage surface water through SuDs, rather than connecting to the public system, and development should show that they have followed the surface water hierarchy. The Lead Local Flood Authority (LLFA), Risk Management Authorities and planners will be working together to achieve SuDs and early engagement with these bodies is key to ensuring that adequate surface water management measures are included in new developments.

**8.88** Sustainable Drainage Systems (SuDs) are designed to reduce the potential impact of surface water drainage discharges from both new and existing developments. SuDS aim to replicate natural systems of surface water runoff through collection, storage and cleaning before releasing water slowly and reducing the possible risk of flooding. Existing conventional drainage systems can bring about rapid runoff which may result in flooding, pollution and potential contamination of groundwater sources. Climate change is expected to result in more episodes of shorter rainfall duration and greater water volume for which some existing infrastructure is likely to be inadequate. Examples of the type of system that can be provided for large-scale developments are reed beds and other wetland habitats that collect, store and improve water quality along with providing a habitat for wildlife. For smaller developments SuDs might include green roofs or rainwater harvesting techniques.

**8.89** SuDs potentially have such an important influence on the layout of new development schemes that early engagement with the LLFA, Local Planning Authority and other relevant authorities are considered crucial to their success. Such contact should be commenced before a development scheme is submitted formally or informally to the Local Planning Authority. In order to assess that an acceptable drainage scheme is possible for the site all planning applications where SUDS are to

be deployed must include a SuDs checklist form. The amount and quality of detail given by the applicant must be sufficient to show that a suitable SUD system is possible or the LLFA may recommend that the scheme be refused.

**8.90** The Essex County Council SuDs Design Guide encourages the duel use of land. Whilst the counting of land for open space can sometimes be supported, not all SuDs features from useable open space for public use e.g. ditches or steep sided open water retention ponds. Where for example, such features have steep sides, or are likely to be soggy on a regular basis or for long time periods their function as public open space may be compromised. There may be instances where public use of open spaces would harm the effective functioning of the SuDs and where maintenance requirements would necessitate a lack of public access e.g. land being fenced off, it should not be classed as public open space. Where there is a clear conflict between both roles, SuDs should not be counted as open space provision.

**8.91** Development proposals will be expected to demonstrate that they comply with the Non Statutory Technical Standards for Sustainable Drainage Systems (DEFRA 2015) which sets standards for quality of the drainage systems implemented or demonstrate why this is not practicable. These standards relate to;

- Capability of the drainage system to cope with flood events
- Discharge of water from the drainage system to a water body
- Discharge rates from greenfield and brownfield development sites
- Peak run off flow control
- Volume control
- Robustness of the drainage structure and that of adjacent structures/infrastructure
- Maintenance considerations
- Construction and accidental damage

**8.92** Applicants will be expected to design SuD systems which reflect the guidance produced by Essex County Council in accordance with the Flood and Water Management Act 2010, as well as other relevant national and technical guidance.

**8.93** SuDs design quality will be expected to reflect conform with the up to date standards encompassed by the relevant BRE, CIRIA Essex SuDs Design Guide and Non Statutory Technical Standards for Sustainable Drainage Systems to the satisfaction of the Lead Local Flood Authority where practicable.<sup>(MM91)</sup>

SuDS techniques based on infiltration of surface water into the ground may not be appropriate, in accordance with Environment Agency policy on the protection of groundwater, for: (i) sites within Groundwater Source Protection Zones, which aim to protect groundwater from pollutants: (ii) sites with known pollutants/contamination or where historical usage indicates the potential presence of pollutants/contamination: (iii) sites where the depth to the water table is shallow and there is the risk of harm to an aquifer used for drinking water supplies.<sup>(AMT7)</sup>

The Environment Agency's Source Protection Zone maps should be checked to ensure there is no risk to groundwater quality and before infiltration to groundwater is permitted there should be some level of treatment before surface water is infiltrated. A risk assessment should be undertaken when using Infiltration components in areas of contaminated land.<sup>(AM77)</sup>

The Braintree and Witham Surface Water Management Plan (SWMP) is a framework to help understand the causes of surface water flooding and agree a preferred strategy for the management of surface water flood risk in Braintree and Witham. In this context surface water flooding describes flooding from sewers, drains, groundwater, and runoff from land, ordinary watercourses and ditches that occurs as a result of heavy rainfall. The SWMP identifies areas and properties currently at risk of internal flooding in a 1:100-year event. It outlines the residential and non-residential, and infrastructure currently at risk of surface water, ground water and ordinary watercourse flooding in the SWMP area.<sup>(AM77)</sup>

# Sustainable Urban Drainage Systems<sup>(Will become LPP78)</sup>

All new development of 10 dwellings or more and major commercial development, car parks and hard standings will incorporate Sustainable Drainage Systems (SuDs) appropriate to the nature of the site. Such systems shall provide optimum water runoff rates and volumes taking into account relevant local or national standards and the impact of the Water Framework Directive on flood risk issues, unless it can be clearly demonstrated that they are impracticable.

SuDs design quality will be expected to reflect conform with the up-to-date standards encompassed in the relevant BRE, CIRIA standards, Essex County Council SuDs Design Guide (as updated) and Non-Statutory Technical Standards for Sustainable Drainage Systems, to the satisfaction of the Lead Local Flood Authority, where practical.

Large development areas with a number of new allocations will be required to develop a strategy for providing a joint SuDs scheme.

Surface water should be managed as close to its source as possible and on the surface where practicable to do so. Measures such as rain water recycling, green roofs, water butts and permeable surfaces will be encouraged incorporating measures to prevent pollution where appropriate.

Opportunities shall be taken to integrate sustainable drainage within the development, creating amenity and enhancing biodiversity.

Only where there is a significant risk of pollution to the water environment, inappropriate soil conditions and/or engineering difficulties, should alternative methods of drainage be considered.-It will be necessary to demonstrate why it is not achievable. If alternative methods are to be considered, adequate assessment and justification should be provided and consideration should still be given to pre and post runoff rates.

SuDS design should be an integral part of the design layout and clear details of proposed SuDS together with how they will be managed and maintained will be required as part of any planning application. Only proposals which clearly demonstrate that a satisfactory SuDs layout with appropriate maintenance is possible, or compelling justification as to why SuDs should not be incorporated into a scheme, or are unviable, are likely to be successful. Contributions in the form of commuted sums may be sought in legal agreements to ensure that the drainage systems can be adequately maintained into the future. The SuD system should be designed to ensure that the maintenance and operation requirements are economically proportionate.

The dual use of land for Sustainable Urban Drainage and Open Space can be supported where neither use is compromised by the other. It may be supported in circumstances where land is safely usable by the public as open space, and where use as open space does not compromise the efficient and effective functioning of the SuDs in the short or longer term.

- It may be supported in circumstances where land is safely usable by the public as open space.
- Where use as open space does not compromise the efficient and effective functioning of the SuDs in the short or longer term.<sup>(MM92)</sup>

# **External Lighting**

**8.94** Although artificial lighting can be essential for reasons of safety, security and some leisure activities, insensitive lighting can cause an intrusive source of pollution. Glare and insensitive lighting can have serious implications for motorists who may become distracted or blinded by glaring lights spilling out on to a road network. This artificial light pollution can also impact on the character of rural and tranquil areas at night, settings of listed buildings and other heritage assets and also cause a negative impact upon biodiversity. Artificial lighting can also harm local character by introducing a suburban feel into rural areas. In addition to these particular problems, obtrusive light represents a waste of energy, money and resources.

**8.95** While the Council recognises these environmental problems associated with artificial lighting, it also appreciates the importance of reducing crime, improving some aspects of road safety and providing leisure opportunities. Therefore, this section does not seek to prevent lighting as part of a new development but to ensure that lighting should be carefully directed and sensitively designed so as to reduce obtrusiveness, and that appropriateness will be evaluated on a case-by-case basis. This direction is in line with the 2012<sup>(AM1)</sup> NPPF, which identifies the need to minimise the impact of light pollution.

**8.96** Lighting proposals that neighbour or are close enough to significantly affect areas of nature conservation importance, e.g. Sites of Special Scientific Interest, Local Nature Reserves and Local Wildlife Sites, will only be permitted in exceptional circumstances. External artificial lighting can have severe implications for the natural diurnal rhythms of a range of animals and plants. Therefore sites which are deemed important in terms of their suitability for wildlife must not be negatively affected in any way by artificial lighting.

**8.97** The Supplementary Planning Document produced by Braintree District Council, External Artificial Lighting (2009), supports the implementation of the accompanying policy.

# External Lighting(Will become LPP79)

Proposals for external lighting within the development proposals and standalone lighting schemes, will be permitted where all the following criteria are met;

a. The lighting is designed as an integral element of the development and shall be capable of adoption by the Highway Authority when it is on the public highway

b. Low energy lighting is used in conjunction with features such as movement sensors, daylight sensors and time controls and hours of illumination shall be controlled

c. The alignment of lamps and provision of shielding minimises spillage, glare and glow, including into the night sky

d. The lighting intensity is no greater than necessary to provide adequate illumination

e. There is no loss of privacy or amenity to nearby residential properties and no danger to pedestrians and road users

f. There is no harm to biodiversity, natural ecosystems, intrinsically dark landscapes and/or heritage assets

Consideration should be given to time management and limiting the hours of use for external lighting of all the development.<sup>(MM93)</sup>

**Delivery & Implementation** 

# 9 Delivery & Implementation

**9.1** The 2012<sup>(AM1)</sup> NPPF requires Local Planning Authorities to work with other authorities to assess the quality and capacity for a range of infrastructure requirements including but not limited to for<sup>(MM94)</sup> transport, water supply, wastewater and its treatment, energy, telecommunications, utilities, waste,health, social care, education, flood risk and coastal change management, and its ability to meet forecast demands as well as taking into account the need for strategic infrastructure including nationally significant infrastructure proposals within their areas. Braintree District Council will work with key infrastructure providers to ensure that the necessary infrastructure is available as and when it is required, in order to support growth within the District, and that development is not unduly delayed by the slow delivery of that infrastructure.

In considering the potential requirements from development on ECC services and infrastructure reference should be made to the ECC Developers' Guide to Infrastructure Contributions.<sup>(AM78)</sup>

# Infrastructure Delivery and Impact Mitigation<sup>(Will become LPP80)</sup>

Permission will only be granted if it can be demonstrated that there is sufficient appropriate infrastructure capacity to support the development or that such capacity will be delivered by the proposal. It must further be demonstrated that such capacity as is required will prove sustainable over time both in physical and financial terms.

Where a development proposal requires additional infrastructure capacity, to be deemed acceptable, mitigation measures must be agreed with the Council and the appropriate infrastructure provider. Such measures may include (not exclusively);

- Financial contributions towards new or expanded facilities and the maintenance thereof
- On-site construction of new provision
- Off-site capacity improvement works and/or
- The provision of land

Developers and land owners must work positively with the Council, neighbouring authorities and other infrastructure providers throughout the planning process to ensure that the cumulative impact of development is considered and then mitigated, at the appropriate time, in line with their published policies and guidance.

The Council will consider introducing a Community Infrastructure Levy (CIL)and will implement such for areas and/or development types where a viable charging schedule would best mitigate the impacts of growth. Section 106 will remain the appropriate mechanism for securing land and works along with financial contributions where a sum for the necessary infrastructure is not secured via CIL.

For the purposes of this policy the widest reasonable definition of infrastructure and infrastructure providers will be applied. Exemplar types of infrastructure are provided in the glossary appended to this plan.

Exceptions to this policy will only be considered whereby;

- It is proven that the benefit of the development proceeding without full mitigation outweighs the collective harm
- A fully transparent open book viability assessment has proven that full mitigation cannot be afforded, allowing only for the minimum level of developer profit and land owner receipt necessary for the development to proceed
- Full and thorough investigation has been undertaken to find innovative solutions to issues and all possible steps have been taken to minimise the residual level of unmitigated impacts and obligations are entered into by the developer that provide for appropriate additional mitigation in the event that viability improves prior to completion of the development.

Full and thorough investigation has been undertaken to find innovative solutions to issues and all possible steps have been taken to minimise the residual level of unmitigated impacts and obligations are entered into by the developer that provide for appropriate additional mitigation in the event that viability improves prior to completion of the development.<sup>(MM95)</sup>

**9.2** These matters will be monitored by each authority as part of its usual activities leading to the production of an annual monitoring report. They will, however, report separately on progress towards achievement of strategic targets included in the above policies and particularly progress on delivery of strategic growth locations with cross-boundary implications. The monitoring against the BDC policies are set out in the table below.

Policy	Indicator	Target	Contingency and Implementation	Data Source
LPP2 – Location of Employment Land	Development of land for industry and offices	To deliver the development of between 20 and 43.3 hectares of employment land 32.4 hectares of industrial land and 19.5 hectares of office land, including: • A 10 hectare employment policy area as an extension to Springwood Drive Braintree An 18.5 hectare Innovation and Enterprise Business Park at East Link 120, Great Notley • A 6.8 hectare extension to Eastways Industrial Estate Witham <sup>(MMS6)</sup> • A major business park on the West Braintree Garden Community A major business park on the Marks Tey Garden Community	Additional land could be allocated for employment development if required to ensure an available supply.	BDC Monitoring
LPP3 – Employment Policy Areas	Retention of land for business uses within defined Employment Policy Areas	To retain land in defined Employment Policy Areas within B1/B2/B8 Business Use; the uses identified in paragraphs A-D of that policy repair of vehicles and vehicle parts, services specifically provided for	Proactively manage the planning application process, land allocations	BDC Monitoring

Policy	Indicator	Target	Contingency and Implementation	Data Source
		the benefit of businesses or workers based on the employment area, or waste management facilities as appropriate <sup>(MM97)</sup>		
LPP6 – Business Parks	Retention of land for Use Class B1 business uses	No other uses should be permitted unless they are both essential and ancillary to the main use of any unit and do not occupy more than 5% of the floorspace of the main unit	Proactively manage the planning application process, land allocations	BDC monitoring
LPP8 – Rural Enterprise	Change of use of rural employment buildings to residential	Other than where Permitted Development applies, such change of use should not be permitted where there are strong economic reasons to retain the building in employment uses		BDC Monitoring
LPP10 - Retailing and Regeneration	Net change in retail floorspace for the District as a whole and for the three main towns	For the District as a whole over the period 2015-2033: an additional 8966 sq m convenience floorspace 15,869 sq m comparison floorspace 8,304 sq m food and beverage floorspace	Additional sites could be allocated if required to meet the retail needs	BDC Monitoring

Policy	Indicator	Target	Contingency and Implementation	Data Source
LPP10 - Retailing and Regeneration	Regeneration of town centre sites	<ul> <li>Regeneration of town centre sites:</li> <li>Braintree: Land to the east of the Town Hall Centre Witham: at Newlands</li> <li>Witham: at Newlands</li> <li>Shopping Centre and adjoining land,</li> <li>Halstead Land at Kings Road, The Centre, Weavers Court and East of the High Street</li> </ul>	Proactively manage the planning application process, land allocations	BDC Monitoring
LPP10 - Retailing and Regeneration	Retail Impact Assessments	To safeguard the viability and vitality of the town and local centres	Proactively manage the planning application process by reviewing Impact Assessments for proposed retail developments above the floorspace threshold defined in the policy	Impact Assessments required from applicants
LPP11 – Primary Shopping Areas	The proportion of units in a primary street frontage which are A1 uses, and the protection of continuous A1 primary retail frontage	Change of use or new development should not result in less than 75% of units in a primary street frontage being A1 uses, and should not break a continuous A1 primary retail frontage	Proactively manage the planning application process	BDC monitoring
LPP17 – Housing Provision and Delivery	The supply of new homes and the supply of sites available for future development	The delivery of a minimum of 14,320 new homes between 2013-2033	Proactively manage the planning application	BDC annual monitoring of residential

Policy	Indicator	Target	Contingency and Implementation	Data Source
			process, land allocations and monitoring and review of supply throughout the Plan Period	development and land supply
LPP18 - Strategic Growth Location - Land East of Great Notley, South of Braintree	Delivery of development services and facilities	The delivery of up to 1750 new homes, of a mixed size and type; affordable housing; appropriate employment uses; primary and secondary education facilities; community facilities including a contribution to or <del>location for</del> provision of NHS <sup>(MM88)</sup> facilities; a village centre with local retail and food outlets; public open space and informal and formal recreation; a gypsy and traveller site	The delivery of facilities shall coincide with the completion of different phases of development to ensure local services are in place when they are needed	BDC development monitoring and monitoring of Section 106 Agreements
LPP19 - Strategic Growth Location - Land East of Broad Road, Braintree	Delivery of development services and facilities	The delivery of up to 1,000 new homes, of a mixed size and type; affordable housing; employment development; a new primary school; local retail facilities and contributions to other community facilities including local health facilities; public open space and informal and formal recreation including improvements to the River Walk to the south of the site and pedestrian and cycle way links	The delivery of facilities shall coincide with the completion of different phases of development to ensure local services are in place when they are needed	BDC development monitoring and monitoring of Section 106 Agreements

Policy	Indicator	Target	Contingency and Implementation	Data Source
		to the town centre; a gypsy and traveller site		
LPP20 - Strategic Growth Location - Former Towerlands Park Site	Delivery of development services and facilities	The delivery of up to 600 575 <sup>(MM99)</sup> new homes, of a mixed size and type; affordable housing; a new primary school; local retail facilities; community facilities including contributions to local NHS facilities; public open space and informal and formal recreation including landscaping to the rural edge	The delivery of facilities shall coincide with the completion of different phases of development to ensure local services are in place when they are needed	BDC development monitoring and monitoring of Section 106 Agreements
LPP21 - Strategic Growth Location - North West Braintree	Delivery of development, services and facilities	The delivery of up to <del>600</del> <b>825</b> new homes of a mixed size and type appropriate to the area, affordable housing, 10 ha of employment land, land for a new primary school, and contributions to existing education facilities early years and childcare facilities, contributions for healthcare, local centre including retail uses, contribution to other community facilities, public open space, formal and informal recreation, community sports facilities and health care, public rights of way, a spine road connecting Springwood Drive to Panfield Lane.	The delivery of facilities shall coincide with the completion of different phases of development to ensure local services are in place when they are needed	BDC development monitoring and monitoring of Section 106 Agreements

Policy	Indicator	Target	Contingency and Implementation	Data Source
LPP22 - Strategic Growth Location - Land at Feering	Delivery of development services and facilities	The delivery of up to 750 new homes, of a mixed size and type; affordable housing; appropriate employment uses to support the new community; a new primary school or community centre; community facilities including a contribution to, or <del>location for, new provision</del> of infrastructure for <sup>MM101</sup> NHS facilities; public open space and informal and formal recreation including a new country park to the south of the A12; cycle and pedestrian links between the development and traveller site	The delivery of facilities shall coincide with the completion of different phases of development to ensure local services are in place when they are needed	BDC development monitoring and monitoring of Section 106 Agreements
LPP23 - Strategic Growth Location - Wood End Farm, Witham	Delivery of development services and facilities	The delivery of up to 450 400 <sup>mmtocl</sup> new homes, of a mixed size and type; affordable housing; a site for, or contributions to, a new primary school and contributions to early years and secondary education; years and secondary education; tortributions to other community facilities including health provision as required by the NHS; informal and formal open space, play space and allotments; an appropriate countryside edge to the	The delivery of facilities shall coincide with the completion of different phases of development to ensure local services are in place when they are needed	BDC development monitoring and monitoring of Section 106 Agreements

Policy	Indicator	Target	Contingency and Implementation	Data Source
		development and buffering to the railway line		
LPP26 - Gypsy and Traveller and Travelling Showpersons Accommodation	The delivery of <del>30</del> 26 <sup>0001030</sup> pitches for Gypsy and Travellers and 6 Travelling Showpersons pitch	To deliver a range of specialist housing suitable for the population of the District	Bring forward the delivery of sites as part of strategic growth locations	BDC monitoring
LPP29 – Newlands Precinct	Regeneration of Newlands Precinct and adjoining land	To deliver the regeneration of Newlands precinct to provide retail, residential, and are refurbished precinct.	Proactively manage the planning application process, land allocations	BDC Monitoring
LPP30 – Rickstones Neighbourhood Centre	Regeneration of Rickstones Neighbourhood Centre	To deliver the regeneration of Rickstones Neighbourhood Centre to provide retail and residential.	Proactively manage the planning application process, land allocations	BDC Monitoring
LPP33 - Affordable Housing	The delivery of affordable housing as part of development sites	The target for the proportion of sites, according to the size and location of sites, is detailed in the policy	Pro-actively manage the planning application process.	BDC development monitoring and monitoring of Section 106 Agreements
LPP34 - Affordable Housing in Rural Areas	The delivery of affordable housing as part of exception sites	Affordable housing to meet local need	Rural exception sites could be specifically allocated	BDC development monitoring
LPP35 - Specialist Housing	The delivery of specialist housing for those who need it	To deliver a range of specialist housing suitable for the population of the District	Additional sites for specialist-only housing could be allocated	BDC development monitoring

Policy	Indicator	Target	Contingency and Implementation	Data Source
LPP48 - New Road Infrastructure	The delivery of a series of new road infrastructure projects	To ensure suitable access and road infrastructure across the District	Working with the Highways Authority and landowners to bring forward schemes	BDC/ECC monitoring
LPP49 - Broadband	Availability of high-speed broadband in the District	To ensure suitable broadband access across the District.	Work with suppliers to bring forward the roll-out of high speed broadband	Superfast Essex monitoring
LPP53 - Provision of Open Space, Sport and Recreation	Availability of appropriate levels of open space for the District	To be outlined in a SPD.	Work with landowners to bring sites forward for new recreation space	BDC Monitoring
RLPP60 - Heritage Assets and their Settings	Number of heritage assets in the district.	To ensure that the most appropriate use of heritage assets to ensure its future is secured.	Work with landowners and developers to insure the most appropriate approach to the preservation of heritage assets.	BDC Monitoring
RLP61 - Demolition of Listed Buildings or Structures	The policy ensuring that heritage assets are only lost under the most exceptional circumstances.	To protect and preserve heritage assets for future generations.	Work with landowners and developers to insure the most appropriate approach to the preservation of heritage assets.	BDC Monitoring
LPP70 - Protection, Enhancement, Management and	Amount of land identified as Local Wildlife Site, SSSI or	To protect existing levels of biodiversity, and to increase areas of protection.	Working with landowners and developers to identify	BDC monitoring

Policy	Indicator	Target	Contingency and Implementation	Data Source
Monitoring of Biodiversity	protected by other designations		suitable areas for protection.	
LPP73 Protecting and Enhancing Natural Resources, Minimising Pollution and Safeguarding from Hazards	Safeguarding the natural environment	Reduce the risk of water pollution to the environment	Proactively manage the planning application process with the Environment Agency	Monitor Planning Applications where refusal recommended by the Environment Agency
LPP73 Protecting and Enhancing Natural Resources, Minimising Pollution and Safeguarding from Hazards	Safeguarding the natural environment	To reduce the risk of flooding	Proactively manage the planning application process with the Environment Agency and LLFA	Monitor Planning Applications where refusal recommended by the Lead Local Flooding Authority
LPP73 Protecting and Enhancing Natural Resources, Minimising Pollution and Safeguarding from Hazards	Safeguarding from hazards	Knowledge of where hazardous substances are stored	Proactively manage the planning application process.	<ol> <li>Monitor Planning Applications for Hazardous Substance consent</li> </ol>

**Monitoring Framework** 

### Glossary

# Glossary

Initials	What they stand for
ADMP	Braintree District Pre-Submission Site Allocations and Development Management Plan including further proposed amendments
AMR	Annual Monitoring Report
AONB	Area of Outstanding Natural Beauty
BDC	Braintree District Council
BRE	Building Research Establishment
BREEAM	Building Research Establishment Environmental Assessment Method
СНР	Combined Heat and Power
CDA	Critical Drainage Area
CIL	Community Infrastructure Levy
CIRIA	CIRIA is a member-based UK research and information organisation dedicated to improvement in all aspects of the construction industry
DPD	Development Plan Document
Dws	Dwellings
DEFRA	Department for Environment, Food & Rural Affairs
EA	Environment Agency
ECC	Essex County Council
EIA	Equalities Impact Assessment
ELR	Employment Land Review
FTTP	Fibre to the Premises (broadband)
На	Hectare
HCA	Homes and Community Agency
HGV	Heavy Goods Vehicle
JSNA	Joint Strategic Needs Assessment
KSV	Key Service Villages

Initials	What they stand for
LAA	Local Area Agreement
LCA	Landscape Character Assessment
LDF	Local Development Framework
LLFA	Lead Local Flood Authority
LFRZs	Local Flood Risk Zones
LNR	Local Nature Reserve
LSP	Local Strategic Partnership
LTP	Local Transport Plan
LWS	Local Wildlife Site
NGA	Next Generation Access
NPPF	National Planning Policy Framework
NPPG	National Planning Policy Guidance
OAHN	Objective Assessment of Housing Need
ONS	Office of National Statistics
PCT	Mid-Essex Primary Care Trust
SANG	Sustainable Accessible Natural Greenspace
SCI	Statement of Community Involvement
SA/SEA	Sustainability Appraisal/Strategic Environmental Assessment
SFRA	Strategic Flood Risk Assessment
SHMA	Strategic Housing Market Assessment
SHLAA	Strategic Housing Land Availability Assessment
SSSI	Site of Special Scientific Interest
SAB	SUDS Approval Body
SuDS	Sustainable Urban Drainage Systems
SWMP	Surface Water Management Plan

Explanation of some of the terms used in this document

Term Used	Explanation
Abstraction	Taking from; an example in planning terms is water abstraction.
Affordable Housing	Includes social rented, affordable rented and intermediate housing provided to eligible households whose needs are not met by the market. Affordable housing should meet the needs of eligible households including availability at a cost low enough for them to afford, determined with regard to local incomes and local house prices.
Air Quality Management Areas	Areas designated by local authorities because they are not likely to achieve national air quality objectives by the relevant deadlines.
Airtightness	Airtightness is the fundamental building property that impacts infiltration (the uncontrolled inward leakage of outdoor air through cracks, interstices or other unintentional openings of a building, caused by pressure effects of the wind and/or stack effect).
Allocation	The specific identification of an area of land for a particular use or to protect an area from unsuitable re-development.
Annual Monitoring Report/Authorities Monitoring Report (AMR)	Sets out the principal characteristics of the District, assesses progress in preparing Local Development Documents and monitors progress in housing, employment and other development.
Ancient Woodland	An area that has been wooded continuously since at least 1600 AD.
Area of Outstanding Natural Beauty (AONB)	Areas of high scenic quality that have statutory protection in order to conserve and enhance the natural beauty of their landscapes. It is a statutory designation which can be exercised by Natural England previously under the 1949 National Parks and Access to the Countryside Act and more recently the Countryside Rights of Way Act 2000.
Archaeological interest	There will be archaeological interest in a heritage asset if it holds, or potentially may hold, evidence of past human activity worthy of expert investigation at some point. Heritage assets with archaeological interest are the primary source of evidence about the substance and evolution of places and of the people and cultures that made them.
Avoidance	Action taken to avoid a possible impact by either re-locating the works to an area that will not have an impact or timing them to avoid the impact i.e. outside of the bird breeding season, amphibian mating season etc.
Best and most versatile agricultural land	This is land in grades 1, 2 and 3a of the Agricultural Land Classification.

Term Used	Explanation
Biodiversity	The wealth of wildlife or variety of life on earth. It includes all living organisms (plants and animals) and collections of species that form different natural habitats.
Biodiversity Offsetting	A standardised system - using conservation credits - to measures residual impacts of development and compensate by providing new wildlife habitat off-site.
Bridleway	A bridle path or bridleway is a path, trail or a thoroughfare that is used by people riding on horses.
Broadband (Superfast)	Superfast broadband is currently defined as speeds of 24Mbps or more, however Broadband Delivery UK (BDUK) are currently updating the definition as speeds of 30Mbps or more.
Broadband (Ultrafast)	Ultrafast is defined, depending on the supplier, as delivering between 300Mbps and 1,000Mbps. Achieving these speeds would require FTTP.
Broadband (FTTP)	Fibre to the Premises. Use of fibre optic cabling instead of copper is required to recieve Ultrafast broadband internet speeds.
Brownfield site	Land that has been previously developed, usually but not always within the existing built-up area of a town or village (This excludes agricultural or forestry buildings and residential gardens which are categorised as greenfield).
Canyoning	Stagnation of air between tall buildings.
Climate Change	Climate Change is a large-scale, long-term shift in the planet's weather patterns or average temperatures.
Climate change adaptation	Adjustments to natural or human systems in response to actual or expected climatic factors or their effects, including from changes in rainfall and rising temperatures, which moderate harm or exploit beneficial opportunities.
Climate change mitigation	Action to reduce the impact of human activity on the climate system, primarily through reducing greenhouse gas emissions.
Conservation Area	An area designated for special protection under the Planning (Listed Buildings and Conservation Areas) Act 1990, for which it is considered desirable to preserve and/or enhance an historic interest and/or a special architectural character. Such areas have restrictions over works which can be done to buildings or trees.

Term Used	Explanation
Community Right to Build Order	An Order made by the local planning authority (under the Town and Country Planning Act 1990) that grants planning permission for a site-specific development proposal or classes of development.
Commuted Sums	Commuted sums are monies received from the developers of new residential dwellings within the District and are held specifically for the enhancement of open spaces and village halls within the area of the development.
Community Infrastructure Levy (CIL)	A mechanism by which charging authorities can set a standard charge on specified development in their area to pay for the new infrastructure required to support growth.
Comparison goods	Goods which are purchased less frequently such as white goods (TVs, fridges etc.) and clothing.
Compensation	Measures provided to offset residual adverse impacts that remain after the application of mitigation. This can be the provision of an area of like-for-like habitat directly or providing financial contributions to achieve it.
Conservation (for heritage policy)	The process of maintaining and managing change to a heritage asset in a way that sustains and, where appropriate, enhances its significance.
Convenience Goods	Day-to-day goods which are purchased regularly such as food.
Core Strategy	The overarching planning policy document in the Local Development Framework, which sets out the broad planning strategy for the District.
Countryside	The area outside defined development boundaries.
Critical Drainage Areas (CDA)	A discrete geographical area (usually a hydrological catchment) where multiple or interlinked sources of flood risk cause flooding during a severe rainfall event thereby affecting people, property or local infrastructure. The CDA comprises the upstream contributing catchment, the influencing drainage catchments, surface water catchments and, where appropriate, a downstream area if this can have influence on CDA.
Curtilage	The area, usually enclosed, encompassing the grounds and buildings immediately surrounding a home that is used in the daily activities of domestic life.
Cyclepath	Either a mandatory or an advisory route along which bicycles may travel, either segregated from pedestrians or as shared users.
Dark Sky Movement	The Dark-Sky Movement is a campaign to reduce light pollution. The advantages of reducing light pollution include an increased number of stars

Term Used	Explanation
	visible at night, reducing the effects of unnatural lighting on the environment and cutting down on energy usage.
Decentralised Energy Networks	Decentralised Energy Networks can refer to local generation of energy through renewable resources such as solar and wind energy. It can also relate to combined heat and power systems connected to district heating networks.
Design and Access Statement	A statement which would normally accompany a planning application for certain types of development, to illustrate the process that has led to the formulation of the development proposal and to explain and justify the design and access arrangements in a structured way.
Development	'Means the carrying out of building, engineering, mining or other operation in, on, over or under land, or the making of any material change in the use of any building or other land.' (Section 55, Town & Country Planning Act 1990)
Development Boundary	The designated boundary surrounding a built-up area within which there is a presumption in favour of development subject to the detailed policies in the plan.
District Centre	A centre which serves a wider area than a local centre.
District Heating and Cooling	District Heating and Cooling (also known as heat networks) is a system for distributing heat generated in a centralised location for residential and commercial heating requirements such as space heating and water heating.
Educational Infrastructure	Pre-school education and childcare, primary and secondary schools and post-sixteen and adult life-long learning facilities.
Enabling Development	Development which would be unacceptable in planning terms but for the fact that it would bring heritage benefits sufficient to justify it being carried out and which could not otherwise be achieved.
Equality Impact Assessment (EQIA)	Assessment required when reviewing or developing new policies, strategies and functions to determine if there is any adverse impact, illegal discrimination or any unmet need or requirements.
Employment Land Review	A technical study prepared for the Council which looked at the future needs for employment land and where it should be located.
Employment Site	Land developed, or to be developed, for the provision of workplaces.
Exception Site	Sites for affordable housing on land where development would not normally be allowed - hence they are "exceptions" to policy.

Term Used	Explanation
Essex Biodiversity Action Plan	A biodiversity action plan (BAP) is an internationally recognised programme addressing threatened species and habitats and is designed to protect and restore biological systems.
Essex Design Guide	First published in 1973 the Design Guide sets the standard for best practice for the design and layout of residential developments. The guide was updated in 1997 and 2005.
Farm Diversification	On farm development which supplements ongoing agricultural activity either by adding value to existing operation, or introducing new income streams, which remain under the same management control as the main farm enterprise.
Flood Plain/ Flood Zone	A floodplain is the area that would naturally be affected by flooding if a river rises above its banks. The Environment Agency <i>Flood Map for Planning (rivers and the sea)</i> identifies areas that could be affected by flooding if there were no flood defences and the the chance of a flood happening each year.
Flood Resilience	Buildings that are designed and constructed to reduce the impact of flood water entering the building so that no permanent damage is caused, structural integrity is maintained and drying and cleaning is easier.
Flood Resistance	Flood-resistant construction can prevent entry of water or minimise the amount that may enter a building where there is short duration flooding outside with water depths of 0.6 metres or less.
Flora and Fauna	Flora is plant life and fauna refers to animals.
Formal Recreation	Recreational activities which use or require dedicated or purpose-built facilities, either in public or private ownership, for example, sports pitches, swimming pools, playing fields, tennis courts, bowling greens.
Geodiversity	The variety of geological environments, phenomena and processes that make those landscapes, rocks, minerals, fossils and soils which provide the framework for life on earth.
Green Infrastructure	Green infrastructure is a network of multi-functional green space, urban and rural, which is capable of delivering a wide range of environmental and quality of life benefits for local communities. Green infrastructure includes parks, open spaces, playing fields, woodlands, street trees, allotments and private gardens.

Term Used	Explanation
Greenfield Site	Land which has not been developed before, usually but not always agricultural or natural land. Sites may also be considered greenfield if they have been unused for a period of time and the previous use has "returned to nature". Agricultural and forestry buildings and residential gardens are also categorised as greenfield.
Gypsies and Travellers	As defined in Planning Policy for Traveller Sites (August 2015)
Habitat Regulations Assessment (HRA)	The Habitat Regulation Assessment forms part of the Local Plan evidence base. The Habitat Regulation Assessment is a statutory requirement under the Conservation (Natural Habitats) (Amendment) (England and Wales) Regulations 2006. An HRA is required for a plan or project which, either alone or in combination with other plans or projects is likely to have a significant effect on the integrity of a European site (one that forms part of the Natura 2000 (N2K) network), plus Ramsar sites (collectively 'international sites').
Hamlet	A small village which does not have a development boundary.
Heritage Asset	Heritage Assets include Listed Buildings, Scheduled Ancient Monuments and Historic Parks and Gardens.
Highway Authority (The)	The authority with responsibility for highways matters this is Essex County Council for local roads and Highways England National Highways <sup>(MM2)</sup> for strategic roads.
Highways England National Highways <sup>(MM2)</sup> (formerly Highways England and before that the Highways Agency)	National body with authority over the trunk road network; operates, maintains and improves England's motorways and major A roads. In the District those roads are the A120 and A12.
Housing Density	The number of dwellings proposed to be accommodated on a set unit of land. Urban areas tend to have higher densities than rural areas.
Housing Supply	The amount of housing (new dwellings) the local authority will supply over the plan period. This is split into a 15-year housing supply and a shorter term 5-year housing supply. The 5-year supply has to be reviewed annually and include an additional 5% buffer.
Impact Assessment	An assessment required to demonstrate what impact a proposed retail development may have on any particular town, district or local centre. Different assessment thresholds apply.
Important Hedgerow	A hedgerow meeting the criteria set out in the Hedgerow Regulations 1997.

Term Used	Explanation
Informal Recreation	Recreational activities which do not make use of or require dedicated or purpose-built facilities, either in public or private ownership. Informal recreation land would include trails and walks.
Infrastructure	Infrastructure means any structure, building, system facility and/or provision required by an area for its social and/or economic function and/or well-being including.
Inset Map	A map showing an area around a particular town or village within the District. The areas defined by the inset are shown on the proposals map.
Irreplaceable Habitats	Habitats which it is not possible to re-create, due to their age and/or condition and/or composition. Included Ancient Woodland and Veteran Trees in Essex.
Key Service Villages	The largest villages in the District that have a good range of day to day facilities and act as a service centre for other smaller villages.
Landscape Character Assessment	Carried out in 2006 the LCA analyses, describes and classifies the landscape areas in the District. The District is divided into three different types of landscape being, River Valley, Farmland Plateau and Wooded Farmland.
Legally Protected Species	Those species protected under: The Protection of Badgers Act 1992 (as amended), the Wildlife and Countryside Act 1981 (as amended) or the Conservation of Habitats and Species Regulations 2010 (as amended).
Listed Building	A building listed by the Secretary of State for Culture, Media and Sport as being of special architectural or historic interest.
Living Landscape	Landscape-scale areas of the countryside, such as river valleys, estuaries, forested ridges, and grass and heath mosaics, which form ecological networks. The networks allow wildlife to move through them and increase their resilience to threats such as climate change, floods drought, sea -level rise and development pressure. There are 80 Living Landscapes within Essex.
Local Centres	Local Centres are listed in the document. They typically contain a small supermarket, shops, sub-post office etc. Other facilities could include takeaways and launderettes. In rural areas key service villages may perform the role of a local centre.
Local Community Facilities	Facilities which provide for the health and wellbeing, social, educational, spiritual, recreational, leisure and cultural needs of the community. <sup>(AM79)</sup>

Term Used	Explanation
Local Nature Reserves (LNR)	Habitat recognised under the National Parks and Access to the Countryside Act 1949 as an ecosystem of flora and/or fauna considered by the Local Authority to be of significant County or District-wide value and interest to merit its conservation and management for public enjoyment.
Local Wildlife Sites (LoWS)	Semi-natural habitats identified by Essex Wildlife Trust as important for the conservation of wildlife.
Main Towns	The main urban centres in the District. They are Braintree, Witham and Halstead.
Main Town Centre Uses	Retail development (including warehouse clubs and factory outlet centres); leisure, entertainment facilities the more intensive sport and recreation uses (including cinemas, restaurants, drive-through restaurants, bars and pubs, night-clubs, casinos, health and fitness centres, indoor bowling centres, and bingo halls); offices; and arts, culture and tourism development (including theatres, museums, galleries and concert halls, hotels and conference facilities).
Major proposal	A major development proposal as defined by Article 8(7) of The Town and Country Planning (General Development Procedure) Order 1995.
Market Position Statement	A statement outlining current provision or availability of a specific service (i.e. availability of care home spaces).
Mitigation	Action taken to reduce the severity of adverse impacts. Mitigation can include minimising impacts by limiting the degree of magnitude of an action, or rectifying impacts by restoring, rehabilitating, or repairing the affected environment or reducing or eliminating impacts over time.
'Mixed use' sites	Land developed to consist of a combination and integration of uses including residential, employment and community.
National Planning Policy Framework (2012 <sup>(AM1)</sup> NPPF)	Sets out Government's planning policies for England and how these are expected to be applied.
National Planning Policy Guidance (NPPG)	Supports the 2012 <sup>(AM1)</sup> NPPF; the guidance is published online and regularly updated.
Obesogenic Environment	An environment that promotes gaining weight and one that is not conducive to weight loss. An environment that helps, or contributes to, obesity.
Original Dwelling	The extent of a dwelling house as originally built, or its extent as it was on the 1 <sup>st</sup> July 1948.

Term Used	Explanation
Permeable Surface	Permeable surfaces consist of a variety of types of pavement, pavers and other devices that provide stormwater infiltration while serving as a structural surface.
Permitted Development Rights	The level of development that can take place before planning permission is required, as stated in The Town and Country Planning (General Permitted Development) Order 1995.
Planning Obligation/Section 106 Agreement	A legally binding settlement between a local planning authority and any person interested in land within the area of the local authority, in which development is restricted; specified operations, activities or uses required; or a financial contribution to be made.
Primary Shopping Areas	Area within a town centre consisting of primary and secondary frontages and is used as the basis for applying the sequential test for food (Convenience) retail proposals.
Priority Species and Habitat	Species and Habitats of Principle Importance included in the England Biodiversity List published by the Secretary of State under section 41 of the Natural Environment and Rural Communities Act 2006.
Primary and Secondary Retail Frontage	Primary frontages are likely to include a high proportion of retail uses which may include food, drinks, clothing and household goods. Secondary frontages provide greater opportunities for a diversity of uses such as restaurants, cinemas and business.
Proposals Map	The detailed plan on an Ordnance Survey base showing development boundaries and site allocations across the whole of the District.
Protected Lane	Lanes identified as being of special historic or landscape value in the countryside.
Ramsar sites	Wetlands of international importance, designated under the 1971 Ramsar Convention.
Red Data List	List of Threatened Species (also known as the IUCN Red List or Red Data List), founded in 1964, is the world's most comprehensive inventory of the global conservation status of biological species.
Registered Parks & Gardens of Special Historic Interest	Sites included in the Register of Parks and Gardens of Special Historic Interest compiled and maintained by English Heritage England <sup>(AMBO)</sup> , that make a significant contribution to the diversity of the local and/or national landscape and/or which are or particular historical importance.
Retail Hierarchy	Requirement of the 2012 <sup>(AM1)</sup> NPPF for Local Authorities to define a hierarchy of retail development for the District. This is defined in policy LPP10.

Term Used	Explanation
Risk Assessment	A systematic process of evaluating the potential risks that may be involved in a projected activity or undertaking.
Run Off Rates	The rate at which water will leave a given area.
Rural Worker	Person currently employed by or retired from agricultural employment.
Scheduled Ancient Monument (SAM)	A building or structure considered by the Secretary of State to be of national importance and given legal protection under the Ancient Monuments and Archaeological Areas Act 1979.
Sequential Test (Retail)	A test required to demonstrate that no other sites are available in a more sequential preferable location.
Sites of Special Scientific Interest (SSSI)	Land notified under the Wildlife and Countryside Act 1981 as an ecosystem of flora and/or fauna considered by Natural England to be of significant national value and interest to merit its conservation and management.
Solar Shading	System which controls the amount of heat and light admitted to a building, permitting users to control heat gains from the sun.
Specialist Housing	Accommodation which is specifically designed and built to meet the needs of the elderly, young or vulnerable adults and may include elements of care and support for people living there.
Special Policy Area (SPA)	Parcels of land for which specific development objectives exist. These may relate to the density, nature and/or use of the land.
Special Areas of Conservation (SAC)	Areas given special protection under the European Union's Habitats Directive, which is transposed into UK law by the Conservation of Habitats and Species Regulations 2010.
Special Protection Areas	Areas which have been identified as being of international importance for the breeding, feeding, wintering or the migration of rare and vulnerable species of birds found within European Union countries. They are European designated sites, classified under the Birds Directive.
Statement of Community Involvement (SCI)	A document which sets out how the Council intends to involve the whole community in decisions on both planning policies and planning applications.
Strategic Housing Land Availability Assessment (SHLAA)	A technical study which identifies sites with development potential for housing and assesses their developability, deliverability and capacity.
Strategic Housing Market Assessment (SHMA)	A technical study prepared for the Council which assesses the overall state of the housing market and advises on future housing policies used to inform the Council's Housing Strategy.

Term Used	Explanation
Structural Landscaping	The treatment of land, usually by including substantial tree and shrub planting, to enhance visual amenity and integrity with surrounding landscape features.
Sui Generis	Certain uses which do not fall within any use classes, such as theatres, hostels, scrap yards, nightclubs, launderette among others.
Surface Water Management Plan (SWMP)	Plan produced by the Lead Local Flood Authority (LLFA) that outlines the preferred surface water management strategy in a given location. These plans focus on areas of highest surface water flood risk and consider flooding from sewers, drains, groundwater and runoff from land, small water courses and ditches that occurs as a result of heavy rainfall.
SUDS	A sustainable drainage system is designed to reduce the potential impact of new and existing developments with respect to surface water drainage discharges.
Supplementary Planning Documents (SPD)	These documents are supplementary to the Development Plan and are used to provide additional detail as deemed necessary.
Sustainability Appraisal and Strategic Environmental Assessment (SA/SEA)	Assessments required by European and national law into how the plan will impact on the District's environment in the long term and contribute towards sustainable development.
Sustainable development	Defined within the National Planning Policy Framework (2012).
Swale	A swale is a low tract of land, especially one that is moist or marshy. The term can refer to a natural landscape feature or a human-created one.
Town Centres	The area defined on the proposals map which contains the majority of town centre uses. It is used as the basis for applying the sequential test for comparison goods.
Transport Assessment	An assessment of the likely transport impact a development may have.
Travel Plan	A plan demonstrating how a development would encourage its users to use more sustainable methods of transport to access a development.
Tree Preservation Order	Provides protection to individual trees, groups of trees or woodland by prohibiting topping, lopping or felling except by the consent of the Local Planning Authority.

Term Used	Explanation
Urban Capacity Study	A technical study prepared for the Council that assesses the potential for building more dwellings in the existing built up parts of the District, usually the main towns and large villages.
Use Class Order	Different uses are given a classification as defined by The Town and Country Planning (Use Classes) Order 1987 (As amended). For example an A1 use refers to retail and a C3 use would refer to a residential use.
Water Course	A brook, stream, or artificially constructed water channel.
Water Framework Directive	The Water Framework Directive (Directive 2000/60/EC of the European Parliament and of the Council of 23 October 2000 establishing a framework for community action in the field of water policy) is a European Union directive which commits European Union member states to achieve good qualitative and quantitative status of all water bodies (including marine waters up to one nautical mile from shore) by 2015.
Veteran tree	A tree which, because of its great age, size or condition is of exceptional value to wildlife, in the landscape, or culturally.
Visually Important Space	Open space which is considered to make a significant contribution to the visual character of an area.

Appendix 1 Housing Trajectory

## **Appendix 1 Housing Trajectory**

Explanatory note to Appendix 1, housing trajectory

The sites shown in blue type are sites which are additional to the housing trajectory set out in the 2017 Submission Draft Plan

The red type indicates amended information, compared to 2017, on sites that were included in the 2017 Submission Draft Plan.

The information set out in the 2021 trajectory takes into account planning permissions granted, Resolutions to Grant permission, and information recorded on dwelling commencements and completions up to 31 March 2021.<sup>(MM104)</sup>

Loca Planning Application Reference         OS Grid Ref         OS Grid Ref         Disk Northing         Parish         Ward         Name and address of site         Actual 2017/18         Actual 2019/20         2021/22         2022/23         2023/24         2024/25         2025/26         2025/27         2027/28         2028/27         2027/28         2028/27         2027/28         2028/27         2028	0 2030/31 0 0 0 0 0 0 0 0 0 0 0 0 0 0 0	31 2031/32 0 0 0 0 0 0 0 0 0 0 0 0 0	2 2032/33 0 0 0 0 0	Total Identified Supply 2017-2033 4 1 1 1	Notes
reference         Leasing         Norming         Image: Concepted         Image: Conconcepted         Image: Conconcen         Image	0 0 0 0 0 0 0 0 0 0 0 0	0 0 0 0	0 0	2017-2033	Completed 1 year earlier than forecast Demolition, replacement with 2 new homes, post Plan submission windfall Post Plan submission windfall. Construction started 15.01.2019,
11/1728 14/0777         576058         22399         Completed         Braintree         Bocking Blackwater         The Kings Head In 52 Bradford Street         4         0	0 0 0 0 0 0 0 0 0 0 0 0	0 0 0 0	0 0	4 1 1 1	Demolition, replacement with 2 new homes, post Plan submission windfall Post Plan submission windfall. Construction started 15.01.2019,
11/1728 14/0777         576058         223990         Completed Braintree         Bocking Blackwater         The Kings Head In 52 Bradford Street         4         0        0	0 0 0 0 0 0 0 0 0 0 0 0	0 0 0 0	0 0	4 1 1 1	Demolition, replacement with 2 new homes, post Plan submission windfall Post Plan submission windfall. Construction started 15.01.2019,
11/122 14/0777         57605         22390         Completed Braintree         Bocking Blackwater         The Kings Head In 52 Bradford Street         4         0	0 0 0 0 0 0 0 0 0 0 0 0	0 0 0 0	0 0	4 1 1 1	Demolition, replacement with 2 new homes, post Plan submission windfall Post Plan submission windfall. Construction started 15.01.2019,
Instant         Order         Data of the lattice         Description         Order         Order <tho< td=""><td>0 0 0 0 0 0 0 0 0</td><td>0 0 0 0</td><td>0 0</td><td>1 1 1</td><td>windfall Post Plan submission windfall. Construction started 15.01.2019,</td></tho<>	0 0 0 0 0 0 0 0 0	0 0 0 0	0 0	1 1 1	windfall Post Plan submission windfall. Construction started 15.01.2019,
Index action         Forme         Completed         Braintree         Booking Blackwater         275 Coggeshall Road         1         0        0         0         0	0 0 0 0 0 0	0 0 0	, ,	1 1	
BOB20H         14/116 17/0528         576993         223922         Completed         Braintree         Bocking Blackwater         former Garage site at Falkland Court/Land north of Edinburgh Gardens         14         0	0 0 0 0 0	0	, ,	1	
BOBZOH         IA/TH'S 17/522         S7895         22322         Completed         Bailinge         Booking Blackwater         north of Edinburgh Gardens         IA         0        0         0         0<	0 0 0 0	0	0		Erection of side extension to form separate dwelling; completed a year before forecast
BOB239         16/0315         576609         223374         Completed         Braintree         Bocking Blackwater         157 Coggeshall Road and land to rear (Ushers Meadow)         0         12         0 <t< td=""><td>0 0 0</td><td></td><td>_</td><td>14</td><td>Completed 1 year earlier than forecast</td></t<>	0 0 0		_	14	Completed 1 year earlier than forecast
Index         Integration         Integrate         Integration         I	<b>0</b> 0	0	0	12	Completed Aug 2018, was forecast 2017/18.
Beauting and the second barries         Beauting Gradens         Construction         Beauting Gradens         Construction         Construction <td><b>0</b> 0</td> <td>0</td> <td>0</td> <td></td> <td></td>	<b>0</b> 0	0	0		
BOB 38H         15/0903         57591         22387         Completed         Braintree         Bocking Blackwater         Former Health Clinic site Coggeshall Road         0         14         0	0	0	0	1	Post Plan submission windfall
17/0145 18/0280         57539         223292         Completed         Braintree         Bocking Blackwater         St Lawrence Surgery 4 Bocking End         0         0         5         0         <	0	0	0	14	
14/1624         576333         224616         Completed         Braintree         Bocking North         Land adj 15 Highfield Close         2         0	0	0	0	4	New permission added 1 flat, increasing capacity from 4 to 5
15/1241 575440 224496 Completed Braintree Bocking North Land adjacent 20 Kings Road 2 0 0 0 0 0 0 0 0 0 0 0 0 0 0 0 0 0 0	0	0	0	1 2	Completed 1 year later than forecast
15/0153 575859 225327 Completed Braintree Bocking North Builders vard. Land east of Church Lane 1 0 0 0 0 0 0 0 0 0 0 0 0 0 0 0 0 0 0	0	0	0	2	
16/0040 576876 225250 Completed Braintree Bocking North 9 Thistley Green Road 1 0 0 0 0 0 0 0 0 0 0 0 0 0 0 0 0 0 0	0	v	0	1	Redevelopment of dwelling, demolition took place earlier
14/1151         575852         224720         Completed         Braintree         Bocking North         101 Church Lane         0         1         0	0	0	0	1	Completed 1 year later than forecast Specialist housing, supported housing for people with learning disabilities, 8
16/2140       576826       225262       Completed       Braintree       Bocking North       Evegate, and stables r/o Evegate, 1 Thistley Green Rd/Broad Rd       0       8       0	0	0	0	8	separate flats and 2 bungalows, all with own bathrooms, kitchens, etc.; loss of
Index         State         State <th< td=""><td>0</td><td></td><td>0</td><td>1</td><td>2 dwellings, net gain 8</td></th<>	0		0	1	2 dwellings, net gain 8
17/2098         575745         225051         Completed         Braintree         Bocking North         Land adj 155 Church Lane         0         1         0 <th< td=""><td>0</td><td>0</td><td>0</td><td>1</td><td>Post Plan submission windfall Barn conversion; completed 1 year later than forecast</td></th<>	0	0	0	1	Post Plan submission windfall Barn conversion; completed 1 year later than forecast
15/0011 577300 226572 Completed Braintree Bocking North Land between 90 and 92 High Garrett 1 3 1 3 0 0 0 0 0 0 0 0 0 0 0 0 0	0	0	0	8	Plots 1-6 under construction
OS/130         226/2         Completed         Diameter         Docking Notifier         (Polhawn Close)         1         3         1         3         0	0	0	0	1	
19/00320/FUL 20/00160/DAC					
20/00418/DAC 577712 226549 Completed Braintree Bocking North Trotters Rest Sunnyfields Road 0 0 0 4 0 0 0 0 0 0 0 0 0 0 0 0 0 0 0	0	0	0	4	
20/00728/DAC 20/01417/VAR					
15/1430 575576 223355 Completed Braintree Bocking South Land at 18 Panfield Lane 1 0 0 0 0 0 0 0 0 0 0 0 0 0 0 0 0 0 0	0	0	0	1	
16/1771         575141         223108         Completed         Baraintree         Bocking South         William House Old St Michaels Drive         4         0 <td>0</td> <td>0</td> <td>0</td> <td>4</td> <td>Erection of 8 dwellings, net supply 7</td>	0	0	0	4	Erection of 8 dwellings, net supply 7
16/1669 575339 223346 Completed Braintree Bocking South 54 Sunnyside 1 0 0 0 0 0 0 0 0 0 0 0 0 0 0 0 0 0 0	0	0	0	1	Completed 1 year earlier than forecast
17/0164       575306       224266       Completed       Braintree       Bocking South       262 Panfield Lane       1       0	-		0	5	Post Plan submission windfall
17/2223/FUL 575406 223650 Completed Braintree Bocking South Land at Spalding Close 0 0 -28 34 0 0 0 0 0 0 0 0 0 0 0 0 0 0 0 0 0 0	0	0	0	6	Post Plan submission windfall. Demolition of 17 permanent homes,
					removal of 11 temporary homes, and erection of 34 new homes Post Plan submission windfall. Change of use from consulting room
19/1603/FUL 575287 22353 Completed Braintree Bocking South 80 and 80A Panfield Lane 0 0 0 0 0 0 0 0 0 0 0 0 0 0 0 0 0 0 0	0	0	0	0	(D1 use, 80 Panfield Lane) and C3 (80A Panfield Lane) to 1 dwelling; nil
19/976/FUL 20/0881/DAC 575989 223755 Completed Braintree Bocking South Gospel Hall 17 Bradford Street 0 0 0 0 1 0 0 0 0 0 0 0 0 0 0 0 0 0 0	0	0	0	4	net change
	-		-	1	Post Plan submission windfall. Change of use church hall to dwelling
15/1530 5/5912 22280 Completed Braintree Beckers Green The Old Police Station Fairfield Road 7 0 0 0 0 0 0 0 0 0 0 0 0 0 0 0 0 0 0	0	0	0	7	Conversion of former police station
14/1607       575753       222817       Completed       Braintree       Braintree Central & Beckers Green       Land At Units 6A And 6B New Mills Silks Way       5       0 <td>0</td> <td>0</td> <td>0</td> <td>5</td> <td>Conversion of 2 office units</td>	0	0	0	5	Conversion of 2 office units
15/0872       577350       222303       Completed       Braintree       Braintree Central & Beckers Green       Garage block off Mersea Way, Chelmer Road       12       0	0	0	0	12	
17/0202 577156 223419 Completed Braintree Braintree Central & 370 Cognecibal Poad	0	0	0	-1	Conversion from 2 flats to 1 house, took place a year earlier than forecast
BRC76 15/1596 576216 222788 Completed Braintree Braintree Central & Crossman House Station Anornach 21 0 0 0 0 0 0 0 0 0 0 0 0 0 0 0 0 0 0	0	0	0	21	Affordable housing scheme
Browner Crossman House Station Approach 21 0 0 0 0 0 0 0 0 0 0 0 0 0 0 0 0 0 0			-		
14/1009 5/58/4 222/21 Completed Braintree Beckers Green Street 3 0 0 0 0 0 0 0 0 0 0 0 0 0 0 0 0 0 0	0	0	0	3	
16/1048       575785       223079       Completed       Braintree       Braintree Central & Beckers Green       Upper floor of Hill House and 23 Market       2       0	0	0	0	2	Post Plan submission windfall
17/1491       575803       223080       Completed       Braintree       Braintree Central & Beckers Green       First floor 13a Market Place       1       0 </td <td>0</td> <td>0</td> <td>0</td> <td>1</td> <td>Post Plan submission windfall</td>	0	0	0	1	Post Plan submission windfall
16/1704         576137         222808         Completed         Braintree         Braintree Central & Beckers Green         Land rear of 164-180 South Street         0         6         0	0	0	0	6	Completed 1 year earlier than forecast
15/0670 575962 223240 Completed Braintree Braintree Braintree Central & Walter Muir Memorial Hall 96 Cogneschall Road 0 4 0 0 0 0 0 0 0 0 0 0 0 0 0 0 0 0 0	0	0	0	4	Completed 1 year later than forecast
	-		-		
16/0468 5/6998 222850 Completed Braintree Beckers Green Snerbrook Clockhouse Way 0 1 0 0 0 0 0 0 0 0 0 0 0 0 0 0 0 0 0	0	0	0	Ĩ	Redevelopment of garage site
1/1/20/COPA 5/53% 223024 Completed Braintree Beckers Green Prist noor onces /1a high street 0 1 0 0 0 0 0 0 0 0 0 0 0 0 0 0 0 0 0	0	0	0	1	Conversion of offices, completed 1 year earlier than forecast
15/1522       575590       222998       Completed       Braintree       Braintree Central & Beckers Green       1st and 2nd floor 100-102 High Street       0       2       0	0	0	0	2	Flats above restaurant, completed 1 year later than forecast
17/1763/FUL         576080         222821         Completed         Braintree         Braintree Central & Beckers Green         The Mulberries South Street         0         2         0	0	0	0	2	Conversion of wardens flat/office space to 3 sheltered flats, net gain 2; Post Plan submission windfall
16/1/52 18/00086/EUI 575564 222000 Completed Braintree Braintree Central & 81.83 High Street 0 0 0 10 0 0 0 0 0 0 0 0 0 0 0 0 0 0 0	0	0	0	10	Post Plan submission windfall Conversion from former PH
Beckers Green Be	0		0		
1//01894/FUL 5/6401 223025 Completed Braintree Beckers Green Baverstocks Manor Place Albert Road 0 0 5 0 0 0 0 0 0 0 0 0 0 0 0 0 0 0 0		0	-	5	Post Plan submission windfall. Change of use from offices to 5 flats
1//0500 583/// 230500 Completed Braintree Beckers Gm 5 Clockhouse Way 0 0 0 1 0 0 0 0 0 0 0 0 0 0 0 0 0 0 0	0	0	0	1	Post Plan submission windfall. Conversion 1 dwelling to 2 flats
18/0581 20/00602/FUL       575785       222867       Completed       Braintree       Braintree Central & Beckers Grn       Pound End Mill South Street       0       0       0       8       0	0	0	0	8	Post Plan submission windfall. Conversion from warehouse/storage use. Completed July 2020
17/1353     576794     223268     Completed     Braintree     Braintree     49 Cressing Road     0     0     0     2     0     0     0     0     0     0     0     0	0	0	0	2	Post Plan submission windfall. Redevelopment of outbuildings.
18/1272/COUPA 576557 223003 Completed Braintree Braintree Central & Unit 6 The Marce Fast Street 0 0 0 0 8 0 0 0 0 0 0 0 0 0 0 0 0 0 0	0	0	0	8	Completed July 2020 Post Plan submission windfall. Change of use from office; construction
19/2241/DAC Beckers Gm	-			-	started 1.5.2019 Post Plan submission windfall. Change of use from takeaway to 1 X
18/01468/FUL     575743     222802     Completed     Braintree     Braintree     Braintree Central of Beckers Grn     Wok around the Clock New Mills Silks Way     0     0     0     2     0	0	0	U	2	1bed and 1 X 2bed flats

Local Plan Site Allocation reference	Planning Application reference	OS Grid Ref Easting	OS Grid Ref Northing	Planr Stat		Parish	Ward	Name and address of site	Actual 2017/18	Actual 2018/19	Actual 2019/20	Actual 2020/21	2021/22	2022/23	2023/24	2024/25	2025/26	2026/27	2027/28	2028/29	2029/30	2030/31	2031/32	2032/33	Total Identified Supply 2017-2033	Notes
	I		1	1			Designation of Countral A	Timb accord and all Concerns Using Chating			1		1		r	1	1	1	1		<u>г</u>			1	1	1
BRC 77H	18/1432/FUL	576248	222801	Compl	eted	Braintree	Braintree Central & Beckers Grn	Timber yard east of Crossman House Station Approach	0	0	0	14	0	0	0	0	0	0	0	0	0	0	0	0	14	
	18/1985/FUL	575895	222789	Comp	eted	Braintree	Braintree Central & Beckers Grn	82 South Street	0	0	0	1	0	0	0	0	0	0	0	0	0	0	0	0	1	Post Plan submission windfall. Conversion 1 dwelling to 2, bet gain +1
	19/0839/FUL 19/02208/DAC	575632	223192	Comp		Braintree	Braintree Central & Beckers Grn	First floor store at 5 Rayne Road	0	0	0	2	0	0	0	0	0	0	0	0	0	0	0	0	2	Post Plan submission windfall. Site work started Nov 2020, completed March 2021
	14/00607 16/00445	576254 576221		Comp Comp		Braintree Braintree	Braintree South Braintree South	16 Strawberry Close Land Between 48 And 50 Goldingham Drive	1 2	0	0	0	0	0	0	0	0	0	0	0	0	0	0	0	1 2	Conversion of 1 dwelling into 2 dwellings Completed 1 year earlier than forecast
	15/00972	575931 575780	222043	Comp	leted	Braintree	Braintree South	Former Depot Challis Lane Extension adj former Rifleman PH Rifle Hill	5 0	0	0	0	0	0	0	0	0	0	0	0	0	0	0	0	5	Completed 1 year earlier than forecast
	16/01836 18/01035/FUL	575780 575780				Braintree Braintree	Braintree South Braintree South	The Rifleman Rifle Hill	0	1	0	0	0	0	0	0	0	0	0	0	0	0	0	0	1	Post Plan submission windfall.
	15/01321 15/00505	575954 575508	222644 222575	Compl		Braintree Braintree	Braintree South Braintree West	Riverside site St John's Avenue Land adj 34 Godlings Way	0	0	48	0	0	0	0	0	0	0	0	0	0	0	0	0	48	
	18/1714/FUL	575836	222373	Comp		Braintree	Braintree West	Caretakers house John Ray Infants School	0	0	0	-1	0	0	0	0	0	0	0	0	0	0	0	0	-1	Post Plan submission windfall loss. Change of use to children's day
BRC 82	12/1344	575495	222838	Compl	eted	Braintree	Braintree West	Notley Road Old Shell Court Blandford House site 7 London Road	0	0	0	10	0	0	0	0	0	0	0	0	0	0	0	0	10	nursery, loss taken place Conversion completed December 2020. 4new build dwellings completed earlier. At Submission of Plan stage the site was part completed and was forecast for completion 2017/18; site subsequently sold to new developer following death of owner
	19/1073/FUL	574468	222948	Comp	eted	Braintree	Braintree West	305 Rayne Road	0	0	0	-1	0	0	0	0	0	0	0	0	0	0	0	0	-1	Post Plan submission windfall loss. Change of use to children's home
	02/2109	574851		Compl		Braintree	Braintree West	24 Maple Avenue	0	0	0	1	0	0	0	0	0	0	0	0	0	0	0	0	1	C2 use 3 bedrooms for children plus 2 staff rooms; Was forecast for completion 2019/20
	13/00036	567839	241052	Comp		Steeple	Bumpstead	Land adj Broadgate House 15 Church Street	0	1	0	0	0	0	0	0	0	0	0	0	0	0	0	0	1	Completed 1 year later than forecast
	18/2029/FUL	569402	244186	Comp		Bumpstead Sturmer	Bumpstead	Part garden 11 Crunch Croft	0	0	0	1	0	0	0	0	0	0	0	0	0	0	0	0	1	Post Plan submission windfall.
	20/00328/VAR 10/1248	569578	244008	Compl		Sturmer	Bumpstead	Wheelchase, formerly the site of The Spinning Wheel Rowley Hill	0	2	0	7	0	0	0	0	0	0	0	0	0	0	0	0	9	Forecast was 2, 2, 2, 3. Site sold to new developer. Revised plans agreed. Development completed earlier than shown but completions not reported in system.; so completion of site actually took place ahead of SDLP forecast.
	17/1187	580525	223033	Comp	eted	Bradwell	Coggeshall	Land adj 2 Forge Crescent	0	0	0	1	0	0	0	0	0	0	0	0	0	0	0	0	1	Post Plan submission windfall. Part garden.
	17/1294 19/01975/FUL	581793	222225	Compl		Bradwell	Coggeshall	Bradwell Hall Farm Barn C The Tithe Barn	0	0	0	1	0	0	0	0	0	0	0	0	0	0	0	0	1	ž
	18/0123/COUPA	581793	222225	Compl		Bradwell	Coggeshall	Church Road Bradwell Hall Farm Barn A Church Road	0	1	0	0	0	0	0	0	0	0	0	0	0	0	0	0	1	Post Plan submission windfall.
	18/111/FUL 17/1660	581908	225073	Compl		Bradwell	Coggeshall	Barns at Woodhouse, Compasses Road	0	0	0	2	0	0	0	0	0	0	0	0	0	0	0	0	2	Barns conversion; completed 1 April 2020
	13/00635	586377		Comp	eted	Coggeshall	Coggeshall	Pattiswick 44 Colchester Road	0	1	0	0	0	0	0	0	0	0	0	0	0	0	0	0	1	Completion was 1 year later than forecast
	11/00243	584976	221036	Comp		Coggeshall	Coggeshall	Scrips Farm Bungalow Cuthedge Lane	1	0	0	0	0	0	0	0	0	0	0	0	0	0	0	0	1	
	15/01575	578633	223917	Comp	leted	Stisted	Coggeshall	Jenkins Farm Barns Kings Lane	0	0	3	0	0	0	0	0	0	0	0	0	0	0	0	0	3	Post Plan submission windfall. Developer Nevill Developments,
COGG 181	17/2190 18/1673	584908 585754	<b>223426</b> 223387	Compl		Coggeshall Coggeshall	Coggeshall Coggeshall	Land east of Tilkey Road Turner Mews Land between A120 and Tey	<b>0</b>	1	<b>3</b>	1 9	<b>0</b>	<b>0</b>	<b>0</b> 0	<b>0</b>	<b>0</b> 0	0	<b>0</b>	<b>0</b>	0	<b>0</b> 0	<b>0</b>	<b>0</b>	5	completed August 2020. Erection of 3 bungalows and 2 X 2-storey dwellings Completed January 2021
								Road	-	-	-	5	-	-	-			-	-				-	-		Actually completed 2 years ago but completion not in Building Control records
	15/0605	585665	222693	Compl	eted	Coggeshall	Coggeshall	Stable block at The Mount 71 East Street	0	0	0	1	0	0	0	0	0	0	0	0	0	0	0	0	1	self build/custom build project
	14/01170	578701	229239	Comp	leted	Gosfield	Gosfield & Greenstead Green	Glen Cottage Park Lane	0	0	0	0	0	0	0	0	0	0	0	0	0	0	0	0	0	Redevelopment of dwelling; nil net gain
	16/00721 16/01421	578593	229402	Comp	leted	Gosfield	Gosfield & Greenstead Green	Land between 31-33 Greenfields	0	0	1	0	0	0	0	0	0	0	0	0	0	0	0	0	1	Post Plan submission windfall.
	14/1616	578034	230064	Compl	eted	Gosfield	Gosfield & Greenstead Green	Adj 27 Meadway	0	0	0	1	0	0	0	0	0	0	0	0	0	0	0	0	1	Completed Aug 2020
	17/1854	578138	230307	Comp	eted	Gosfield	Gosfield & Greenstead Green	Land at Canberra Hedingham Road Gosfield	0	0	0	2	0	0	0	0	0	0	0	0	0	0	0	0	2	Post Plan submission windfall. Allowed on appeal, part garden site. Nearing completion.
	16/01031	580719	234389	Comp	leted	Great Maplestead	Gosfield & Greenstead	Part garden Buttercups Cottage Church Street	0	0	1	0	0	0	0	0	0	0	0	0	0	0	0	0	1	Completed 1 year later than forecast
-	16/00655	581246	233943	Comp		Greenstead	Green Gosfield and	Land adjacent 2 Toldish Hall Cottages Toldish	0	0	1	0	0	0	0	0	0	0	0	0	0	0	0	0	1	Completed 1 year earlier than forecast
						Green Greenstead	Greenstead Green Gosfield & Greenstead	Hall Road							-			-	-					1		
	15/00365	582863 581215	227436 233937	Comp		Green & Halstead Rural Greenstead Green & Halstead	Green	Whitings Farm Burtons Green Site of outbuilding 1 Toldish Hall Cottages	1	0	0	0	0	0	0	0	0	0	0	0	0	0	0	0	1	
	10/00771	301213	233937	Comp	leteu	Rural	Green	Toldish Hall Road	0	1	0	0	0	0	0	Ů	0	0	0	0	0	0	0	0	'	
	17/00538	582275	228158	Comp	leted	Greenstead Green & Halstead Rural Greenstead	Gosfield & Greenstead Green	Site of outbuilding land adjacent 1 The Haven Church Road	0	1	0	0	0	0	0	0	0	0	0	0	0	0	0	0	1	Post Plan submission windfall.
	15/00874/FUL	581233	233985	Comp	leted	Green & Halstead Rural	Gosfield & Greenstead Green	Land adj 1 Toldish Hall Road	0	1	0	0	0	0	0	0	0	0	0	0	0	0	0	0	1	
	19/00184/VAR	579253	230354	Comp	leted	Greenstead Green & Halstead Rural	Gosfield & Greenstead Green	The Coach House Russells Road	0	0	1	0	0	0	0	0	0	0	0	0	0	0	0	0	1	Post Plan submission windfall. Conversion from holiday let
	19/0473/FUL 20/01262/DAC	580216	231133	Comp	eted	Greenstead Green	Gosfield and Greenstead Green	Stone Lakes Sloe Hill	0	0	0	1	0	0	0	0	0	0	0	0	0	0	0	0	1	Appeal allowed 17.10.2019; Post Plan submission windfall.
	16/00738	576703	220547	Comp	leted	Black Notley	Great Notley and Black Notley	Land adjacent 11 Dewlands	1	0	0	0	0	0	0	0	0	0	0	0	0	0	0	0	1	Completed 1 year earlier than forecast
	09/00256	574405	220512	Comp	leted	Black Notley	Great Notley and Black Notley	283 London Road	1	0	0	0	0	0	0	0	0	0	0	0	0	0	0	0	1	
BLAN 115	16/00605	574449	220380	Comp	leted	Black Notley	Great Notley and Black Notley	Land at Bakers Lane and London Road	35	48	13	0	0	0	0	0	0	0	0	0	0	0	0	0	96	Developer Crest Nicholson Eastern. Completion forecast 40, 56
	20/00138/FUL	576607	220852	Comp	leted	Black Notley	Great Notley and Black Notley	91 The Street	0	0	0	0	0	0	0	0	0	0	0	0	0	0	0	0	0	Retrospective permission for redevelopment of dwelling, nil net change
	19/1907/FUL	576317	220897	Compl	eted	Black Notley	Great Notley & Black Notley	54 Witham Road Black Notley	0	0	0	1	0	0	0	0	0	0	0	0	0	0	0	0	1	Post Plan submission windfall.
	14/01339	573457	221963	Comp	leted	Braintree	Great Notley and Black Notley	Barn at Stamford's Farm Braintree Green	1	0	0	0	0	0	0	0	0	0	0	0	0	0	0	0	1	
<u> </u>	14/00985 17/01205	573322	222254	Compl	eted	Braintree	Great Notley and Black Notley	Builders yard, Braintree Green	0	0	1	0	0	0	0	0	0	0	0	0	0	0	0	0	1	
<u> </u>	17/01848/FUL	573307	222304	Compl		Braintree	Great Notley and	Outbuilding adjacent George Gardens	0	0	1	0	0	0	0	0	0	0	0	0	0	0	0	0	1	Post Plan submission windfall. Conversion of outbuilding.
	17/02192/FUL	574914	221653			Braintree	Black Notley Great Notley and	Braintree Green Land adj 126 London Road Braintree	0	0	0	4	0	0	0	0	0	0	0	0	0	0	0	0	4	Post Plan submission windfall. Developer Fernfield Homes
L		014014	000	John			Black Notley		ľ	I		Ī	I	Ĭ	Ĭ	ľ			I	ľ	I	v	Ĭ	, v	1	

Local Plan Site P	lanning Application	OS Grid Ref	OS Grid Ref	Planning	Parish	Ward	Name and address of site	Actual	Actual	Actual	Actual	2021/22	2022/23	2023/24	2024/25	2025/26	2026/27	2027/28	2028/29	2029/30	2030/31	2031/32	2032/33	Total Identified	Notes
Allocation re reference	eference	Easting		Status	i anon	Wald	Name and address of site	2017/18	2018/19	2019/20	2020/21	2021/22	2022/23	2023/24	2024/23	2023/20	2020/21	2021120	2020/23	2023/30	2030/31	2031/32	2032/33	Supply 2017-2033	
Torononoo					1	•			ł	1	1	1					1		I					2011 2000	
1:	2/1046	574341	220571	Completed	Great Notley	Great Notley and Black	176 & land rear of 174 & 176 London Rd	2	0	0	0	0	0	0	0	0	0	0	0	0	0	0	0	2	
	4/0599	574301	220409	Completed	Great Notley	Notley Great Notley and Black	Land rear of 190 London Road (adj 1 Partridge	1	0	0	0	0	0	0	0	0	0	0	0	0	0	0	0	-	-
					-	Notley Great Notley and Black	Walk)	1	-	-		-		0	0	-	-	-	0	-	-	-	0	-	
14	4/0369	574350	220520	Completed	Great Notley	Notley	Plots 3 and 4 The Laurels 180 London Road	2	0	0	0	0	0	0	0	0	0	0	0	0	0	0	0	2	
1	5/1225	573775	219989	Completed	Great Notley	Great Notley and Black Notley	Great Slampseys Farm Barn Blackley Lane	1	0	0	0	0	0	0	0	0	0	0	0	0	0	0	0	1	Barn conversion; completed 2 years earlier than forecast
1	7/0421	574748	221362	Completed	Great Notley	Great Notley and Black Notley	Land rear of 158 London Road	0	1	0	0	0	0	0	0	0	0	0	0	0	0	0	0	1	Post Plan submission windfall.
10	6/1541	574279	220778	Completed	Great Notley	Great Notley and Black Notley	17 Ennerdale Avenue	0	0	1	0	0	0	0	0	0	0	0	0	0	0	0	0	1	Redevelopment of garage, completed 1 year later than forecast
	6/1662		230564	Completed	Halstead	Halstead St Andrews	73 High Street	1	0	0	0	0	0	0	0	0	0	0	0	0	0	0	0	1	
	5/1012 17/0729 3/1460 15/1558		230733 230996	Completed Completed	Halstead Halstead	Halstead St Andrews Halstead St Andrews	Land rear of 16 High Street Adjacent 1 Sudbury Road	4	0	0	0	0	0	0	0	0	0	0	0	0	0	0	0	4	
10	6/1017	581365	230169	Completed	Halstead	Halstead St Andrews	Land adjacent 63 Kings Road	2	0	0	0	0	0	0	0	0	0	0	0	0	0	0	0	2	Brownfield site
10	6/0361	581638	230393	Completed	Halstead	Halstead St Andrews	Land adjacent The Griffin PH Parsonage Street	0	1	0	0	0	0	0	0	0	0	0	0	0	0	0	0	1	Completed 1 year later than forecast
HAS11H 1	5/1312	582474	230117	Completed	Halstead	Halstead St Andrews	Portway Place, Central Park site Colchester Road	57	28	18	0	0	0	0	0	0	0	0	0	0	0	0	0	103	Forecast delivery rate 34 and 69
	7/1028		230711	Completed	Halstead	Halstead St Andrews	Bartholemew House Colchester Road	0	1	0	0	0	0	0	0	0	0	0	0	0	0	0	0	1	Post Plan submission windfall.
	7/1980/FUL		230594	Completed	Halstead	Halstead St Andrews	Rear of 57 High Street	0	1	0	0	0	0	0	0	0	0	0	0	0	0	0	0	1	Post Plan submission windfall. Post Plan submission windfall. Conversion of upper floor of former
	8/1187/FUL 8/1111/FUL	581384 581312	230635 230589	Completed Completed	Halstead Halstead	Halstead St Andrews Halstead St Andrews	First floor over 31 High Street Upper floors 59-61 High Street	0	0	2	0	0	0	0	0	0	0	0	0	0	0	0	0	2	bank premises Post Plan submission windfall. Conversion of upper floor
	6/2145 18/1296/VAR	582485	230238	Completed	Halstead	Halstead St Andrews	Land adjacent 1 Brook Farm Close	0	0	0	1	0	0	0	0	0	0	0	0	0	0	0	0	1	Conditions being discharged and site clearance underway, commenced Oct
	7/2273 18/1533/FUL	581283	229599	Completed	Halstead	Halstead Trinity	Land adjacent Lyndale Tidings Hill	0	0	0	1	0	0	0	0	0	0	0	0	0	0	0	0	1	2018. Completion was forecast 2019/20 Forecast completion was 2018/19; revised plans submitted
18	8/1162/FUL	580438	230828	Completed	Halstead	Halstead Trinity	Land adj 27/29 Sloe Hill	0	0	0	1	0	0	0	0	0	0	0	0	0	0	0	0	1	Post Plan submission windfall. Referred to on plans as Plot 4.
	3/0836	580844	229630	Completed	Halstead	Halstead Trinity	Parkfields Baptist Church White Horse Avenue	3	0	0	0	0	0	0	0	0	0	0	0	0	0	0	0	3	
	7/0356			Completed	Halstead	Halstead Trinity	32 and 34 Kings Road	2	0	0	0	0	0	0	0	0	0	0	0	0	0	0	0	2	Post Plan submission windfall. Change of use from office.
	3/0663	580487	230095	Completed	Halstead	Halstead Trinity	Blamsters Farm Mount Hill (specialist housing)	0	4	0	0	0	0	0	0	0	0	0	0	0	0	0	0	4	
	6/0119 7/1432		229725 230453	Completed Completed	Halstead Halstead	Halstead Trinity Halstead Trinity	Land adj 24 White Horse Avenue Halstead Police Station Trinity Street	0	1 5	0	0	0	0	0	0	0	0	0	0	0	0	0	0	1 5	Post Plan submission windfall.
	6/0606 17/1287	580426	230834	Completed	Halstead	Halstead Trinity	Land adjacent 21 Sloe Hill	0	0	3	0	0	0	0	0	0	0	0	0	0	0	0	0	3	Revised plans increased capacity from 1 to 3, completions 1 later than
	7/0742		230502	Completed	Halstead	Halstead Trinity	First floor 9A Bridge Street	0	0	1	0	0	0	0	0	0	0	0	0	0	0	0	0	1	forecast Post Plan submission windfall.
	6/1016	576838	216792	Completed	Fairstead	Hatfield Peverel &	Old School House Fairstead Hall Road	-1	1	0	0	0	0	0	0	0	0	0	0	0	0	0	0	0	Demolition of dwelling, erection of new dwelling; nil net change.
	6/0958		210356	Completed	Hatfield Peverel	Terling Hatfield Peverel	Cosycats 5 Sportsmans Lane	1	0	0	0	0	0	0	0	0	0	0	0	0	0	0	0	1	Conversion of 1 dwelling to 2
1:	5/0962	579074		Completed	Hatfield Peverel	Hatfield Peverel	Land at St Andrews Road	21	4	0	0	0	0	0	0	0	0	0	0	0	0	0	0	25	Completion programmed Dec 2017 (all 25), 4 completed following year
1	7/1681/FUL	580518	211276	Completed	Hatfield Peverel	Hatfield Peverel	Grounds of Massenet Wickham Bishops Road	0	0	6	0	0	0	0	0	0	0	0	0	0	0	0	0	6	Specialist supported housing. Post Plan submission windfall.
1:	5/0865/OUT 17/0183	579052	211803	Completed	Hatfield Peverel	Hatfield Peverel & Terling	Land rear of 1 The Limes	0	1	0	0	0	0	0	0	0	0	0	0	0	0	0	0	1	Site previously used as commercial woodyard.
14	4/0488 16/01081/VAR	578987	211662	Completed	Hatfield Peverel	Hatfield Peverel &	Land rear of Swan View The Street	0	1	0	0	0	0	0	0	0	0	0	0	0	0	0	0	1	
			211441			Terling Hatfield Peverel &	Hatfield Place The Street	0	0	-1	0	0	0	0	0	0	0	0	0	0	0	0	0	-1	Windfall loss from change of use to non-residential
1	7/2304/FUL	576525	211441	Completed	Hatfield Peverel	Terling	Hattield Place The Street	0	U	-1	0	0	v	U	U	U	0	U	U	U	U	U	U	-1	Windfall loss from change of use to non-residential
1	5/1287	581721	210989	Completed	Hatfield Peverel	Hatfield Peverel & Terling	Paddock Farm Spring Lane	0	0	0	0	0	0	0	0	0	0	0	0	0	0	0	0	0	Post Plan Submission windfall permission but nil net gain. Replacemen of temporary dwelling with permanent dwelling; completed April 2020
4	8/0005/ELU	570225	211222	Completed	Hotfield Deveral	Hatfield Peverel &	Outbuilding at Shepherds Cottage Church	0	0	0	1	0	0	0	0	0	0	0	0	0	0	0	0	1	Post Plan Submission windfall permission. Construction started
	8/0905/FUL	579225	211232	Completed	Hatfield Peverel	Terling	Road	U	U	0	-	0	v	U	0	0	0	v	U	0	U	U	U	'	26.06.2019, completed Nov 2020
	8/0851/FUL 19/1970/VAR 9/02037/DAC	579907	211441	Completed	Hatfield Peverel	Hatfield Peverel &	The Heathers. The Wheatsheaf The Green	0	0	0	7	0	0	0	0	0	0	0	0	0	0	0	0	7	Post Plan Submission windfall permission. Allowed on appeal 15.5.2019
	0/00211/DAC					Terling		-																	Completions Nov/Dec 2020
14	4/1589	576051	214892	Completed	Terling	Hatfield Peverel & Terling	Adj Elmhurst Waltham Road	1	0	0	0	0	0	0	0	0	0	0	0	0	0	0	0	1	
1:	3/0577	577952	235715	Completed	Castle	Hedingham	The Rising Sun 71 Nunnery Street	0	0	0	0	0	0	0	0	0	0	0	0	0	0	0	0	0	Conversion of PH plus dwelling to dwelling only
	7/2079	578517	235517	-	Hedingham Castle	-		4	0	0	0	0	0	0	0	0	0	0	0	0	0	0	0	4	Conversion of 1 dwelling to 2; completed 2 years earlier than forecast
				Completed	Hedingham Castle	Hedingham	1 Queen Street	1		-	-	-		U	-	-			-	-	-	-	-	1	Conversion of 1 dwelling to 2; completed 2 years earlier than forecast Post Plan Submission windfall permission. Change of use of former
1	8/0311/FUL	578367	235336	Completed	Hedingham	Hedingham	40A Queen Street	0	1	0	0	0	0	0	0	0	0	0	0	0	0	0	0	1	annexe to independent dwelling
10	6/1494	577805	235580	Completed	Castle	Hedingham	Redevelopment of grain store at Nunnery	0	0	0	2	0	0	0	0	0	0	0	0	0	0	0	0	2	Forecast completion was 2019/20; check identified actual completion was
		578083		-	Hedingham Sible Hedingham	-	Farm Nunnery Street ("Elms" and "Pledges") Earl's Garden (Premdor site) Station Road	51	0	0	0	0	0	0	0	0	0	0	0	0	0	0	0	51	earlier than 2020/21, but not yet recorded in Building Control records.
	3/00416 7/1332		234889 234462	Completed Completed	Sible Hedingham		Birds Green Farm Barn Morris Green Road	51 1	0	0	0	0	0	0	0	0	0	0	0	0	0	0	0	51 1	Post Plan submission windfall.
				-	_		Outbuildings at Sugar Loaves PH 175 Swan	-				-		·					-	-		-			
1:	3/1369	577965	234504	Completed	Sible Hedingham	Hedingham	Street	2	0	0	0	0	0	0	0	0	0	0	0	0	0	0	0	2	Exaction of link extension between evicting and dentical sufficients
14	4/01160/FUL	577786	232914	Completed	Sible Hedingham	Hedingham	Baykers Lamb Lane	1	0	0	0	0	0	0	0	0	0	0	0	0	0	0	0	1	Erection of link extension between existing residential outbuildings and conversion to separate dwelling
	6/1133	578205 578041	234117 234442	Completed Completed	Sible Hedingham		Adjacent Sydney Villa 124 Swan Street 165 Swan Street	0	3	0	0	0	0	0	0	0	0	0	0	0	0	0	0	3	
	4/0335 8/2093 15/0969		234442 232835	Completed	Sible Hedingham Sible Hedingham		Oak House Morris Green Road	0	9 0	0	0	0	0	0	0	0	0	0	0	0	0	0	0	9	Completed 1 year earlier than forecast Redevelopment in 2018/2019, nil net change
	IB2H (part) 14/0688 6/1628	578059	234813	Completed	Sible Hedingham		Rockways site Station Road	0	0	38	0	0	0	0	0	0	0	0	0	0	0	0	0	38	Completions 1 year later than start of forecast completions (0, 10, 28)
	7/1725	578123	234186	Completed	Sible Hedingham	n Hedingham	Land rear of 123 Swan Street	0	0	1	0	0	0	0	0	0	0	0	0	0	0	0	0	1	Post Plan submission windfall.
	6/0991/COUPA		233805		Sible Hedingham	-	Barn at Hostage Farm Wethersfield Road	0	0	1	0	0	0	0	0	0	0	0	0	0	0	0	0	1	Completion 1 year later than forecast
	2/1614	578708	232068	Completed	Sible Hedingham		Oak Tree Barn at Tilekiln Farm Braintree Road A1017	0	0	1	0	0	0	0	0	0	0	0	0	0	0	0	0	1	Barn conversion, completed 2 years later than forecast
	8/0161/FUL		234170	-	Sible Hedinghan	-	A1017 Studio flat over 121c Swan Street	0	0	0	1	0	0	n	0	0	0	0	0	0	0	0	0	1	Post Plan submission windfall.
	6/0346		234170	Completed	Feering	Kelvedon	Land Adjacent 38 Hunt Close	0	<b>U</b> 1	0	0	0	0	0	0	0	0	0	0	0	0	0	0	1	
	3/0005/COUPA 16/0418		219550		Feering	Kelvedon & Feering	Units 1 and 2 Tey Grove Gt Domseys Farm	0	11	0	0	0	0	0	0	0	0	0	0	0	0	0	0	11	Conversion of offices to 11 X 2-bed dwellings. Completed 1 year later than
		200100		Completed			Domsey Chase	0	L	Ĭ	Ĭ	Ĭ	Ĭ	0	١Ŭ	Ŭ	Ĭ	Ĭ	ÿ	v	Ŭ	v	Ŭ		forecast.

	Planning Application reference	Ref	OS Grid Ref Northing	Planning Status	Parish	Ward	Name and address of site	Actual 2017/18	Actual 2018/19	Actual 2019/20	Actual 2020/21	2021/22	2022/23	2023/24	2024/25	2025/26	2026/27	2027/28	2028/29	2029/30	2030/31	2031/32	2032/33	Total Identified Supply 2017-2033	Notes
	4.14550	505000	040050	0	Kata a ka				_																Redevelopment; demolition of 8 bungalows and erection of 4 flats and 9
	14/1556	585908	218659	Completed	Kelvedon	Kelvedon & Feering	Land at 29-43 Thorne Road	11	0	0	0	0	0	0	0	0	0	0	0	0	0	0	0	11	houses; net gain +5, demolition took place earlier Redevelopment; demolition of 8 Unity flats and erection of 17 flats and 1
	14/1559	586115	219014	Completed	Kelvedon	Kelvedon & Feering	Land at 31-45 Church Road	18	0	0	0	0	0	0	0	0	0	0	0	0	0	0	0	18	bungalow; net gain +10; demolition took place earlier
	14/1558	585856	218719	Completed	Kelvedon	Kelvedon & Feering	Land at 14-18 Thorne Road and 1-15 Croft Road	3	12	0	0	0	0	0	0	0	0	0	0	0	0	0	0	15	Redevelopment; demolition of 12 flats and erection of 6 flats and 9 houses; net gain +3, forecast 15 2017/18
	16/0106 15/1541	586079 586535	218630 219141	Completed Completed	Kelvedon Kelvedon	Kelvedon & Feering Kelvedon & Feering	Land rear of 52-56 High Street Part garden 2 Swan Street	2	0	0	0	0	0	0	0	0	0	0	0	0	0	0	0	2	Completed 1 year earlier than forecast Completed 2 years earlier than forecast
	15/1593		218514	Completed	Kelvedon	Kelvedon & Feering	Land adj 30 High Street	1	0	0	0	0	0	0	0	0	0	0	0	0	0	0	0	1	Post Plan submission windfall.
	14/1557	586117	218930	Completed	Kelvedon	Kelvedon & Feering	Land at 20-42 Church Road	0	18	0	0	0	0	0	0	0	0	0	0	0	0	0	0	18	Redevelopment; demolition of 12 flats and erection of 18 houses; net gain +6; completion programmed March 2018 but completed in 2018/19
	17/2009	585973	218468	Completed	Kelvedon	Kelvedon & Feering	12 High Street	0	0	1	0	0	0	0	0	0	0	0	0	0	0	0	0	1	Post Plan submission windfall, change of use
	15/1498 14/1526	585986	218428	Completed	Kelvedon	Kelvedon & Feering	Grangewood Centre 10-12 High Street and adjacent land	0	0	25	0	0	0	0	0	0	0	0	0	0	0	0	0	25	
	14/0832	584876	217201	Completed	Kelvedon	Kelvedon & Feering	Barn at Hole Farm London Road	0	0	1	0	0	0	0	0	0	0	0	0	0	0	0	0	1	Barn conversion. Completed 1 year later than forecast
	18/1938/FUL	586224	218847	Completed	Kelvedon	Kelvedon & Feering	102 High Street	0	0	1	0	0	0	0	0	0	0	0	0	0	0	0	0	1	Post Plan submission windfall
	18/1591/FUL	586165	218808	Completed	Kelvedon	Kelvedon & Feering	Kelvedon House 86 High Street	0	0	0	8	0	0	0	0	0	0	0	0	0	0	0	0	8	Post Plan submission windfall. Conversion to 4 flats plus 4 new build houses. Previously special needs education use. Completed April 2020
	10/0053	586056	219569	Completed	Kelvedon	Kelvedon & Feering	Land adjacent 5 Observer Way	0	0	0	1	0	0	0	0	0	0	0	0	0	0	0	0	1	Self build project ; Forecast completion was 2018/19.
	15/1049 14/0484		217948 225668	Completed Completed	Kelvedon Great Saling	Kelvedon & Feering Rayne	Corbiere London Road Farm Buildings off Piccotts Lane	0	0	0	0	0	0	0	0	0	0	0	0	0	0	0	0	0	Redevelopment; nil net gain, Self build project.
	17/0231	573070	222698	Completed	Rayne	Rayne	Rayne House 3 The Street	1	0	0	0	0	0	0	0	0	0	0	0	0	0	0	0	1	Conversion of offices
	14/1642 16/0604	573147 573094	222976 222603	Completed Completed	Rayne Rayne	Rayne Rayne	Century Barn Rayne Hall Farm Shalford Rd Adiacent 1 Gore Terrace Gore Road	1	0	0	0	0	0	0	0	0	0	0	0	0	0	0	0	1	
	17/1993/FUL	573094 573010	222603 222340		Rayne	Rayne	Land south of East End Fairy Hall Lane	0	0	2	0	0	0	0	0	0	0	0	0	0	0	0	0	2	Post Plan submission windfall
	17/1553/FUL 18/00137/DAC	571925	223378	Completed	Rayne	Rayne	Barn at Pound Farm Shalford Road	0	0	0	1	0	0	0	0	0	0	0	0	0	0	0	0	1	Post Plan submission windfall
	15/0068	577907	220553	Completed	Cressing	Silver End and Cressing	Land adjacent 72 Mill Lane	1	0	0	0	0	0	0	0	0	0	0	0	0	0	0	0	1	
	14/0131	577951	220895	Completed	Cressing	Silver End and Cressing	20 Mill Lane	0	1	0	0	0	0	0	0	0	0	0	0	0	0	0	0	1	
	14/1595 17/1563	579273	220887	Completed	Cressing	Silver End and Cressing	J Land adj 7 The Street	0	0	1	0	0	0	0	0	0	0	0	0	0	0	0	0	1	Completed 2 years later than forecast
	18/2003/ELD	578232	220150	Completed	Cressing	Silver End and Cressing	Woodpecker Barn Mill Lane	0	0	1	0	0	0	0	0	0	0	0	0	0	0	0	0	1	Post Plan submission windfall
	18/0937	582806	217631	Completed	Rivenhall	Silver End and	23 Church Road	0	-1	2	0	0	0	0	0	0	0	0	0	0	0	0	0	1	Redevelopment of dwelling to 2 dwellings, net gain 1. Post Plan
SILV 385	15/1004 17/1074	580772	220238	Completed	Silver End	Cressing Silver End and Cressing	Land West of Boars Tye Road	0	40	19	0	0	0	0	0	0	0	0	0	0	0	0	0	59	submission windfall Was outline for 55 with Reserved Matters application expected to be submitted by developer shortly and forecast 55 completions in 2019/20. Now Reserved Matters for 59 approved and development completed, most of site
	16/0780	580674	220227	Completed	Silver End	Silver End and Cressing	Land north of 145 Broadway	0	0	1	0	0	0	0	0	0	0	0	0	0	0	0	0	1	developed 1 year earlier than forecast. Completed 1 year later than forecast
SIL7H	15/1392	581054	219905	Completed	Silver End	Silver End and Cressing	Car park at Sheepcotes Lane	0	0	0	15	0	0	0	0	0	0	0	0	0	0	0	0	15	Forecast completion 2018/19; new developer took over site, completed Winter
	15/01255/OUT 17/0861 17/1712	576400	244268	Completed	Ashen	Stour Valley North	Plots 1 and 2 Land adjacent Mallards Ashen Road	0	1	1	0	0	0	0	0	0	0	0	0	0	0	0	0	2	
	16/1950	576630	244475	Completed	Ashen	Stour Valley North	Land adjacent 12 Ashen Road	0	0	1	0	0	0	0	0	0	0	0	0	0	0	0	0	1	
	16/0972	578366	241409	Completed	Belchamp St Paul	Stour Valley North	1 & 2 Old Pastures Knowl Green	0	-1	0	0	0	0	0	0	0	0	0	0	0	0	0	0	-1	Conversion of 2 dwellings to 1, net loss of 1, completed 1 year later than forecast
	11/0372	584730	243043	Completed	Borley	Stour Valley North	Barn at Borley Place School Road (Cherry Tree Barn)	0	0	0	1	0	0	0	0	0	0	0	0	0	0	0	0	1	Barn conversion. Forecast completion was 2017/18
	16/2040	584310	243691	Completed	Foxearth	Stour Valley North	Brook Hall Barns Brook Hall Lane North	3	0	0	0	0	0	0	0	0	0	0	0	0	0	0	0	3	
	14/0940 15/1002		246217 245246	Completed Completed	Foxearth Liston	Stour Valley North Stour Valley North	Foxearth Fisheries Glemsford Road Park Farm Foxearth Road	1	0	0	0	0	0	0	0	0	0	0	0	0	0	0	0	1	Conversion of barn to dwelling; completed 1 year earlier than forecast
	16/0865		240439	Completed	Little Yeldham	Stour Valley North	86 Mashey Road	-1	0	1	0	0	0	0	0	0	0	0	0	0	0	0	0	0	Demolition/replacement; nil net change
	17/2217/COUPA 18/0185/FUL	577176	239088	Completed	Little Yeldham	Stour Valley North	Land adj 67 Little Yeldham Road	0	0	0	1	0	0	0	0	0	0	0	0	0	0	0	0	1	Post Plan submission windfall. Change of use from B8 storage
	15/1021 17/1212		245511 241137		Pentlow	Stour Valley North	Bower Hall Cottage Bower Hall Lane Plots1-4 Pine Side Ashen Road	0	0	0	0	0	0	0	0	0	0	0	0	0	0	0	0	0	Demolition/replacement; nil net change
	17/1212	573689	241137	Completed Completed	Ridgewell	Stour Valley North Stour Valley North	The Workshop Hall Lane	0	0	4	0	0	0	0	0	0	0	0	0	0	0	0	0	4	Post Plan submission windfall Change of use workshop to dwelling, completed 1 year later than forecast
	16/0199/OUT 17/00101/VAR 18/01858/REM	573187		Completed	-	Stour Valley North	Land adjacent to The Cottage Stambourne	0	0	0	3	0	0	0	0	0	0	0	0	0	0	0	0	3	Forecast completion was 2019/20
	19/1353/VAR	E70000	000400	Correlation	Tilbury Juxta	Stour Valley March	20 Tilburg Dood		4								0		0						
	16/2047	576299 576241	239492 239982	Completed Completed	Clare Tilbury Juxta	Stour Valley North Stour Valley North	39 Tilbury Road Plot 3 The Barn Tilbury Hill	-1 0	1	0	0	0	0	0	0	0	0	0	0	0	0	0	0	0	Completed 1 year later than forecast
	14/0535 17/1830/VAR				Clare	Stour Valley North	Goulds Barn Goulds Road	0	0	0	0	0	0	0	0	0	0	0	0	0	0	0	0	1	Post Plan submission windfall
	17/1830/VAR 14/0023/COUPA	588178	234358	Completed	Alphamstone	Stour Valley South	The Tractor Shed Clees Hall Goulds Road	0	2	0	0	0	0	0	0	0	0	0	0	0	0	0	0	2	Completed 1 year later than forecast
	12/1634 16/1486	587404	234136	Completed	Alphamstone	Stour Valley South	Lower Goulds Farm Barn Goulds Road	0	0	1	0	0	0	0	0	0	0	0	0	0	0	0	0	1	Completed 1 year later than forecast
	21/00089/ELD	586209	234888	Completed	Alphamstone	Stour Valley South	Kings Farm Bishops Lane	0	0	0	1	0	0	0	0	0	0	0	0	0	0	0	0	1	Post Plan submission windfall. Conversion of agricultural building
	15/0791 15/1020 & 15/1292		240177 233748		Bulmer Bures Hamlet	Stour Valley South Stour Valley South	Plots 1 and 2 site of Inglefield Bulmer Street Windyridge Colne Road	2	0	0	0	0	0	0	0	0	0	0	0	0	0	0	0	2	Demolition of one dwelling, erection of two; demolition was 2015/2016
BURE 526	15/1020 & 15/1292 17/0582/OUT 18/02201/REM	590215 590272	233748 233753	Completed Completed	Bures Hamlet Bures Hamlet	Stour Valley South	Land rear of Windyridge Colne Road	0	0	0	9	0	0	0	0	0	0	0	0	0	0	0	0	9	Post Plan submission windfall. Developer Balkerne Gate Developments (South East) Ltd.
	15/1470	590479	234006	Completed	Bures Hamlet	Stour Valley South	The Swan PH and outbuilding 1 Station Hill	3	0	0	0	0	0	0	0	0	0	0	0	0	0	0	0	3	Completed 1 year earlier than forecast
	17/2021	582017	236198	Completed	Gestingthorpe	Stour Valley South	Honeywood Yard Little Maplestead Road	0	0	0	0	0	0	0	0	0	0	0	0	0	0	0	0	0	Post Plan submission windfall permission but redevelopment in 2019/20, nil net change
	20/01475/ELD 16/0897	585956 586255		Completed Completed	Little Henny Twinstead	Stour Valley South Stour Valley South	The Coach House The Ryes Land adjacent Court House Church Road	<b>0</b> 0	0	<b>0</b> 0	1 0	<b>0</b> 0	<b>0</b> 0	<b>0</b>	<b>0</b> 0	1	Post Plan submission windfall								
	17/1493	586255 585919	236602 236630	Completed Completed	Twinstead	Stour Valley South	Hares Leap Church Road	-1	1 0	1	0	0	0	0	0	0	0	0	0	0	0	0	0	0	Post Plan submission windfall permission but nil net gain,
	18/01620/COUPA	586329	236565	Completed	Twinstead	Stour Valley South	Twinstead Hall Farm Barn 1 Church Road	0	0	0	1	0	0	0	0	0	0	0	0	0	0	0	0	1	redevelopment of dwelling Post Plan submission windfall.
	19/0442/COUPA			Completed		Stour Valley South	Lorkins Farm Lorkin's Lane	0	0	0	1	0	0	0	0	0	0	0	0	0	0	0	0	1	Post Plan submission windfall
	17/0339	583046	236210	Completed	Wickham St Paul	Stour Valley South	Oaklea The Green	0	0	0	0	0	0	0	0	0	0	0	0	0	0	0	0	0	Demolition/replacement, nil net gain

Local Plan	Diagoning Application	OS Grid	OS Grid	Diagoning				Actual	Actual	Actual	Actual													Total	
Allocation reference	Planning Application reference	Ref Easting	Ref Northing	Planning Status	Parish	Ward	Name and address of site	Actual 2017/18	Actual 2018/19	Actual 2019/20	Actual 2020/21	2021/22	2022/23	2023/24	2024/25	2025/26	2026/27	2027/28	2028/29	2029/30	2030/31	2031/32	2032/33	Identified Supply 2017-2033	Notes
				• •	•	•			•						•										
	16/0198/COUPA 17/00603/FUL	583780	236491	Completed	Wickham St Paul	Stour Valley South	Barns at land at Field Numbers 6542 to 7633 Old Road	0	0	1	0	0	0	0	0	0	0	0	0	0	0	0	0	1	Barn conversion
	19/2238/FUL	584537	235582	Completed	Wickham St Paul	Stour Valley South	Catley Cross Veterinary Centre	0	0	0	-1	0	0	0	0	0	0	0	0	0	0	0	0	-1	Post Plan submission windfall loss. Change of use from staff accommodation to office use and consulting room
	15/1051	584473	230322	Completed	Colne Engaine	The Colnes	Bramble Rise Brook Street	1	0	0	0	0	0	0	0	0	0	0	0	0	0	0	0	1	Redevelopment of bungalow, demolition took place Jan 2016
	17/2081 17/1209	584438 583297	230315 230602	Completed Completed	Colne Engaine Colne Engaine	The Colnes The Colnes	Colne Heights Brook Street Barn at Westwoods Halstead Road	1 0	0	0	0	0	0	0	0	0	0	0	0	0	0	0	0	1	Post Plan submission windfall Post Plan submission windfall
	17/1150/FUL	587299	226547	Completed	Earls Colne	The Colnes	Moorlands Farm Barn Burnthouse Road	0	1	0	0	0	0	0	0	0	0	0	0	0	0	0	0	1	Post Plan submission windfall
	17/2259	587092	229029	Completed	Earls Colne	The Colnes	41 Colchester Road	0	-1	0	0	0	0	0	0	0	0	0	0	0	0	0	0	-1	Post Plan submission windfall loss, Change of use to residential children's home
	14/0587 17/1081 17/1690/FUL	586429 585771	228722 228900	Completed Completed	Earls Colne Earls Colne	The Colnes The Colnes	Oxford House Upper Holt Street 52A High Street	2	0	2	0	0	0	0	0	0	0	0	0	0	0	0	0	4	Revised plans delayed completion of site but increased capacity by 1 Post Plan submission windfall
	19/00692/FUL	585830	228881	Completed	Earls Colne	The Colnes	72 High Street	0	0	1	0	0	0	0	0	0	0	0	0	0	0	0	0	1	Post Plan submission windfall. Conversion from post office to residential
EARC 221	16/1475 19/1808/DAC	586034	229075	Completed	Earls Colne	The Colnes	Land off Monks Road (The Burrows)	0	1	36	13	0	0	0	0	0	0	0	0	0	0	0	0	50	Developer Crest Homes. 50 dwellings in total; site now completed. Forecast 0, 20, 30. Development came forward 1 year later than forecast (first completion was at end of Year 2)
	18/0871/FUL	585071	229041	Completed	Earls Colne	The Colnes	The Farm Colne Green Farm Halstead Road	0	0	0	2	0	0	0	0	0	0	0	0	0	0	0	0	2	Post Plan submission windfall. Conversion of (former barn) barn dwelling to 2 homes and 1 new build home; net gain 2. Completed July 2020
	17/2050/FUL	585975	227551	Completed	Earls Colne	The Colnes	Claypits Coggeshall Road	0	0	-1	1	0	0	0	0	0	0	0	0	0	0	0	0	0	Post Plan submission windfall. Redevelopment of existing dwelling; nil net change
	17/1327/FUL 19/0293/FUL	585087	229495	Completed	Earls Colne	The Colnes	Meadow Croft Station Road	0	0	0	1	0	0	0	0	0	0	0	0	0	0	0	0	1	Post Plan submission windfall. Appeal allowed 22 May 2018, part
	14/1533/FUL	585951	226381	Completed	Earls Colne	The Colnes	Becklands Farm America Road	1	0	0	0	0	0	0	0	0	0	0	0	0	0	0	0	1	garden. Redevelopment of dwelling, demolition took place 2015/2016
	17/2236/COUPA 19/0534/COUPA	585951	226381	Completed	Earls Colne	The Colnes	Barn at Becklands Farm America Road	0	0	0	1	0	0	0	0	0	0	0	0	0	0	0	0	1	Post Plan submission windfall. Conversion, construction started 30.10.2019
	16/0264 16/1853/COUPA	585971 584631	234028 234931	Completed Completed	Pebmarsh Pebmarsh	The Colnes The Colnes	A & B Le Mote Cottages Cross End Barn at Broomhills Farm Catley Cross	-1 0	0	0	0	0	0	0	0	0	0	0	0	0	0	0	0	-1 1	Change of use barn to dwelling; completion 1 year later than forecast
	18/1049/COUPA	584618	235342	Completed	Pebmarsh	The Colnes	Barn at Linkswood Stud Catley Cross	0	0	1	0	0	0	0	0	0	0	0	0	0	0	0	0	1	Post Plan submission windfall.
	19/0891/FUL 15/1429	588280	231349	Completed	White Colne	The Colnes	Barn at Morelands Farm Bures Road	1	0	0	0	0	0	0	0	0	0	0	0	0	0	0	0	1	Completed 1 year earlier than forecast
	18/1569/FUL	588151	231175	Completed	White Colne	The Colnes	Woodfield Bures Road	0	1	0	0	0	0	0	0	0	0	0	0	0	0	0	0	1	Post Plan submission windfall. Conversion of annexe to separate
	16/2124 17/1211	587332	228789	Completed	White Colne	The Colnes	Land south of Colchester Road	0	0	8	0	0	0	0	0	0	0	0	0	0	0	0	0	8	independent dwelling Was outline permission at 2017; Completed 2 years earlier than forecast
	16/2187	587437	228741	Completed	White Colne	The Colnes	Land adj 112 Colchester Rd	0	0	0	1	0	0	0	0	0	0	0	0	0	0	0	0	1	Post Plan submission windfall. Granted on appeal. In Planning statement, agent indicated it would be a self build development.
	16/2032/COUPA	588310	231042	Completed	White Colne	The Colnes	Barn at Tybar Weir Farm Wakes Colne Road	0	0	0	1	0	0	0	0	0	0	0	0	0	0	0	0	1	Completion was forecast 2019/20
	16/02185/OUT 18/00494/FUL	570175	233257	Completed	Finchingfield	Three Fields	Shillington Toppesfield Road	-1	0	0	1	0	0	0	0	0	0	0	0	0	0	0	0	0	Redevelopment; nil net gain. Demolition took place 2017/2018. New dwelling completed Dec 2020
	18/2110/VAR	568538	233096	Completed	Finchingfield	Three Fields	Seeview Cottage, Teal Cottage And Gamekeepers Cottage Spains Hall Road	0	0	0	1	0	0	0	0	0	0	0	0	0	0	0	0	1	Post Plan submission windfall. Change of use of 3 holiday let only cottages to 1 dwelling, allowed on appeal 31.07.2019.
	15/0183/FUL	567508	230806	Completed	Great Bardfield	Three Fields	The Willows Bridge Street	0	1	0	0	0	0	0	0	0	0	0	0	0	0	0	0	1	Completed 1 year later than forecast
GRBA 255A	17/1127 18/0187/REM	568536 567841	230617 229965	Completed	Great Bardfield	Three Fields	School Farm Barn Mill Road	0	0	33	<b>0</b> 4	0	0	0	0	0	<b>0</b>	<b>0</b>	<b>0</b>	0	0	0	0	37	Post Plan submission windfall. Developer Croudace Homes. Forecast of completions was 0, 0, 10, 27; developed faster than 2017 forecast.
GRBA 254	19/01950/FUL 19/02259/FUL 20/00443/DAC 20/01985/DAC 21/00751/NMA	567754	230179	Completed	Great Bardfield	Three Fields	Units 6,7 and 8, Bardfield Centre Braintree Road	0	0	0	2	0	0	0	0	0	0	0	0	0	0	0	0	2	Post Plan submission windfall. Conversion of commercial units 6/7, 8 (with minor extensions to units 6/7 ) to form 2 dwellings, completed February 2021
	20/00507/FUL 20/01843/NMA 20/01564/DAC	567356	230394	Completed	Great Bardfield	Three Fields	Ash House Black Gables Dunmow Road	0	0	0	-1	0	0	0	0	0	0	0	0	0	0	0	0	-1	Post Plan submission windfall. Redevelopment of derelict bungalow to 2 X 4-bed 2-storey dwellings, net gain +1. Demolition taken place.
	17/0470/COUPA 13/00523	572615 572383	224989 229145	Completed Completed	Panfield Shalford	Three Fields Three Fields	Flint House Hall Road Shalford Hall Farm Barns The Street	0 2	0	1 0	0	0	0	0	0	0	0	0	0	0	0	0	0	1 2	Post Plan submission windfall.
	15/00641	572360 570900	228101	Completed	Shalford	Three Fields	Land adjacent Larchwood Three Fields	0	0	1	0	0	0	0	0	0	0	0	0	0	0	0	0	1	Completed 1 year later than forecast
	12/00350 18/0278/REM 18/1124/FUL		227450 228265	Completed Completed	Shalford Shalford	Three Fields Three Fields	Deersbrook Farm Littles Lane Plots 1-6 Part garden White Court Braintree	1	0	0	0 6	0	0	0	0	0	0	0	0	0	0	0	0	6	Completion was forecast 2019/20; earlier permission for 4, revised plans
	16/0448	571126	227206	Completed	Shalford	Three Fields	Road Bays Farm Barns (Buildings 1 and 3) Shalford	0	0	0	2	0	0	0	0	0	0	0	0	0	0	0	0	2	increased capacity Forecast completion 2019/20
	15/0049/COUPA 16/1677						Green Road Goldsticks Farm Barn Braintree Road (NE of	-	-	-					-				-	-			-		
	17/058 18/1761/FUL	573405	227316	Completed	Shalford	Three Fields	Goldsticks Farm Cottage) Goldsticks Farm Barn Braintree Road (barn	0	0	0	1	0	0	0	0	0	0	0	0	0	0	0	0	1	Forecast completion 2018/19
	19/01264/DAC	573405	227316	Completed	Shalford	Three Fields	SE of Goldsticks Farm Cottage)	0	0	0	1	0	0	0	0	0	0	0	0	0	0	0	0	1	Post Plan submission windfall. Conversion of barn, completed Jan 2021
	BTE/16/0406	573936	231235	Completed	Wethersfield	Three Fields	Land adj Wrights Lower Green Rd Blackmore End	2	0	0	0	0	0	0	0	0	0	0	0	0	0	0	0	2	
	12/00729	571117	231319	Completed	Wethersfield	Three Fields	Congregational Church High Street	1	0	0	0	0	0	0	0	0	0	0	0	0	0	0	0	1	
	16/01917	571178	231321	Completed	Wethersfield	Three Fields	The Farriers Tillbrooks Garage High Street	2	0	0	0	0	0	0	0	0	0	0	0	0	0	0	0	2	Post Plan submission windfall.
	14/01236	573826	228057	Completed	Wethersfield	Three Fields	Garage block at Great Codham Hall Codhams Lane	0	1	0	0	0	0	0	0	0	0	0	0	0	0	0	0	1	Completed 1 year later than forecast
WETH414	17/02253 14/01517	570822 574282	231211 229378	Completed Completed	Wethersfield Wethersfield	Three Fields Three Fields	Land at Silver Street Land at King and Co. Beazley End	0	0	9	0	0	0	0	0	0	0	0	0	0	0	0	0	9	Was draft allocation at 2017; completed 4 years earlier than forecast Completed 2 years later than forecast
	11/0948	571101	231450	Completed	Wethersfield	Three Fields	Land adj 58 Saffron Gardens	0	0	0	1	0	0	0	0	0	0	0	0	0	0	0	0	1	Forecast completion was 2018/19, completed June 2020
	20/00580/PLD	570975	231225	Completed	Wethersfield	Three Fields	Hope Hill House Silver Street	0	0	0	-1	0	0	0	0	0	0	0	0	0	0	0	0	-1	Residential care for 2 children plus 2 live in carers, change of use from C3 dwelling. Post Plan submission windfall loss.
	16/201/COUPA 16/688/COUPA	582041 581989	215049 214380	Completed Completed	Witham Witham	Witham Central Witham Central	Avenue Lodge The Avenue First floor 96-98 Newland Street	1 3	0	0	0	0	0	0	0	0	0	0	0	0	0	0	0	1	Change of use from office Change of use from office
	16/753/COUPA 16/1617	582041	215049	Completed	Witham	Witham Central	Guithavon House Guithavon Street	9	0	0	0	0	0	0	0	0	0	0	0	0	0	0	0	9	Conversion of offices.
<u> </u>	14/0741 16/0438	582200 581907	214420 214456	Completed Completed	Witham Witham	Witham Central Witham Central	Adj Gueth Cottage Maldon Road Chase End Lawn Chase	2	0	0	0	0	0	0	0	0	0	0	0	0	0	0	0	2	Redevelopment of garage
WCH 8	15/0237	582582		Completed		Witham Central	Land adj Coach House Way	11	0	0	0	0	0	0	0	0	0	0	0	0	0	0	0	11	Completed 1 year earlier than forecast
	14/0008/COUPA	582302	214669	Completed	Witham	Witham Central	Mencap offices, 6 Freebournes Court Newland Street	3	0	0	0	0	0	0	0	0	0	0	0	0	0	0	0	3	

Local Plan		OS Grid	OS Grid															1		1				Total	
Site Allocation	Planning Application reference	Ref	Ref	Planning Status	Parish	Ward	Name and address of site	Actual 2017/18	Actual 2018/19	Actual 2019/20	Actual 2020/21	2021/22	2022/23	2023/24	2024/25	2025/26	2026/27	2027/28	2028/29	2029/30	2030/31	2031/32	2032/33	Identified Supply	Notes
reference		Easting	Northing	Clarad				2011/10	2010/10	2010/20	2020/21													2017-2033	3
	18/0425/COUPA	581989	215096	Complete	d Witham	Witham Central	Sherbourne House 71 Collingwood Road	0	10	0	0	0	0	0	0	0	0	0	0	0	0	0	0	10	Conversion from offices. Post Plan submission windfall.
	18/0424/COUPA 14/1618 18/0257	582449	213973	Complete	d Witham	Witham Central	Adj 127 Maldon Road	0	0	1	0	0	0	0	0	0	0	0	0	0	0	0	0	1	Completed 2 years later than forecast
WITC 424	16/2198/COUPA 17/2315/COUPA	582112	214707	Complete	Witham	Witham Central	East of England Strategic Health Authority	0	0	98	0	0	0	0	0	0	0	0	0	0	0	0	0	98	Conversion of offices; revised plans, capacity increased from 61 to 98 and
	16/2114/FUL	582083	214500	Complete	d Witham	Witham Central	Offices 8 Collingwood Road 66c Newland Street	0	0	1	0	0	0	0	0	0	0	0	0	0	0	0	0	1	development completed 1 year earlier than forecast Conversion from offices. Post Plan submission windfall.
	14/1176 19/1107/VAR	581913	214946	Complete	d Witham	Witham Central	Land rear of 4-8 Guithavon Valley	0	0	1	0	0	0	0	0	0	0	0	0	0	0	0	0	1	Completion 2 years later than forecast following revised plans
	18/0476/VAR	581146	213617				Former Annexe At 17 Tiberius Gardens	0	0	1	0	0	0	0	0	0	0	0	0	0	0	0	0	4	
	19/02194/VAR	501140	213017	Complete	d Witham	Witham Central	Witham Lodge Farm Cottages, at South West Witham	-	0	'	0		U	0	0	0	U	0	U	U			U		Post Plan submission windfall.
WIS 06	16/01563/PDEM	580830	213231	Complete	d Witham	Witham Central	Growth Location, off Hatfield Road	-2	0	0	0	0	0	0	0	0	0	0	0	0	0	0	0	-2	Two cottages demolished in preparation for development of SW Witham Growth Location
WIS 06	15/0430 18/1912/REM 20/00089/NMA	580742	213140	Completed	ł Witham	Witham Central	Phase 2 South West Witham Growth Location, off Hatfield Road	0	0	19	42	0	0	0	0	0	0	0	0	0	0	0	0	61	Reserved matters approved 26 March 2019. Phases 1A and 1B are nearing completion and Phase 2 is complete. Phase 3A is under construction. At Submission Draft 2017, the overall site had outline permission for up to 750 dwellings, and delivery was forecast at 50 dpa from 2018/19. Completions started at 2018/19 on the Lodge Farm site, as forecast; but total completions by March 2021 have reached 249 compared to forecast of 150. Estimated capacity on the total site is now 665, reduced from up to 750.
WIS10	16/1907 19/1209/FUL 19/2323/NMA	581355	213645	Completed	l Witham	Witham Central	Site of New Ivy Chimneys and land to rear, Hatfield Road	0	0	0	10	0	0	0	0	0	0	0	0	0	0	0	0	10	Site was combined with former bowling green site under outline permission BTE/14/01528/OUT, forecast 11 completions in 2019/20 and 7 in 2020/21, Revised plans split site and increased capacity, combined total now 23 Bowling green site has full permission, not yet started.
	19/02135/FUL	582409	214795	Complete	d Witham	Witham Central	26 Foster Court	0	0	0	0	0	0	0	0	0	0	0	0	0	0	0	0	0	Change of use from warden accommodation to retirement flat, post Pla submission windfall but nil net change
	BC/18/00598	582212	214893	Complete	d Witham	Witham Central	25 The Avenue	0	0	0	-1	0	0	0	0	0	0	0	0	0	0	0	0	-1	Post Plan submission windfall net loss. Conversion 2 flats to 1 house
	16/0982/COUPA	581974	215346	Complete		Witham North	Cullen Mill 49 Braintree Road.Block D	16	0	0	0	0	0	0	0	0	0	0	0	0	0	0	0	16	via Building Regs Change of use from offices
	16/1227/FUL	581974	215346		d Witham	Witham North	Cullen Mill Phase 2, 49 Braintree Road	0	9	0	0	0	0	Ő	0	0	0	0	0	0	0	0	0	9	Post Plan submission windfall.
	17/0449	581992	215355	Complete	d Witham	Witham North	Unit 1 Cullen Mill 49 Braintree Road	0	0	2	0	0	0	0	0	0	0	0	0	0	0	0	0	2	Conversion of café to 2 dwellings, Post Plan submission windfall.
	19/1509/FUL 20/0495/DAC	581974	215346	Complete	d Witham	Witham North	Phase 4 Cullen Mill 49 Braintree Road	0	0	0	9	0	0	0	0	0	0	0	0	0	0	0	0	9	Post Plan submission windfall. Conversion of offices.
WIN7H	BTE/14/1644	582404	216173	Complete	d Witham	Witham North	Plots 12-31, The Spinney, Former Forest Road Community Hall site	20	0	0	0	0	0	0	0	0	0	0	0	0	0	0	0	20	Affordable housing development (Plots 1-11 completed 2016/17)
	BTE/17/2069/FUL	581848	215337	Complete	d Witham	Witham North	Stefre House White Horse Lane	0	4	0	0	0	0	0	0	0	0	0	0	0	0	0	0	4	Change of use from education to 4 flats, Post Plan submission windfal
	16/0371/FUL 19/1350/VAR 20/00519/NMA	581956	215707	Completed	l Witham	Witham North	Site of Cerine 105 Braintree Road/14 Templars Close	0	0	0	4	0	0	0	0	0	0	0	0	0	0	0	0	4	Completed Jan 2021; forecast completion was 2019/2020
	14/0403	582031	215380	Complete	Witham	Witham North	Land adjacent 32 Albert Road	0	1	0	0	0	0	0	0	0	0	0	0	0	0	0	0	1	Demolition of garage, erection of dwelling
RIV2H	15/0799	582749	216213	Complete	d Witham	Witham North	Phase 1 NE Witham Growth Location, East of Forest Road	71	43	85	23	0	0	0	0	0	0	0	0	0	0	0	0	222	Developer Bellway Homes. 222 total. Hybrid permission for 370 homes : (i) full permission for 222 and (ii) outline permission for up to 148. Forecast delivery rate 50 dpa from 2017/18 with final 22 in 2021/2022; completion of site was earlier than forecast by 1 year.
	19/1230/FUL 20/01055/DAC	581961	215512	Complete	d Witham	Witham North	55 Braintree Road	0	0	0	1	0	0	0	0	0	0	0	0	0	0	0	0	1	Post Plan submission windfall. Conversion of 1 dwelling to 2, net gain +1; work started 01.01.2020; completed 10.09.2020
	BTE/14/0917	582394	213042	Complete		Witham South	Land adjacent 12 Chantry View	0	0	1	0	0	0	0	0	0	0	0	0	0	0	0	0	1	Based Block and Lastracian and Mall
	17/0622/FUL	581470	214539		d Witham	Witham West	Land adjacent 18 Highfields Road	0	0	0	1	0	0	0	0	0	0	0	0	0	0	0	0	1	Post Plan submission windfall. Post Plan submission windfall. Change of use from shop to 2 flats;
	19/1986/COUPA	581447	214995	Complete		Witham West	Aviva 80 Chelmer Road	0	0	0	2	0	0	0	0	0	0	0	0	0	0	0	0	2	occupied by June 2020
	16/2191/COUPA BTE/17/1958/FUL	581442 575981	215002 238328	Complete	d Witham d Great Yeldham	Witham West Yeldham	Rafi News 82 Chelmer Road The Police Station High Street	0	1 8	0	0	0	0	0	0	0	0	0	0	0	0	0	0	1	Conversion from retail via Prior Approval Post Plan submission windfall.
	18/0992/FUL 19/1626/NMA 19/00915/VAR				d Great Yeldham		Barn at Brook Farm Cottage Tilbury Road	0	0	0	1	0	0	0	0	0	0	0	0	0	0	0	0	1	Post Plan submission windfall. Conversion of barn to residential, granted 5.12.2018
	18/0668/COUPA	575213	239001	Complete	d Great Yeldham	Yeldham	Mannscross Stables Stambourne Road	0	0	0	1	0	0	0	0	0	0	0	0	0	0	0	0	1	Post Plan submission windfall. Change of use from stable workshop
	18/01386/FUL 17/0350/FUL	576264	238545			Yeldham	Land adjacent 24 Carleton Close	0	0	0	1	0	0	0	0	0	0	0	0	0	0	0	0	1	Custom build development
	BTE/15/1380	570940	238899	Complete	d Stambourne	Yeldham	Land adj Penfields Chapel End Way	3	0	0	0	0	0	0	0	0	0	0	0	0	0	0	0	3	Completed 2 years earlier than forecast
	BTE/17/0736 BTE/18/00632/FUL	571176	239050	Complete	d Stambourne	Yeldham	Lavender Barn/Post Mill Barn Mill Road	0	1	0	0	0	0	0	0	0	0	0	0	0	0	0	0	1	Post Plan submission windfall.
	10/1438	573465	237275	Completed	Toppesfield	Yeldham	Unit 3 The Stables Berwick Hall Farm Barns Park Lane	0	0	0	1	0	0	0	0	0	0	0	0	0	0	0	0	1	Conversion completed Feb 2021; Forecast completion was 2017/18. Of the permitted dwellings from conversion of the barns, 2 had been converted earlier and this was the remaining conversion
							Total dwellings completed on completed sites	493	353	513	315	0	0	0	0	0	0	0	0	0	0	0	0	1674	
										-	-	-	-	-	-	-	-	-	-		-	-	-	-	_
Under const	ruction																								
001130	18/1260 18/01973/DAC	577321	224164	Under	Braintree	Bocking Blackwater	Land adj 52 Gilbert Way	0	0	0	0	1	0	0	0	0	0	0	0	0	0	0	0	1	Forecast completion was 2018/19, revised plans approved (construction
	15/1613/EUI	577982	227340	constructio Under	n Llink Comett	Bocking North	Conversion of Water Tower, land south of			0	0	4	0	0	0	0			0		0	0	0		commenced June 2020) Nearing completion, Submission Plan 2017 forecast completion was 2018/19

Under const	ruction																								
	18/1260 18/01973/DAC	577321	224164	Under construction	Braintree	Bocking Blackwater	Land adj 52 Gilbert Way	0	0	0	0	1	0	0	0	0	0	0	0	0	0	0	0	1	Forecast completion was 2018/19, revised plans approved (construction commenced June 2020)
	15/1613/FUL	577982	227340	Under construction	High Garrett	Bocking North	Conversion of Water Tower, land south of Three Counties Crematorium, Halstead Road	0	0	0	0	1	0	0	0	0	0	0	0	0	0	0	0	1	Nearing completion. Submission Plan 2017 forecast completion was 2018/19
BOCN 134	15/1584	575872	224826	Under construction	Braintree	Bocking North	Polly's Field, Land at Church Lane Bocking (sheltered housing)	0	0	0	0	99	0	0	0	0	0	0	0	0	0	0	0	99	Elderly persons sheltered housing, Abbeyfield Society. Developer has advised work is on course for planned completion early 2022. Submission Plan 2017 forecast completion 2019/20
	20/00497/FUL	577470	226870	Under construction	Braintree	Bocking North	Land south of High Garrett House High Garrett	0	0	0	0	0	0	1	0	0	0	0	0	0	0	0	0	1	Post Plan submission windfall.
BOCS 140	17/1973/FUL	574156	223030	Under construction	Braintree	Bocking South	Rayne Gardens, north of Rayne Road	0	5	53	49	20	0	0	0	0	0	0	0	0	0	0	0	127	Developer Redrow Homes. At SDLP had outline permission for up to 136 dwellings, and forecast was 15, 30, 30, 30, 31. Reserved Matters were approved for 127, reduction of 9. Includes 38 affordable homes. Sales launched June 2018. As at end March 2021, 107 completed compared to Submission Plan forecast of 105.
	17/1337/COUPA	575572	223205	Under construction	Braintree	Bocking South	The Old Coach House 22A Rayne Road	0	0	0	0	0	1	0	0	0	0	0	0	0	0	0	0	1	See BC/20/00488/MUL, this site and Gordon House, submitted June 2020, developer Karlin Homes
BRC6H	17/0182/COUPA 19/0733/FUL 20/00994/DAC	575562	223191	Under construction	Braintree	Bocking South	Gordon House and Land to rear, 22 Rayne Road	0	0	0	0	4	9	0	0	0	0	0	0	0	0	0	0	13	At Submission Plan 2017 was conversion to 4 dwellings and completion forecast 2019/20, now being developed in conjunction with permission for 9 new build as a more comprehensive scheme

Local Plan Site Allocation reference	Planning Application reference	OS Grid Ref Easting	OS Grid Ref Northing	Planning Status	Parish	Ward	Name and address of site	Actual 2017/18	Actual 2018/19	Actual 2019/20	Actual 2020/21	2021/22	2022/23	2023/24	2024/25	2025/26	2026/27	2027/28	2028/29	2029/30	2030/31	2031/32	2032/33	Total Identified Supply 2017-2033	Notes
						-																			
	06/1210	576555	222961	Under construction	Braintree	Braintree Central & Beckers Grn	Land to rear of 17-19 Manor Street	0	0	0	0	0	0	0	0	0	0	0	0	0	0	0	0	0	Proposal was for development of 4 flats in car park area; commenced with foundations inspection August 2009 but np progress and development of site appears to have stalled; updated trajectory does not include supply from the site.
	11/0348 12/00089/PLD	575852	222793	Under construction	Braintree	Braintree Central & Beckers Grn	Land rear of 68-70 South Street	0	0	0	0	0	0	0	4	0	0	0	0	0	0	0	0	4	Under construction (access road upgraded; LDC obtained confirming development commenced). At Submission Plan 2017 forecast completion was 2020/21.
	16/0848	577373	223387	Under construction	Braintree	Braintree Central & Beckers Grn	136a Bartram Avenue North	0	0	0	0	1	0	0	0	0	0	0	0	0	0	0	0	1	At Submission Plan 2017 forecast completion was 2017/18.
	14/0676 20/01667/DAC 20/01528/NMA	577621	222692	Under construction	Braintree	Braintree Central & Beckers Grn	Land at Leywood Close	0	0	0	0	0	14	0	0	0	0	0	0	0	0	0	0	14	Sheltered housing, 14 apartments. Work started 24 August 2017. At Submission Plan 2017 forecast completion was 2018/19; development appeared to have stalled but now recommencing with approval in 2020 of non material amendment to approved plans and discharge of conditions. Developer Cassek Limited, hopes to complete in Q1 2022/2023.
	19/0930/FUL	577060	222823	Under	Braintree	Braintree Central & Beckers Grn	Land to rear of 34-38 Clockhouse Way	0	0	0	0	1	0	0	0	0	0	0	0	0	0	0	0	1	Post Plan submission windfall permission. Erection of bungalow, nearing completion
	18/0601/FUL	575671	223174	Under	Braintree	Braintree Central &	13-17 Bank Street	0	0	0	0	6	0	0	0	0	0	0	0	0	0	0	0	6	Post Plan submission windfall permission. Conversion of upper floors
	19/01131/VAR	010011	220114	construction	n Brainace	Beckers Grn		°	, in the second	, in the second		Ŭ								· ·				Ŭ	from commercial use that was ancillary to ground floor retail Post Plan submission windfall permission. 3 from conversion of first
	18/0204 19/01207/VAR 15/1366/OUT	575646	223039	Under constructior	Braintree	Braintree Central & Beckers Grn	76-78 High Street	0	0	0	0	7	0	0	0	0	0	0	0	0	0	0	0	7	floor offices/storage and 4 new build in grounds (now under construction, see BTE/19/01207/VAR
BCBG 144	18/0613/REM 17/02045/VAR 18/01148/VAR 19/01416/DAC 20/01821/DAC 20/02075/DAC	576577	223137	Under construction	Braintree	Braintree Central & Beckers Grn	Carier Business Park East Street	0	0	0	13	61	0	0	0	0	0	0	0	0	0	0	0	74	Developer Myriad Housing Ltd. 13 plots reported completed by March 2021 and all remaining plots under construction. At Submission Plan 2017 site was without permission, outline application with Resolution to Grant; forecast completions 14 in 2019/20, 40 in 2020/21, 20 in 2021/22. Site still expected to complete by March 2022.
BRC 5RTC	18/01337/FUL 20/0254/NMA 20/00674/DAC BRC 5RTC	575899	223003	Under constructior	Braintree	Braintree Central & Beckers Grn	Land rear of Braintree Town Hall Centre	0	0	0	0	0	35	0	0	0	0	0	0	0	0	0	0	35	Not included in Submission Plan 2017 trajectory; mixed use comprehensive development allocation, residential element not known at that stage. Mixed use scheme to include health facility, hotel, pharmacy, bus interchange and car parking. Approved at Planning Committee 12.03.2019, decision issued 4.4.2019. 31 by new build and 4 from conversion.
	18/1434/FUL 19/1677/VAR	576082	223051	Under construction	Braintree	Braintree Central & Beckers Grn	The Golden Lion 69-71 Manor Street	0	0	0	0	3	0	0	0	0	0	0	0	0	0	0	0	3	Post Plan submission windfall permission. Conversion of former PH; DAC confirms started in 2019, completion expected end April 2021
	19/0500/FUL	575966	222721	Under construction	Braintree	Braintree Central & Beckers Grn	Land at 40 Station Road	0	0	0	0	1	0	0	0	0	0	0	0	0	0	0	0	1	Post Plan submission windfall permission.
	20/00332/FUL 20/00977/DAC 20/02120/FUL	575758	223074	Under constructior	Braintree	Braintree Central & Beckers Grn	First floor above Braintree Pharmacy 10 Great Square	0	0	0	0	1	0	0	0	0	0	0	0	0	0	0	0	1	Post Plan submission windfall permission. Work started 1 June 2020
	16/1887	576298	222126	Under constructior	Braintree	Braintree South	54 Beadon Drive	0	0	0	0	1	0	0	0	0	0	0	0	0	0	0	0	1	Post Plan submission windfall permission, allowed on appeal 29.09.2017. Conversion of 1 dwelling to 2; net gain +1. Commenced June 2019.
	19/02325/FUL	576375	222399	Under constructior	Braintree	Braintree South	Adjacent 31 Skitts Hill	0	0	0	0	1	0	0	0	0	0	0	0	0	0	0	0	1	Post Plan submission windfall permission. Nearing completion
	20/00083/FUL	576390	221898	Under construction	Braintree	Braintree South	Adj 29 Park Drive	0	0	0	0	0	1	0	0	0	0	0	0	0	0	0	0	1	Post Plan submission windfall permission.
	20/00655/OUT 20/01627/REM	575952	222676	Under construction	Braintree	Braintree South	Flitch End St Johns Avenue	0	0	0	0	8	0	0	0	0	0	0	0	0	0	0	0	8	Post Plan submission windfall permission. Site area stated as 0.02 ha
	20/00199/FUL	575991	221989	Under construction	Braintree	Braintree South	22 Challis Lane	0	0	0	0	0	1	0	0	0	0	0	0	0	0	0	0	1	Post Plan submission windfall permission. Conversion of 1 dwelling to 2
	17/1428 20/01773/DAC	576172	221737	Under	Braintree	Braintree South	Garage site at Chaucer Crescent	0	0	0	0	3	0	0	0	0	0	0	0	0	0	0	0	3	Post Plan submission windfall permission. Social rented bungalows
	18/1646/COUPA 19/1346/FUL 20/00361/DAC	570396	240369	Under constructior	Birdbrook	Bumpstead	Wash Farm Finkle Green Birdbrook	0	0	0	0	0	1	0	0	0	0	0	0	0	0	0	0	1	Post Plan submission windfall permission. Change of use from storage and distribution; commenced January 2021
	09/1300 16/1658 21/00039/NMA 16/01824/VAR 21/00634/FUL	564543	241320	Under construction	Helions Bumpstead	Bumpstead	Barn at Helions Farm Sages End Road	0	0	0	0	0	2	1	0	0	0	0	0	0	0	0	0	3	Capacity increased by 1 in revised plans, completion of previously approved 2 dwellings delayed from Submission Plan 2017 forecast 2017/18. Current application submitted for sub division of a large dwelling to create 2 (bringing the total to 4), pending consideration, 21/00634/FUL. The covering letter to the current application indicates that the new dwellings are substantially/two thirds complete.
	11/0949	569750	242064	Under construction	Steeple Bumpstead	Bumpstead	Rylands Farm Barn, Broad Green	0	0	0	0	0	0	0	1	0	0	0	0	0	0	0	0	1	Barn conversion. Submission Plan 2017 forecast completion 2017/18
STEB 395	18/00408/FUL 20/01192/DAC 21/01067/DAC	567684	241094	Under construction	Steeple Bumpstead	Bumpstead	Land South of Freezes Farm, North Street/Water Lane	0	0	0	0	0	28	0	0	0	0	0	0	0	0	0	0	28	Submission Plan trajectory 2017 estimated capacity of 25 and forecast completions 5 in 2020/21 and 20 in 2021/22. Full planning application for 28 dwellings granted with S106 signed 06.05.2020. Construction began 01.03.2021.
	12/1034	582399	222206	Under construction	Bradwell	Coggeshall	Bradwell Trout Farm The Slades Cuthedge Lane	0	0	0	0	1	0	0	0	0	0	0	0	0	0	0	0	1	Submission Plan 2017 completion was forecast for 2017/18
	17/1293 19/01975/FUL	581793	222225	Under construction	Bradwell	Coggeshall	Bradwell Hall Farm Barns, Barn B Church Road	0	0	0	0	1	0	0	0	0	0	0	0	0	0	0	0	1	Part of a group of barn conversions development; at 2017 Submission Plan was forecast 0, 0, 2: first completion was 1 year earlier, completions in Year 2 did not occur but revised plans agreed and capacity increased by 1 from subsequent permissions; second barn (Barn C) completed 2020/21 (1 year after forecast) and the now third barn is under construction and expected to be completed 2021/22.
	17/2242	580862	222471	Under construction	Bradwell	Coggeshall	The Old Dairy Church Road	0	0	0	0	0	0	1	0	0	0	0	0	0	0	0	0	1	Post Plan submission windfall permission. Conversion from previous commercial use
	15/01494/FUL 17/00772/VAR 17/1869	581881	225111	Under construction	Bradwell	Coggeshall	Barn at Woodhouse, Compasses Road Pattiswick	0	0	0	0	1	0	0	0	0	0	0	0	0	0	0	0	1	Submission Plan 2017 forecast completion 2017/18. Was ready for occupation March 2020 but extension of time on completion certificate to remedy defects; self build project. Completed 1 April 2021
	19/1801/FUL 20/0628/DAC	579992	223196	Under constructior	Bradwell	Coggeshall	Corner Bungalow Hollies Road	0	0	0	0	0	0	0	0	0	0	0	0	0	0	0	0	0	Post Plan submission windfall permission, but redevelopment, nil net gain, new dwelling expected to be completed by March 2022, self build project
	15/0370 20/01462/FUL	582409	226422	Under construction	Coggeshall	Coggeshall	Barn at Great Nuntys Nuntys Lane	0	0	0	0	0	0	0	0	0	1	0	0	0	0	0	0	1	Was forecast to be completed 2019/20; work started but barn collapsed; current application for Change of use of barn and re-construction of collapsed barns to form 2 x 4 and 1 x 5 bedroomed two-storey detached residential dwellings (net 3 units), pending consideration
	12/1600	583279	221679	Under	Coggeshall	Coggeshall	Stablehands Cottage adj Curds Hall Farmhouse Cut Hedge Lane Kelvedon Road	0	0	0	0	1	0	0	0	0	0	0	0	0	0	0	0	1	Was forecast to be completed 2017/18. Conversion of former hunting lodge
	12/0174	584697	222790	Construction Under	Coggeshall	Coggeshall	Farmhouse Cut Hedge Lane Kelvedon Road The Old Mill House 55 Robinsbridge Road	0	0	0	0	1	0	0	0	0	0	0	0	0	0	0	0	1	Redevelopment of dwelling; demolition February 2016, new home under
	<u> </u>			construction			gg	-	-		<u> </u>	1	-	I					-	-	-	1	1	I	construction; Was forecast to be completed 2017/18

Local Plan Site Allocation reference	Planning Application reference	OS Grid Ref Easting	OS Grid Ref Northing	Planning Status	Parish	Ward	Name and address of site	Actual 2017/18	Actual 2018/19	Actual 2019/20	Actual 2020/21	2021/22	2022/23	2023/24	2024/25	2025/26	2026/27	2027/28	2028/29	2029/30	2030/31	2031/32	2032/33	Total Identified Supply 2017-2033	Notes
				Under	1	1			1	1	1	1	1	1	1	1	1	1		1		1	1		Vineyard centre completed, but dwelling that was part of the same permission
	10/1121 18/01755/FUL 14/0115 20/00719/FUL	584540	222417	construction Under	Coggeshall	Coggeshall	The Vineyard West Street	0	0	0	0	0	0	1	0	0	0	0	0	0	0	0	0	1	is not yet built. Submission Plan 2017 trajectory forecast to be completed 2017/18; Self
	20/02064/DAC	584264	222719	construction	Coggeshall	Coggeshall	Barn B Highfields Farm	0	0	0	0	1	0	0	0	0	0	0	0	0	0	0	0	1	build/custom build project. Was forecast to be completed 2017/18; site commenced under BTE/15/0027
	18/0139 15/0027/COUPA	584218	222641	Under construction	Coggeshall	Coggeshall	Plots 1 and 2, conversion of Barn C at Highfields Farm West Street	0	0	0	1	1	0	0	0	0	0	0	0	0	0	0	0	2	but revised plans submitted BTE/18/0139/FUL, conversion to 2 dwellings increasing capacity by 1; approved May 2018; conversion to 2 dwellings. Development now nearing completion, self build project.
	14/1297	583245	221723	Under construction	Coggeshall	Coggeshall	Curds Hall Farm Cut Hedge Lane Kelvedon Rd	0	0	0	0	4	0	0	0	0	0	0	0	0	0	0	0	4	Was forecast to be 2 completions 2018/19 and 2 in 2019/20
	18/220/COUPA	583212	221649	Under construction	Coggeshall	Coggeshall	Curds Hall Farm Dutch Barn Cut Hedge Lane Kelvedon Rd	0	0	0	0	3	0	0	0	0	0	0	0	0	0	0	0	3	Post Plan submission windfall permission, via prior approval
COGG 506	17/00359/OUT 19/01047/REM 20/00560/NMA 19/01707/DAC	584247	222335	Under construction	Coggeshall	Coggeshall	Dutch Nursery West Street	0	0	0	0	48	0	0	0	0	0	0	0	0	0	0	0	48	At Submission Plan 2017 capacity estimated at 60, and forecast of 10 completions 2020/21 and 50 in 2021/22. Subsequent application and permission was for 48 dwellings, Includes 19 affordable homes. Commenced 20 January 2020, all plots under construction and completion of development expected 2021/22 as forecast.
	BC/20/00533/MULBN	585154	222822	Under construction	Coggeshall	Coggeshall	33-35 Queen Street	0	0	0	0	-1	0	0	0	0	0	0	0	0	0	0	0	-1	Post Plan submission windfall permission, net loss. Conversion of 2 dwellings to 1
	17/1406	579712	225520	Under construction	Stisted	Coggeshall	Glebe Barns Rectory Road	0	0	0	0	0	0	0	1	0	0	0	0	0	0	0	0	1	Post Plan submission windfall permission. Self build/custom build project
	15/00914/FUL 21/00779/DAC	580737	234756	Under construction		Gosfield & Greenstead Green	Highview Church Street	0	0	0	0	0	o	0	1	1	0	0	0	0	0	0	0	2	Redevelopment of dwelling and erection of 2 dwellings in part garden, Submission Plan trajectory forecast to be completed 2018/2020. Redevelopment of dwelling and erection of 2 dwellings in part garden. Building Control Initial Notice submitted for first dwelling BC/16/00451/IN - redevelopment of Treeways, which is under construction; Initial Notice amended 2 February 2021; development reactivated. Discharge of conditions recently submitted for the two dwellings and a non material amendment application is to be submitted shortly; Buildings Regs Initial Notice submitted 21/00193/IN, developer Seven Developments Ltd
	15/0367	581444	227879	Under construction	Greenstead Green	Gosfield & Greenstead Green	Old Thatch Ravens Hall Road	0	0	0	0	0	0	0	0	0	0	0	0	0	0	0	0	0	Redevelopment of dwelling; nil net gain. Building Control Initial Notice reference BC/18/00358/IN. Self build/custom build project.
	11/0821 17/0616	582962	236531	Under construction	Wickham St Paul	Gosfield & Greenstead Green	Shellards Farm Barn Shellards Lane	0	0	0	0	1	0	0	0	0	0	0	0	0	0	0	0	1	Submission Plan 2017 forecast completion 2017/18; site is under construction under revised plans
	16/0168 18/01447/VAR 19/00172/VAR	576875	220600	Under construction	Black Notley	Great Notley and Black Notley	65 Brain Valley Avenue	0	0	0	0	0	0	0	1	0	0	0	0	0	0	0	0	1	Redevelopment, erection 2 new homes; current application to vary plans 19/00172/VAR
	19/1500/FUL	574597	220384	Under construction	Black Notley	Great Notley & Black Notley	The Barn Bakers Lane	0	0	0	0	0	1	0	0	0	0	0	0	0	0	0	0	1	Conversion of swimming pool outbuilding; Post Plan submission windfall permission.
GNBN 264	15/1193/FUL	574812	222182	Under construction	Great Notley	Notley	Land between London Road, Pods Brook and A120	0	0	42	38	57	34	44	0	0	0	0	0	0	0	0	0	215	Developer Countryside Properties. At Submission Plan 2017 site was a draft site allocation with a Resolution to Grant; forecast completions 0,0,0,0,25, 50 50, 50, 40. Completions started 2 years earlier than forecast and total 80 compared with forecast 0 by March 2021. 84 plots under construction March 2021.
	18/0975/FUL	573350	222239	Under construction	Braintree	Great Notley and Black Notley	Adjacent Kenella Braintree Green	0	0	0	0	1	0	0	0	0	0	0	0	0	0	0	0	1	Post Plan submission windfall permission.
GRN7X/ GNBN262	18/00635/FUL 20/0349/VAR	575044	221992	Under construction	Great Notley	Great Notley & Black Notley	Land adjacent Malting Cottage 106 London Rd	0	0	0	2	3	0	0	0	0	0	0	0	0	0	0	0	5	Post Plan submission windfall. Plots 4 and 5 completed Aug 2020
	15/00176/FUL 20/00383/VAR	574187	220169	Under construction	Great Notley	Great Notley & Black Notley	Highfields 224 London Road Great Notley	0	0	0	0	5	0	0	0	0	0	0	0	0	0	0	0	5	Demolition of 1 dwelling an erection of 6 dwellings, net gain 5. At Submission Plan 2017 the site was with full permission not yet started, and the trajectory forecast was 5 completion in 2018/19. Various applications to vary the plans were submitted and withdrawn before a Variation application was approved in August 2020; the site is under construction.
	19/1157/FUL	574532	220996	Under construction	Great Notley	Great Notley and Black Notley	Land adjacent 5 Coniston Close	0	0	0	0	1	0	0	0	0	0	0	0	0	0	0	0	1	Post Plan submission windfall permission. Construction started Jan 2020
HAS2	BTE/14/0171 BTE/15/0328 BTE/16/1577	581516	229783	Under construction	Halstead	Halstead St Andrews	Balls Chase/Tidings Hill, Ozier Field and Stanstead Road	1	12	6	3	1	0	0	0	0	0	0	0	0	0	0	0	23	Submission Plan forecast completions 4; 4; 5; 5; 5; 4; 4; 3. This is part of a large complex site (most of which is now built), developed over many years and with overlapping permissions, developed incrementally in parcels. There may be some limited additional potential on land not currently in ownership of developer but given the uncertainty the current trajectory has excluded that land, hence some reduction in capacity. Revised plans were agreed for 4 plots, construction on these 4 started July 2019 (plots A, B and D completed; Plot C under construction).
	05/0740	581222	231796	Under construction	Halstead	Halstead St Andrews	The Stables The Howe Howe Chase	0	0	0	0	0	0	0	2	0	0	0	0	0	0	0	0	2	Conversion of stables into 2 dwellings; Submission Plan trajectory 2017 forecast completion in 2019/20. Appears to have stalled; Building Control
	17/1418	581471	230669	Under	Halstead	Halstead St Andrews	First and second floors 7a High Street	0	0	0	0	2	0	0	0	0	0	0	0	0	0	0	0	2	records show last inspection 2008. Post Plan submission windfall permission. Change of use 1st floor flat & offices above to residential on 1st floor, 2 flats 2nd floor
	16/1973/FUL 19/1991/VAR	581492	230759	Under construction	Halstead	Halstead St Andrews	3 Market Hill and land to the rear	0	0	0	0	4	1	0	0	0	0	0	0	0	0	0	0	5	Was forecast to be 6 dwellings completed in 2019/20; revised plans amended site boundary and proposed development. Conversion of existing workshop into an apartment is not yet started; conversion of the existing building at 3 Market Hill to 4 flats is nearing completion. Erection of 2 dwellings permitted under BTE/17/0725 part supersedes the 2016 planning application and so is
	15/01095/FUL 17/0638 18/1276/FUL 18/0026/FUL	581940	230584	Under construction	Halstead	Halstead St Andrews	Land adjacent 85 Colchester Road	0	0	5	0	4	0	0	0	0	0	0	0	0	0	0	0	9	now listed separately. Submission Plan trajectory forecast to be completed 2018/19 with a capacity of 5; revised plans increased total capacity to 9. Terrace B (5 dwellings) completed, one year later than forecast; the additional 4 dwellings (allowed or appeal) are under construction.
GGHR 283 HASA 293	17/0575/OUT 18/1749/FUL 19/01391/VAR	582271	231477	Under construction	Halstead	Halstead St Andrews	Land east of Sudbury Road	0	0	0	66	52	50	50	0	0	0	0	0	0	0	0	0	218	Post Plan submission windfall. Developer Bellway Homes. approved in principle 26 Feb 2019 Planning Committee subject to signing of S106 Agreement, plot commencements began 2 April 2019 following on from construction access in place. Full permission issued with S106 June 2019. 66 plots completed, 117 plots under construction at 31 March 2021; a further 10 plots were reported completed on 1 April 2021
	19/1861/FUL	582356	230475	Under construction	Halstead	Halstead St Andrews	The Lewises Fenn Road	0	0	0	0	0	1	0	0	0	0	0	0	0	0	0	0	1	Post Plan submission windfall. Conversion of 1 dwelling to 2; net gain +1.
	19/00752/FUL	582507	230105	Under	Halstead	Halstead St Andrews	Brook Farm House Colchester Road	0	0	0	0	1	0	0	0	0	0	0	0	0	0	0	0	1	Post Plan submission windfall. Conversion of outbuilding, allowed on appeal 08.04.2020
	19/01940/FUL	581255	230520	Under construction	Halstead	Halstead St Andrews	First floor above 99 High Street	0	0	0	0	2	0	0	0	0	0	0	0	0	0	0	0	2	Post Plan submission windfall. Conversion from retail
	18/1550/FUL	581636	230711	Under construction	Halstead	Halstead St Andrews	Bartholemew House Colchester Road	0	0	0	0	4	0	0	0	0	0	0	0	0	0	0	0	4	Post Plan submission windfall. Conversion to 5 flats, net gain 4

Local Plan Site Allocation reference	Planning Application reference	OS Grid Ref Easting	OS Grid Ref Northing	Planning Status	Parish	Ward	Name and address of site	Actual 2017/18	Actual 2018/19	Actual 2019/20	Actual 2020/21	2021/22	2022/23	2023/24	2024/25	2025/26	2026/27	2027/28	2028/29	2029/30	2030/31	2031/32	2032/33	Total Identified Supply 2017-2033	Notes
	18/1971/FUL 20/00855/DAC	581284	230755	Under	Halstead	Halstead St Andrews	Land at Francombe Upper Chapel Street	0	0	0	0	1	0	0	0	0	0	0	0	0	0	0	0	1	Post Plan submission windfall. Nearing completion
	20/00908/VAR 18/1119/FUL 20/02124/NMA	581503	230175	Under construction	Halstead	Halstead Trinity	Phase 1, Plc Hunwick Ltd site Kings Road	0	0	0	0	7	0	0	0	0	0	0	0	0	0	0	0	7	Not included in 2017 Submission Plan trajectory (comprehensive development area allocation, residential element not known at that stage). Plots 1-6 under construction, commenced Nov 2020 and currently foundations and drainage inspection. Current outline application pending determination on adjacent (larger) part of former Hunwicks site for mixed use including 21 dwellings and commercial, 19/02304/OUT, due to go to 2 March 2021 Planning Committee with officer recommendation for Resolution to Grant (s106).
GGHR 307	14/1580 17/1952	580550	229585	Under construction	Halstead	Halstead Trinity	Oakwood Hill Phase 1 Land south of Oak Road Halstead	0	39	78	54	12	0	0	0	0	0	0	0	0	0	0	0	183	Site had outline permission for up to 292; now divided into 2 phases, for 183 and 100, plus 5 additional plots on land previously proposed for non residential development (see below). Forecast for the overall site was 0, 25, 50, 50, 50, 50, 50, 17, combined actual delivery has been faster at 0, 50, 136, 82 - so actual 2017-2021 was 268 compared to forecast of 125. Developer of this phase Bloor Homes. Nearing completion, remaining plots are all under construction.
	19/2330/FUL	580574	229654	Under construction	Halstead	Halstead Trinity	Land South West Of Oak Road Halstead	0	0	0	0	5	0	0	0	0	0	0	0	0	0	0	0	5	Post Plan submission windfall. Developer Bloor Homes; plots 184-188 as part of larger Oak Road site, revised plans changed proposal from non residential to 5 additional dwellings. Commenced Oct 2020
GGHR 307	17/1665	580550	229585	Under construction	Halstead	Halstead Trinity	St Andrews Gate Phase 2 Land south of Oak Road Halstead	0	11	58	28	3	0	0	0	0	0	0	0	0	0	0	0	100	Phase 2 of the outline consent for Land South of Oak Road (see above). Developer David Wilson Homes/Barratt Homes. Nearing completion; remaining plots are under construction and expected to be completed imminently. Site had outline permission for up to 292; now divided into 2 phases, for 183 and 100, plus 5 additional plots on land previously proposed for non residential development (see above). Forecast for the overall site was 0, 25, 50, 50, 50, 50, 50, 17, combined actual delivery has been faster at 0, 50, 136, 82 so actual 2017-2021 was 268 compared to forecast of 125. Nearing completion, remaining plots are all under construction.
	BTE/15/1349	580603	230605	Under construction	Halstead	Halstead Trinity	Site of 83 Chapel Hill	-1	0	0	0	0	1	0	0	0	0	0	0	0	0	0	0	0	Permission was for redevelopment with nil net change. Subsequently, Full permission for 5 dwellings adjacent to the new dwelling plot was granted 02.03.2021 (18/0509/OUT 20/01483/FUL, not started); this permission also modified BTE/15/1349 for redevelopment of dwelling, on order to better accommodate the additional 5 dwellings - 6 in total with this site. Existing dwelling demolished.
	17/1340/FUL 20/01722/DAC	581046	230530	Under construction	Halstead	Halstead Trinity	28-30 Trinity Street	0	0	0	0	0	6	0	0	0	0	0	0	0	0	0	0	6	Post Plan submission windfall. Work started Feb 2020; developer hopes to complete Q1 2022/23.
	13/0641	579773	212242	Under construction	Hatfield Peverel	Hatfield Peverel & Terling	Witham Field Farm Witham Road	0	0	0	0	0	0	1	0	0	0	0	0	0	0	0	0	1	Demolition of dwelling, erection of new dwelling; nil net change, demolition taken place, new dwelling was forecast completion 2017/18
HATF313	17/0973/FUL 19/01900/NMA	578776	211835	Under construction	Hatfield Peverel	Hatfield Peverel & Terling	Sorrells Field Bury Lane ("Mulberry Green")	0	0	0	3	35	12	0	0	0	0	0	0	0	0	0	0	50	Resolution to Grant (s106) 8 May 2018. Granted with signing of S106 November 2018. At Submission Plan site was without permission and completions forecast 20 in 2020/21, 25 in 2021/22. Completions started January 2021; 3 completed and 47 plots under construction March 2021
HATF 608	16/2096/OUT 19/0494/REM	578768	212021	Under construction	Hatfield Peverel	Hatfield Peverel & Terling	Former Arla Dairy Site (Hatfield Grove)	0	0	0	14	62	55	14	0	0	0	0	0	0	0	0	0	145	Developer Bellway Homes. Reserved matters approved 12.02.2020. Plot construction started January 2020; At Submission Plan 2017, the site was without permission and completions forecast 42 in 2021/22, 50 in 2023/24 and 50 in 2024/25; development is ahead of forecast, 14 plots completed 2020/21, 66 plots under construction March 2021.
	19/02248/FUL	579115	211578	Under construction	Hatfield Peverel	Hatfield Peverel & Terling	42 St Andrew's Road	0	0	0	0	0	1	0	0	0	0	0	0	0	0	0	0	1	Post Plan submission windfall.
	15/0403	577805	235580	Under construction	Castle Hedingham	Hedingham	Nunnery Barns Nunnery Farm Nunnery Street	0	0	0	0	0	2	0	0	0	0	0	0	0	0	0	0	2	Forecast completion was 2018/19
	04/1469	577908	234301	Under construction	Sible Hedingham	Hedingham	Adj The Village Hall	1	0	0	2	1	1	1	1	0	0	0	0	0	0	0	0	7	Forecast completions 1 dpa 2017/18 to 2021/22
	15/0662	577747	233949	Under construction	Sible Hedingham	Hedingham	Greenoaks, 83A Alexandra Rd	0	0	0	0	1	0	0	0	0	0	0	0	0	0	0	0	1	Self build/custom build project. Forecast completion was 2017/18
	15/1598, 1599, 1600 and	577783	234190	Under	Sible Hedingham	Hedingham	St Peter's View Rectory Meadow	0	0	1	1	2	2	1	0	0	0	0	0	0	0	0	0	7	Forecast completions 7 in Year 2, actual started with 1 in Yr. 3
	16/0238/FUL 18/02212/FUL	578230	232141	Under	Sible Hedingham	Hedingham	Barn at Hole Farm Braintree Road	0	0	0	0	1	0	0	0	0	0	0	0	0	0	0	0	1	Forecast completion was 2018/19
	17/0026 18/00824/FUL 21/00153/FUL	577788	233432	Under construction	Sible Hedingham	Hedingham	Cobbs Fenn	0	0	0	0	1	0	0	0	0	0	0	0	0	0	0	0	1	Forecast completion was 2019/20; progress not straightforward as several proposed revised plans, including an appeal, as the development has progressed.
	16/0569/OUT 19/01222/REM	587407	219587	Under construction	Feering	Kelvedon & Feering	Land north east of Inworth Road (Part of Strategic Growth Location Land south of Feering/west of A12)	0	0	0	7	59	60	36	0	0	0	0	0	0	0	0	0	162	Developer Bloor Homes. Reserved Matters approved 08.06.2020 for 162 dwellings (includes 65 affordable); plot commencements started 17 June 2020. At Submission Plan 2017 was part of larger site without permission with completions not forecast to start until 2024/25; 7 plots completed and 68 under construction at March 2021.
	11/1638	585779	218512	Under construction	Kelvedon	Kelvedon & Feering	Outbuilding at The Red House Church Street	0	0	0	0	0	1	0	0	0	0	0	0	0	0	0	0	1	Forecast completion was 2017/18
	15/1501 19/00252/FUL	585949	218444	Under	Kelvedon	Kelvedon & Feering	4, 6 and 8 High Street	0	0	0	0	3	0	0	0	0	0	0	0	0	0	0	0	3	Forecast completion was 2018/19; Completion expected Q1 2021/22
	16/0263	569891	227091	Under	Bardfield Saling	Rayne	Kitchen Farm Bardfield Road	0	0	0	0	0	1	0	0	0	0	0	0	0	0	0	0	1	Forecast completion was 2018/19
	15/0613	572969	222611	Under	Rayne	Rayne	Land rear of 8 The Street	0	0	0	0	0	0	1	0	0	0	0	0	0	0	0	0	1	Forecast completion was 2017/18; Self build project
	16/0636	572212	222179	Under	Rayne	Rayne	Little Sandyhurst Gatewoods Lane	0	0	0	0	0	0	0	0	0	0	0	0	0	0	0	0	0	Redevelopment; nil net gain. Building Control Initial Notice submitted BC/18/00461/IN
	17/01372/COUPA	572034	222524	Under	Ravne	Rayne	King & Co. Dunmow Road	0	0	0	2	1	2	0	0	0	0	0	0	0	0	0	0	5	Post Plan submission windfall permission. 2 complete, 1 under
	19/1259/COUPA BTE/16/1693 BTE/17/2201/FUL	577740	221258	Under construction	Cressing	Silver End and Cressing	Plots 1 and 2 Queenswood Braintree Road Tye Green	-1	0	1	0	1	0	0	0	0	0	0	0	0	0	0	0	1	construction, 2 not started. Submission Plan 2017 trajectory forecast completion 2019/20. Demolition of bungalow, erection of 2 chalet bungalows, net gain 1. Demolition took place 2017/2018; new dwellings under construction.
CRESS 192	16/00397/OUT 17/01671/REM 19/01605/FUL	578089	220371	Under construction	Cressing	Silver End and Cressing	Avondale, Land east of Mill Lane	0	19	57	40	2	0	0	0	0	0	0	0	0	0	0	0	118	Developer Bellway Homes. Total capacity 118 homes -includes 47 affordable. Reserved matters approved 10 Jan 2018. First two completions recorded 8 January 2019. Forecast 0, 0, 18, 50, 50, 50. Now nearing completion and ahead of forecast, completions started 1 year earlier than forecast, was forecast 68 by March 2021, actual was 116.

Local Plan Site Allocation reference	Planning Application reference	OS Grid Ref Easting	OS Grid Ref Northing	Planning Status	Parish	Ward	Name and address of site	Actual 2017/18	Actual 2018/19	Actual 2019/20	Actual 2020/21	2021/22	2022/23	2023/24	2024/25	2025/26	2026/27	2027/28	2028/29	2029/30	2030/31	2031/32	2032/33	Total Identified Supply 2017-2033	Notes
	16/2144/011T				I	1								1			1							1	
CRESS 192 CRESS 193	16/2144/OUT 19/00739/REM 19/01464/DAC 19/012288/DAC 20/00227/FUL 20/00284/DAC 20/00284/DAC 20/00291/DAC	578365	220410	Under construction	Cressing	Silver End and Cressing	Land adjacent to Braintree Road	0	0	0	0	7	54	63	56	42	3	0	0	0	0	0	0	225	Post Plan submission windfall permission. Developer Countryside Properties; outline application for up to 225 homes approved Dec 2018. 40% affordable housing (= 90 homes). Reserved Matters approved 25.09.2019. Plot construction started February 2021; 7 plots under construction at March 2021.
	15/1283	578146	220906	Under construction	Cressing	Silver End and Cressing	Jodanchri Longacre Road	0	0	0	0	0	0	2	0	0	0	0	0	0	0	0	0	2	Conversion 1 dwelling to 3, net gain 2: Forecast completion was 2017/18
	11/0799	582560	218321	Under construction	Rivenhall	Silver End and Cressing	Ford Farm Church Road	0	0	0	0	0	2	0	0	0	0	0	0	0	0	0	0	2	Forecast completion was 2017/18
	18/0947/OUT 18/2316/REM 19/01434/DAC 19/01377/DAC 19/00695/DAC 20/00843/DAC	582168	216656	Under construction	Rivenhall	Silver End and Cressing	Land south of Rickstones Road	0	0	0	10	48	0	0	0	0	0	0	0	0	0	0	0	58	Post Plan submission windfall permission. Developer Bellway Homes. Outline permission granted 22.1.2019; includes 17 affordable homes. Reserved matters approved 26 July 2019. Plot construction commenced Feb 2020. 10 plots completed and 48 plots under construction at March 2021.
SILV 389	15/0280/OUT 18/01751/REM	581440	219370	Under construction	Silver End	Silver End and Cressing	Land off Western Road	0	0	0	36	61	60	60	60	60	13	0	0	0	0	0	0	350	Developer Redrow Homes. Site construction commenced March 2019. Forecast completions 50 in 2019/20, 60 dpa 2020/21 to 2024/25. 36 plots completed and 88 plots under construction at March 2021.
	17/1436	581409	219325	Under construction	Silver End	Silver End and Cressing	Land adjacent 37 Western Road	0	0	0	0	0	0	1	0	0	0	0	0	0	0	0	0	1	Post Plan submission windfall permission. Self build project
SILV 386	16/1653/OUT 18/01172/VAR 19/00634/REM 20/00139/INMA 18/01178/DAC 19/00551/DAC 19/00746/DAC 20/0044/DAC 20/0044/DAC 20/0044/DAC 21/00327/INMA 21/0055/DAC	580874	220519	Under construction	Silver End		Land east of Boars Tye Road	0	0	0	0	4	35	11	0	0	0	0	0	0	0	0	0	50	Was draft allocation without permission, outline application with Resolution to Grant 11.04.2017, estimated capacity 50, forecast delivery was 20 in 2020/21 and 30 in 2021/22. Reserved matters with Resolution to Grant Nov 2019 Planning Committee, approved 30.12.2019. Developer Sanctuary Homes. Developer provided forecast delivery which was a year earlier than used in this trajectory which allows for a year longer lead time. Construction period expected to be 30 months from start to finish. Discharge of conditions application 21/01055/DAC confirmed work started 04.01.2021
	02/2132	577335	24145	Under construction	Belchamp St Paul	Stour Valley North	Wakes Hall Farm Barn	0	0	0	0	0	0	0	1	0	0	0	0	0	0	0	0	1	Self build project. Forecast completion was 2017/18
	16/1996	583791	243058	Under construction	Borley	Stour Valley North	Purkins Farm Barns Lower Farm Road	0	0	0	0	0	2	0	0	0	0	0	0	0	0	0	0	2	Forecast completion 2018/19; revised plans increased capacity from 1
	15/0766 16/01262/NMA	583292	244566	Under construction	Foxearth	Stour Valley North	Tuckers Mill Road	0	0	0	0	0	1	0	0	0	0	0	0	0	0	0	0	1	Demolition/replacement; bungalow demolished and new dwelling under construction. Forecast completion was 2017/18. Self build project
RIDG 359	17/1325/OUT 19/00635/FUL 20/0466/DAC	573882	241342	Under construction	Ridgewell	Stour Valley North	Land SE side of Ashen Road, at junction with Tilbury Road	0	0	0	10	7	0	0	0	0	0	0	0	0	0	0	0	17	Was estimated 20 dwellings without permission, forecast completion 2022/23; Full permission granted for 17 dwellings October 2019, plots 1-8 commenced at March 2020, 10 plots completed at March 2021 and remaining plots under construction; site coming forward earlier than forecast. Developer Beacon Hill Homes.
	17/1638/FUL 19/1322/VAR	583836	239932	Under construction	Bulmer	Stour Valley South	Land adj Back House Croft Bulmer Street	0	0	0	0	3	0	0	0	0	0	0	0	0	0	0	0	3	Post Plan submission windfall permission.
	18/0760/OUT 19/01004/FUL	584933	238916	Under construction	Bulmer	Stour Valley South	Land adjacent 1 Bulmer Tye Bulmer	0	0	0	0	0	2	0	0	0	0	0	0	0	0	0	0	2	Post Plan submission windfall permission.
	19/0638/FUL	589887	232264	Under construction	Bures Hamlet	Stour Valley South	Valley Green Farm Valley Green Mount Bures	0	0	0	0	0	0	0	o	0	0	0	0	0	0	0	0	0	Post Plan submission windfall permission but nil net gain. Replacement dwelling; new dwelling started, no demolition notification yet
	16/0382/FUL 19/1219/VAR 19/1738/VAR	581043	239043	Under construction	Gestingthorpe	Stour Valley South	Land adjacent Boulders Nether Hill	0	0	0	0	0	1	0	0	0	0	0	0	0	0	0	0	1	Forecast completion was 2019/20. Revised plans submitted and approved. Plot construction commenced Dec 2019
	19/1298/COUPA	587134	236466	Under construction	Twinstead	Stour Valley South	Hill Farm Barn Lorkin's Lane	0	0	0	0	1	0	0	0	0	0	0	0	0	0	0	0	1	Post Plan submission windfall permission.
	14/0852/FUL	586210	236507	Under construction	Twinstead	Stour Valley South	Twinstead Manor Coach House	0	0	0	0	0	2	0	0	0	0	0	0	0	0	0	0	2	Forecast completion was 2018/19. Conversion to 2 dwellings
	19/00207/COUPA	586329	236565	Under construction	Twinstead	Stour Valley South	Twinstead Hall Farm Barn 2 Church Road	0	0	0	0	1	0	0	0	0	0	0	0	0	0	0	0	1	Post Plan submission windfall permission.
	16/2127	585141	235757	Under construction	Twinstead	Stour Valley South	Land between the Waggon and Horses and Hollies, Pebmarsh Rd (Dovetail House)	0	0	0	0	1	0	0	0	0	0	0	0	0	0	0	0	1	Forecast completion was 2019/20. Commenced Oct 2018
	17/0603	583777	236500	Under	Wickham St Paul	Stour Valley South	Naggs Farm Barn Old Road	0	0	0	0	1	0	0	0	0	0	0	0	0	0	0	0	1	Post Plan submission windfall permission. Barn conversion. Self build project.
	18/0032	583921	236500	Under	Wickham St Paul	Stour Valley South	Barns at Nether House Farm Old Road	0	0	0	0	0	0	2	0	0	0	0	0	0	0	0	0	2	Post Plan submission windfall permission.
	17/1409/FUL 20/00164/DAC 20/01146/DAC	583945	235486	Under construction	Wickham St Paul	Stour Valley South	Mallards Stonehouse Farm Barn Park Road	0	0	0	0	1	0	0	0	0	0	0	0	0	0	0	0	1	Post Plan submission windfall permission. Barn conversion, Building Regulations ref 19/00712/DWECON, commenced 01.09.2020
	16/0189	585091	230373	Under construction	Colne Engaine	The Colnes	Ex Haulage yard at 1 Mill Lane	0	0	0	0	0	0	0	2	3	0	0	0	0	0	0	0	5	Completions were forecast 2 in 2018/19 and 3 in 2019/20. Discharge of conditions application confirmed start. The developer, Oak Homes Developments, completed a development on adjacent land which formed Phase 1
	17/1503/FUL	584770	230376	Under construction	Colne Engaine	The Colnes	Land adj 19 Brook Street	0	0	0	0	1	0	0	0	0	0	0	0	0	0	0	0	1	Post Plan submission windfall permission. Part garden
	17/1397/OUT 19/01551/REM	584496	230327	Under construction	Colne Engaine	The Colnes	Land adj Bramble Rise Brook Street	0	0	0	0	0	1	0	0	0	0	0	0	0	0	0	0	1	Post Plan submission windfall permission. Construction started 01.09.2020, 20/00590/DOM
EAR 3	15/0934/OUT 17/0140/VAR 18/2004/REM	585472	229265	Under construction	Earls Colne	The Colnes	Audley Chase Land at Station Road	0	0	1	41	14	0	0	0	0	0	0	0	0	0	0	0	56	Developer CALA Homes. Reserved Matters granted 20.05.2019; Plot construction started May 2019; first plot completed March 2020; development nearing completion. Forecast delivery was 0,0,15,20,21, so delivery now ahead of forecast.
	18/0121/OUT 19/00802/REM 19/2293/NMA	584842	229392	Under construction	Earls Colne	The Colnes	Land West of Station Road (Harvard Place)	0	0	0	11	40	39	0	0	0	0	0	0	0	0	0	0	90	Post Plan submission windfall. Outline permission granted 8.01.2019; site acquired by Bellway Homes, Reserved Matters approved for 90 dwellings 27.09.2019. Plot construction started Feb 2020, by March 2021 11 plots completed and 42 plots under construction
	19/02217/FUL 20/00674/DAC	585056	228999	Under construction	Earls Colne	The Colnes	Hydewell Halstead Road	0	0	0	0	0	0	0	0	0	0	0	0	0	0	0	0	0	Post Plan submission windfall but demolition/replacement, nil net change
	19/1044/FUL 19/02094/DAC 20/01075/FUL	585386	229234	Under construction	Earls Colne	The Colnes	Land adk Keepers Cottage Station Road	0	0	0	0	0	2	0	0	0	0	0	0	0	0	0	0	2	Post Plan submission windfall. Redevelopment of workshop buildings

Local Plan Site Allocation reference	Planning Application reference	OS Grid Ref Easting	OS Grid Ref Northing	Planning Status	Parish	Ward	Name and address of site	Actual 2017/18	Actual 2018/19	Actual 2019/20	Actual 2020/21	2021/22	2022/23	2023/24	2024/25	2025/26	2026/27	2027/28	2028/29	2029/30	2030/31	2031/32	2032/33	Total Identified Supply 2017-2033	Notes
				•	•																				
	18/0214/OUT 20/00468/NMA 20/00122/DAC 19/02318/DAC 20/00122/REM 20/01400/DAC 20/01400/DAC 20/01082/DAC	586451	228556	Under constructior	1 Earls Colne	The Colnes	Land off Tey Road	0	0	0	0	0	8	15	0	0	0	0	0	0	0	0	0	23	Post Plan submission windfall. Resolution to Grant subject to signing of S106 Agreement, 26 Feb 2019 Planning Committee. Application granted 20 May 2019. Reserved Matters approved 26 Oct 2020.
	16/1111 17/00808/DAC 19/01074/DAC	239414	233514	Under construction	Pebmarsh	The Colnes	Clay Cottage Land adj Ivy Cottage Clay Hills	0	0	0	0	0	0	1	0	0	0	0	0	0	0	0	0	1	Self build project
	18/1626/FUL 19/1012/FUL 20/01091/DAC	585133	233485	Under constructior	Pebmarsh	The Colnes	Land adj Mayflower Cottage Water Lane	0	0	0	0	1	0	0	0	0	0	0	0	0	0	0	0	1	Post Plan submission windfall permission. Construction started 01.08.2019.
	20/01882/FUL 21/00961/DAC	585995	233769	Under constructior	Pebmarsh	The Colnes	Land to the rear of Charwin Cross End	0	0	0	0	0	0	4	0	0	0	0	0	0	0	0	0	4	Post Plan submission windfall permission. Erection of 4 bungalows
	15/0728	570937	235162	Under construction	Finchingfield	Three Fields	Finchingfield Farm Howe Street	0	0	0	0	0	0	0	0	0	0	0	0	0	0	0	0	0	Replacement of temporary dwelling with permanent dwelling; nil net change
	08/1645 19/00637/VAR	569767	235199	Under construction	Finchingfield	Three Fields	Hobtoes Farm	0	0	0	0	0	0	0	0	0	0	0	0	0	0	0	0	0	Redevelopment of bungalow, nil net gain
	16/0867/FUL	568116	232760	Under construction	Finchingfield	Three Fields	Great Wincey Farm Brent Hall Road	0	0	0	0	0	0	2	0	0	0	0	0	0	0	0	0	2	Conversion of redundant offices. Completion was forecast 2018/19
	18/01873/FUL	570976	235041	Under construction	Finchingfield	Three Fields	Fentons Farm Howe Street	0	0	0	0	0	0	0	1	0	0	0	0	0	0	0	0	1	Post Plan submission windfall permission. Self build project
	20/01836/DAC 17/1352/FUL	568330	232637	Under constructior	Finchingfield	Three Fields	Garage block Stephen Marshall Avenue	0	0	0	0	2	0	0	0	0	0	0	0	0	0	0	0	2	Post Plan submission windfall permission. Affordable housing, 2 dwellings permitted, shared ownership
	14/01280/FUL 20/02240/ELD	571049	232685	Under construction	Finchingfield	Three Fields	Cottons Farm Sculpins Lane	0	0	0	0	0	0	0	0	1	0	0	0	0	0	0	0	1	Was replacement of extensively fire damaged dwelling from Spring 2013; loss took place before Submission Plan trajectory base date.
	14/1308	569484	230600	Under	Great Bardfield	Three Fields	Chiefs Farm Cottage Walthams Cross	0	0	0	0	0	0	0	1	0	0	0	0	0	0	0	0	1	Completion was forecast 2017/18. Self build project
	13/0012 17/1326/ELD 19/00782/VAR	567273	228386	Under construction	Great Bardfield	Three Fields	Bushett Farm Oxen End	0	0	0	0	3	1	3	0	0	0	0	0	0	0	0	0	7	Completion was forecast 2 in 2018/19, 3 in 2019/20; Revised plans increased capacity. Conversion of the listed barn to form three dwellings; conversion of the cart lodge/store building to form one dwelling, and three new-build dwellings.
	20/00507/FUL 20/01843/NMA 20/01564/DAC	567356	230394	Under constructior	Great Bardfield	Three Fields	Ash House Black Gables Dunmow Road	0	0	0	0	0	2	0	0	0	0	0	0	0	0	0	0	2	Post Plan submission windfall. Redevelopment of derelict bungalow to 2 X 4-bed 2-storey dwellings, net gain +1. Demolition taken place.
	16/1313/FUL 20/02135/DAC	570006	228609	Under construction	Great Bardfield	Three Fields	Barn 2 (Plot 3) and Barn 3 (Plot 4) Park Hall Farm Braintree Road	0	0	0	1	0	1	0	0	0	0	0	0	0	0	0	0	2	Post Plan submission windfall.
	20/01147/FUL	570033	228629	Under construction	Great Bardfield	Three Fields	Barn 1 Plots 1 and 2, Park Hall Farm Braintree Road	0	0	0	0	0	2	0	0	0	0	0	0	0	0	0	0	2	Post Plan submission windfall. Revised plans for Barn 1 increased capacity by 1
GRBA 254	19/01950/FUL 19/02259/FUL 20/00443/DAC 20/01985/DAC 21/00751/NMA	567754	230179	Under construction	Great Bardfield	Three Fields	Units 9,10, 13 and 21-26 Bardfield Centre Braintree Road	0	0	0	0	7	0	0	0	0	0	0	0	0	0	0	0	7	Was forecast completion of conversion to 8 units 2019/20, under permission 16/1470. Subsequent permissions, including also adjacent buildings, extended scope of development and increased dwelling capacity; 2 dwellings completed 2020/21 (listed separately, above).
	20/00507/FUL 20/01843/NMA 20/01564/DAC	567356	230394	Under constructior	Great Bardfield	Three Fields	Ash House Black Gables Dunmow Road	0	0	0	0	0	1	0	0	0	0	0	0	0	0	0	0	1	Post Plan submission windfall. Redevelopment of derelict bungalow to 2 X 4-bed 2-storey dwellings, net gain +1.
	20/00062/FUL	573600	224986	Under constructior	Panfield	Three Fields	Land adj Budleigh Cottage Hall Road	0	0	0	0	0	1	0	0	0	0	0	0	0	0	0	0	1	Post Plan submission windfall. Construction started 03.09.2020, Building Regulations application 20/00556/DOM refers
	09/1116	572308	229019	Under construction	Shalford	Three Fields	Builders yard Braintree Road	0	0	0	0	0	0	2	3	3	1	0	0	0	0	0	0	9	Site development has temporarily stalled; forecast completion was 1 2017/18 and 2 dpa 2018/2022
	19/01744/FUL 20/01314/DAC 20/01641/FUL 20/02001/FUL	571954	226690	Under constructior	Shalford	Three Fields	Land opposite Jaspers, Jaspers Green	0	0	0	0	0	3	0	0	0	0	0	0	0	0	0	0	3	Post Plan submission windfall. Appeal allowed for outline permission for 1 dwelling, subsequent full application for 3 dwellings granted permission.
	15/0004	571476	231430	Under construction	Wethersfield	Three Fields	Adjacent 1 Upper Barn Cottages	0	0	0	0	0	1	0	0	0	0	0	0	0	0	0	0	1	Forecast completion was 2018/19
	16/1636/FUL	573749	230248	Under construction	Wethersfield	Three Fields	Barn NW of Hyde Farm Gosfield Road Blackmore End	0	0	0	0	0	1	0	0	0	0	0	0	0	0	0	0	1	Forecast completion was 2018/19. Barn conversion
	16/1724/FUL	571684	230429	Under construction	Wethersfield	Three Fields	Stables at 3 Brook Street Cottages	0	0	0	0	0	0	0	0	1	0	0	0	0	0	0	0	1	Forecast completion was 2018/19. Conversion of stables.
WIS 06	17/0931	580719	213366	Under construction	Witham	Witham Central	Phase 1A of South West Witham Growth Location, off Hatfield Road	0	80	0	0	11	0	0	0	0	0	0	0	0	0	0	0	91	Developer Redrow Homes. Reserved Matters approved 18.09.2017. First plots started Sept 2017. 91 total, 80 completed. See Phase 2 (above, completed) for comments on progress on the whole site, which is ahead of forecast.
WIS 06	18/00884/REM	577639	219158	Under construction	Witham	Witham Central	Phase 1B South West Witham Growth Location, off Hatfield Road	0	15	68	0	1	0	0	0	0	0	0	0	0	0	0	0	84	Developer Redrow Homes. Reserved matters permission granted 4 September 2018, total of 84 dwellings. 15 built 2018/19; by end of March 2020, 83 completed. See Phase 2 (above, completed) for comments on progress on the whole site, which is ahead of forecast.
	19/02228/REM 20/01573/DAC	580742	213140	Under construction	Witham	Witham Central	Phase 3A Land adjacent Lodge Farm Hatfield Road	0	0	0	5	67	0	0	0	0	0	0	0	0	0	0	0	72	Reserved Matters approved 10.03.2020, Plot construction started July 2020; completions started March 2021. See Phase 2 (above, completed) for comments on progress on the whole site, which is ahead of forecast.
WIS10	14/1529	581334	213622	Under construction	Witham	Witham Central	Old Ivy Chimneys Hatfield Road	0	0	0	0	4	0	0	0	0	0	0	0	0	0	0	0	4	Conversion of former offices. Forecast completion was 2018/19
	19/1118/COUPA 19/02200/FUL	581997	214988	Under constructior	Witham	Witham Central	Warwick House 48 Collingwood Road	0	0	0	0	11	0	0	0	0	0	0	0	0	0	0	0	11	Post Plan submission windfall permission. Conversion of offices
	18/2304/FUL 20/00820/DAC	581739	214219	Under constructior	Witham	Witham Central	Former Bramston Sports Centre Bridge Street	0	0	0	0	0	58	0	0	0	0	0	0	0	0	0	0	58	Post Plan submission windfall permission. Sheltered housing, developer Churchill Retirement Living. Granted March 2020 following Resolution to Grant from Planning Committee 21.01.2020. Site preparation work started August 2020. 39 X 1 bed 19 X 2 bed
	19/02289/FUL 21/00033/DAC	582140	214610	Under construction	Witham	Witham Central	First floor The Venue 1A Collingwood Road	0	0	0	0	0	3	0	0	0	0	0	0	0	0	0	0	3	Post Plan submission windfall permission.
RIV2H	17/1092/FUL	582749	216213	Under construction	Witham	Witham North	Phase 2 NE Witham Growth Location, East of Forest Rd	0	0	0	75	55	33	0	0	0	0	0	0	0	0	0	0	163	Developer Bellway Homes. Phase 2 completions were forecast to start with first 3 in 2021/22, from outline permission for 148. Revised full plans approved for Phase 2, 163 dwellings, development ahead of forecast with 75 dwellings completed 2020/21.
	17/1679/FUL 20/01680/VAR 19/02133/DAC 19/01284/DAC	581268	215256	Under constructior	Witham	Witham West	Land adj (part garden) 141 Highfields Road	0	0	0	0	0	1	0	0	0	0	0	0	0	0	0	0	1	Post Plan submission windfall permission. Variation application confirms work started 26.08.2020

Local Plan Site Allocation reference	Planning Application reference	Ref	OS Grid Ref Northing	Planning Status	Parish	Ward	Name and address of site	Actual 2017/18	Actual 2018/19	Actual 2019/20	Actual 2020/21	2021/22	2022/23	2023/24	2024/25	2025/26	2026/27	2027/28	2028/29	2029/30	2030/31	2031/32	2032/33	Total Identified Supply 2017-2033	Notes
				1	1	1			1	1	1						1	1	1		1	1	1	1	
GREY 275	14/1254/OUT 18/01475/REM 20/0039	576008	238030	Under construction	Great Yeldham	Yeldham	Strawberry Fields, Former Hunnable Industrial Estate	0	0	0	20	40	0	0	0	0	0	0	0	0	0	0	0	60	Developer Linden Homes. Reserved matters approved 4.4.2019. Construction started April 2019. At Submission Plan 2017 site had outline permission and no developer identified; forecast completions were 8 in 2020/21, 15 dpa 2021-2024. Development is ahead of forecast.
	07/1765/FUL	576097	238157	Under construction	Great Yeldham	Yeldham	Rear of Fear God House High Street	0	0	0	0	2	0	0	0	0	0	0	0	0	0	0	0	2	Submission Plan 2017 forecast completion 2017/18
	19/02084/FUL	570167	238445	Under construction	Stambourne	Yeldham	Moat Hall Farm Cornish Hall End Road	0	0	0	0	1	0	0	0	0	0	0	0	0	0	0	0	1	Post Plan submission windfall. Conversion of former stable building into a dwelling
							Sites under construction at March 2021	0	181	370	532	1010	640	318	135	111	18	0	0	0	0	0	0	3,315	
With Full Play	nning Permission, sites no	t vet under	construct	ion			-																		
With Full Full	19/01899/FUL	577752	224180	Full	Braintree	Bocking Blackwater	6 Hereford Drive	0	0	0	0	0	-1	0	0	0	0	0	0	0	0	0	0	-1	Post Plan submission windfall loss. Change of use from C3 to
	19/01825/FUL	576027	223761	Full	Braintree	Bocking Blackwater	Creedy House Bradford Street	0	0	0	0	0	0	0	0	0	0	0	0	0	0	0	0	0	residential care home for up to 6 children/young people Post Plan submission windfall permission but redevelopment of
						-	-	-	-	-			-	-	•				, ,	, ,		-	-		dwelling, nil net change
	20/01396/FUL	576036	223789	Full	Braintree	Bocking Blackwater	Parkfield Bradford Street	0	0	0	0	0	0	-1	0	0	0	0	0	0	0	0	0	-1	Post Plan submission windfall loss. Change of use to children's home
	18/01341	576539	224665	Full	Braintree	Bocking North	Barn at Highfield Stile Barn Highfield Stile Road	0	0	0	0	1	0	0	0	0	0	0	0	0	0	0	0	1	Forecast completion was 2018/19
	18/0497	575619	225418	Full	Braintree	Bocking North	Adj The New Deanery Deanery Hill	0	0	0	0	0	2	0	0	0	0	0	0	0	0	0	0	2	Post Plan submission windfall permission. Specialist independent living homes for elderly
	18/1288/FUL	577466	226856	Full	Braintree	Bocking North	Land south of High Garrett House High	0	0	0	0	0	1	0	0	0	0	0	0	0	0	0	0	1	Post Plan submission windfall permission. BC Initial Notice submitted
	19/1680/FUL						Garrett					<b>├──</b> ┦													Oct 2020 20/00939/IN Post Plan submission windfall permission. Redevelopment of stable
	20/01832/VAR 20/02022/DAC	576860	225315	Full	Braintree	Bocking North	Moongate Thistley Green Road Braintree	0	0	0	0	0	1	0	0	0	0	0	0	0	0	0	0	1	block
	20/01391/FUL	577628	227163	Full	Braintree	Bocking North	Foley House 115 High Garrett	0	0	0	0	0	18	0	0	0	0	0	0	0	0	0	0	18	Post Plan submission windfall permission. Conversion to 18 apartments, from C2 use last used 2016 at which point only a few rooms were occupied (closed following a CQC report, was 21 rooms).
BRC6H	18/01273/FUL	575561	223245	Full	Braintree	Bocking South	Cox's Yard, Land north of Rayne Road, south of Bunyan Road	0	0	0	0	0	12	0	0	0	0	0	0	0	0	0	0	12	13 homes, net supply 12; revised plans approved increasing capacity by 2; Submission Plan forecast completion of 11 homes/net supply of 10 in 2018/19
	15/0344 18/01397/VAR 17/01634/VAR	575921	224060	Full	Braintree	Bocking South	Land at Wentworth House 87 Bradford Street	0	0	0	0	0	0	1	0	0	0	0	0	0	0	0	0	1	Variation of plan approved. See also BC/19/00082/DOMBN Building Regs application. Submission Plan forecast completion was 2018/19; variation of
	20/00518/FUL	575169	222000	Full	(unparished) Braintree		Corogo court site Langester Way	0	0	0	0	0	0	0	0	0	0	0	0	0	0	0	0	0	plan approved. Submission Plan forecast completion of 7 dwellings 2018/19; revised plans
	20/01302/DAC		223900			Bocking South	Garage court site Lancaster Way			0			9	-	0	-	0		0	0	0	0	0	9	approved increased capacity to 9. Building Regulations Initial Notice submitted 20/00324/IN, developer Atlantis Quality Homes Ltd Post Plan submission windfall permission. Housing Association;
	17/1545 20/02039/DAC	575688	224519	Full	Braintree	Bocking South	Garage site rear of 102 Bailey Bridge Road	0	0	0	0	4	0	0	U	0	U	0	U	0	0	U	0	4	Building Control Initial Notice submitted BC/18/00124/IN
	18/0387	575338	223341	Full	Braintree	Bocking South	52 Sunnyside	0	0	0	0	1	0	0	0	0	0	0	0	0	0	0	0	1	Post Plan submission windfall permission. Conversion 1 dwelling to 2
BOS10H	18/1917/FUL	575932	224511	Full	Braintree	Bocking South	Land rear of 49-57 Church Lane	0	0	0	0	0	0	15	0	0	0	0	0	0	0	0	0	15	Submission Plan forecast completions was 6 in 2019/20 and 9 in 2020/21. Permission for 19 homes (15 = net) approved in principle 26 Feb 2019 Planning Committee subject to signing of S106 Agreement, granted 12.07.2019.
BOS6H	15/1319	575171	224503	Full	Braintree	Bocking South (Phase 1)	Land West of Panfield Lane	0	0	0	0	0	0	25	75	75	14	0	0	0	0	0	0	189	Site is a Strategic Growth Location; at Submission Plan 2017 the overall site was without permission with a capacity of 600 homes and forecast to start completions with 50 completions in 2019/20, 90 dpa from then on. The Growth Location includes non-residential development as well as housing; the total dwelling capacity has increased to 825. Master Layout Plan agreed and Hybrid planning permission granted March 2020 - Phase 1 full permission for 189 homes and outline only for remaining 636 homes.
	19/01793/FUL	574765	223016	Full	Braintree	Bocking South	263 Rayne Road	0	0	0	0	0	0	12	0	0	0	0	0	0	0	0	0	12	Post Plan submission windfall permission for demolition of all buildings and removal of commercial uses and construction of two buildings containing 12 flats
BOCS 700	19/01743/FUL 20/01983/DAC 21/00506/DAC 21/00680/VAR	576114	224344	Full	Braintree	Bocking South	Land at Braintree College Church Lane	0	0	0	0	11	8	0	0	0	0	0	0	0	0	0	0	19	Submission Plan 2017 forecast 30 dwellings 2023/24. Permission granted 15.10.2020 for demolition of existing college buildings, structures and facilities and the erection of a 75 bedroom care home and 19 sheltered housing units for people aged 55+ or living with a disability. Demolition and site clearance in progress Feb/March 2021. Construction expected to start May 2021.
	17/0434	575813	223050	Full	Braintree	Braintree Central &	The Nags Head Market Place	0	0	0	0	4	0	0	0	0	0	0	0	0	0	0	0	4	Post Plan submission windfall permission. Change of use of upper
	17/0423 18/0675	576028	222831	Full	Braintree	Beckers Grn Braintree Central & Beckers Grn	138 South Street	-1	0	0	0	1	0	0	0	0	0	0	0	0	0	0	0	0	floors: appeal allowed Post Plan submission windfall permission but nil net change. Redevelopment of fire damaged dwelling; demolition was 2017/2018; current Building Regs application for new home BC/18/00773/DOM
	18/0460/FUL	575792	222805	Full	Braintree	Braintree Central &	Unit F Ground Floor And First Floor New	0	0	0	0	0	7	0	0	0	0	0	0	0	0	0	0	7	Post Plan submission windfall permission. Change of use B1 Office to 6
	19/0536/FUL	575482	222953	Full	Braintree	Beckers Grn Braintree Central &	Mills Silks Way 11A Augustus Mews High Street	0	0	0	0	0	1	0	0	0	0	0	0	0	0	0	0	4	x 2 bed and 1 x 1 bed C3 residential flats Post Plan submission windfall permission. Change of use of office to
	20/01118/COUPA					Beckers Grn Braintree Central &											-	-	-	-		-			residential; appeal allowed 10.09.2019
	20/01119/COUPA 20/01121/COUPA	576554	223027	Full	Braintree	Beckers Grn Braintree Central &	Unit 1 The Mazes East Street	0	0	0	0	0	11	0	0	0	0	0	0	0	0	0	0	11	Post Plan submission windfall permission. Change of use from offices
	20/01121/COUPA 20/01123/COUPA	576571	222998	Full	Braintree	Beckers Grn	Unit 3 The Mazes East Street	0	0	0	0	0	5	0	0	0	0	0	0	0	0	0	0	5	Post Plan submission windfall permission. Change of use from offices
	20/00698/FUL	575678	223117	Full	Braintree	Braintree Central & Beckers Grn	29A Bank Street	0	0	0	0	0	0	2	0	0	0	0	0	0	0	0	0	2	Post Plan submission windfall permission. Change of use from office to 2 flats
	16/2072	575737	223091	Full	Braintree	Braintree Central & Beckers Grn	First floor 11a Great Square	0	0	0	0	2	0	0	0	0	0	0	0	0	0	0	0	2	Post Plan submission windfall permission; conversion of upper floors to 2 flats
	20/01847/COUPA	576051	223026	Full	Braintree	Braintree Central &	32B Manor Street	0	0	0	0	0	1	0	0	0	0	0	0	0	0	0	0	1	Post Plan submission windfall permission. Change of use from
	20/01006/FUL	575693	223061	Full	Braintree	Beckers Grn Braintree Central &	62-64 High Street	0	0	0	0	0	0	6	0	0	0	0	0	0	0	0	0	6	hairdresser to 1 bed flat Post Plan submission windfall permission. Change of use first and
	20/01952/FUL	575587	223018	Full	Braintree	Beckers Grn Braintree Central &	First and second floor, 75 High Street	0	0	0	0	0	2	0	0	0	0	0	0	0	0	0	0	2	second floors to 6 flats Post Plan submission windfall permission. Conversion of offices to 2 X
	17/02238/OUT					Beckers Grn				-	~	4		-	, v		-	-			-	-		-	1- bed flats; Building Regulations Initial Notice submitted
	18/2309/REM 20/00280/FUL	576173	221999	Full	Braintree	Braintree South	Part garden 59 Challis Lane	0	0	0	U	1	0	0	U	0	0	0	U	U	0	0	U	1	Post Plan submission windfall permission. Part garden Post Plan submission windfall permission. Demolition of domestic
	20/00280/FOE 21/00399/DAC 19/01871/FUL	575282 574946	222490 222998	Full	Braintree Braintree	Braintree West Braintree West	91 London Road Land adjacent 24 Brandon Road	0	0	0	0	0	0	1 1	0	0 0	0	0	0	0	0 0	0	0	1	garage and erection of dwelling Post Plan submission windfall permission. Erection of bungalow

Local Plan Site Allocation reference	Planning Application reference	OS Grid Ref Easting	OS Grid Ref Northing	Planning Status	Parish	Ward	Name and address of site	Actual 2017/18	Actual 2018/19	Actual 2019/20	Actual 2020/21	2021/22	2022/23	2023/24	2024/25	2025/26	2026/27	2027/28	2028/29	2029/30	2030/31	2031/32	2032/33	Total Identifie Supply 2017-203	Notes
	18/02015/FUL						1		1		1				1	1			1			1	1		1
BRAW153	20/02110/DAC 21/70003/PPA 21/00924/VAR 21/01341/DAC 21/01339/DAC 21/01381/DAC	574528	222819	Full	Braintree	Braintree West	Broomhills Estate, south of Rayne Road	0	0	0	0	0	20	41	20	0	0	0	0	0	0	0	0	81	Was estimated capacity 70, now increased to 81. Brownfield site within development boundary. Permission granted 6 Nov 2020 for 59 houses and 22 flats following completion of S106 Agreement; Resolution to Grant Planning Committee 10.09.2019. Developer Croudace Homes. Variation application submitted re house types etc., confirms site work started 11.01.2021
	18/1552/COUPA 19/1062/FUL	570647	240122	Full	Birdbrook	Bumpstead	Bailey Hill Farm Finkle Green	0	0	0	0	2	0	0	0	0	0	0	0	0	0	0	0	2	Post Plan submission windfall permission. Barn conversions
	17/1785/COUPA	569027	242064	Full	Steeple	Bumpstead	Maltings Poultry Farm Sturmer Road	0	0	0	0	3	0	0	0	0	0	0	0	0	0	0	0	3	Post Plan submission windfall permission. Current prior approval
	20/01613/COUPA 19/1195/FUL	568981	242071	Full	Bumpstead Steeple	Bumpstead	Maltings House Sturmer Road	0	0	0	0	0	0	0	0	0	0	0	0	0	0	0	0	0	application for conversion to 5 dwellings Post Plan submission windfall permission but redevelopment of
	19/00489/FUL	564534	241326	Full	Bumpstead Steeple	Bumpstead	East Lodge Helions Great Hall Sages End	0	0	0	0	0	0	1	0	0	0	0	0	0	0	0	0	1	dwelling, nil net change Post Plan submission windfall. Conversion of East Wing to separate
	16/0312 19/00884/FUL	580062	222549	Full	Bumpstead Bradwell	Coggeshall	Road The Paddocks Hollies Road	0	0	0	0	0	0	0	0	0	0	0	0	0	0	0	0	0	dwelling Redevelopment, nil net gain
	20/00972/FUL 20/01878/DAC 20/02138/DAC	580572	223071	Full	Bradwell	Coggeshall	The Forge The Street	0	0	0	0	0	0	2	0	0	0	0	0	0	0	0	0	2	Post Plan submission windfall. Erection of 2 x 3 bedroomed dwellings following demolition of existing building.
	19/1824/COUPA	586405	224328	Full	Coggeshall	Coggeshall	Barn at Maltbeggars Farm Tey Road	0	0	0	0	0	2	0	0	0	0	0	0	0	0	0	0	2	Post Plan submission windfall. Building Regulations Initial Notice submitted BC/20/00835/IN
	19/01572/FUL	585150	224532	Full	Coggeshall	Coggeshall	Barn at Bullocks Cross Farmhouse Colne Road	0	0	0	0	0	0	0	2	0	0	0	0	0	0	0	0	2	Post Plan submission windfall.
	19/2255/FUL	585049	222789	Full	Coggeshall	Coggeshall	7 Queen Street	0	0	0	0	0	0	0	1	0	0	0	0	0	0	0	0	1	Post Plan submission windfall. Redevelopment of workshop buildings. Building Regulations Initial Notice submitted BC/20/00567/IN
	19/01590/FUL	585074	222648	Full	Coggeshall	Coggeshall	9-13 Church Street	0	0	0	0	0	0	2	0	0	0	0	0	0	0	0	0	2	Post Plan submission windfall. Mixed use conversion of commercial premises
	17/1391/COUPA 20/01614/COUPA	580754	225638	Full	Stisted	Coggeshall	Essex Barn Gowers Farm Tumblers Green	0	0	0	0	1	0	0	0	0	0	0	0	0	0	0	0	1	Post Plan submission windfall.
	18/0766 19/00358/DAC	576148	229437	Full	Gosfield	Gosfield & Greenstead Green	Park Hall Farm Parkhall Road	0	0	0	0	0	1	0	0	0	0	0	0	0	0	0	0	1	Post Plan submission windfall. Change of use barn and stables; Building Regs Initial Notice BC/18/01172/IN
	19/01311/FUL 21/00513/FUL	578602	230350	Full	Gosfield	Gosfield & Greenstead Green	53 Halstead Road	0	0	0	0	0	0	1	0	0	0	0	0	0	0	0	0	1	Post Plan submission windfall. Revised plans submitted for demolition of dwelling and erection of 3 new dwellings, pending consideration
GOSF 251	17/0610/OUT 18/02007/FUL 21/00726/FUL	578295	229390	Full	Gosfield	Gosfield & Greenstead Green	Land South of The Limes/Off The Street	0	0	0	0	0	2	15	0	0	0	0	0	0	0	0	0	17	Post Plan submission windfall. Developer Chelsteen Homes Ltd. Recent planning application for 19, seeking increase in capacity of 2
	20/00887/COUPA	575492	229422	Full	Gosfield	Gosfield & Greenstead Green	Barn at Beardswood Farm Parkhall Road	0	0	0	0	0	0	1	0	0	0	0	0	0	0	0	0	1	Post Plan submission windfall. Change of use of agricultural buildings
	20/1275/COUPA	575454	229422	Full	Gosfield	Gosfield & Greenstead Green	Barn B at Beardswood Farm Parkhall Road	0	0	0	0	0	0	0	1	0	0	0	0	0	0	0	0	1	Post Plan submission windfall. Change of use of agricultural buildings
	20/00929/FUL	577949	229512	Full	Gosfield	Gosfield & Greenstead Green	10 The Cedars Church Road	0	0	0	0	0	0	0	1	0	0	0	0	0	0	0	0	1	Post Plan submission windfall.
	16/1982/OUT 20/00700/REM	578489	229078	Full	Gosfield	Gosfield & Greenstead Green	Land adj Octavia House Bridge Meadow The Street	0	0	0	0	0	1	0	0	0	0	0	0	0	0	0	0	1	Part garden
	20/01844/FUL 21/00974/FUL	575454	229422	Full	Gosfield	Gosfield & Greenstead Green	Beardswood Farm Parkhall Road	0	0	0	0	0	0	0	0	0	0	0	0	0	0	0	0	0	Post Plan submission windfall, but replacement dwelling; nil net change
	20/01517/FUL	578563	229457	Full	Gosfield	Gosfield & Greenstead Green	23 Greenfields	0	0	0	0	0	0	1	0	0	0	0	0	0	0	0	0	1	Post Plan submission windfall.
	19/1292/COUPA	580052	231900	Full	Greenstead	Gosfield & Greenstead Green	Brook Street Farm Hedingham Road	0	0	0	0	3	0	0	0	0	0	0	0	0	0	0	0	3	Post Plan submission windfall. Change of use of agricultural buildings
	20/01452/FUL	583497	234438	Full	Little Maplestead	Gosfield &	Land adj Brambles Collins Road	0	0	0	0	0	0	1	0	0	0	0	0	0	0	0	0	1	Post Plan submission windfall.
BLAN 112	16/02055/OUT 17/2064/REM 19/01378/DAC	574291	220245	Full	Black Notley	Great Notley & Black Notley	Land adjacent Peacehaven, London Road/Bakers Lane	0	0	0	0	1	1	1	1	0	0	0	0	0	0	0	0	4	Outline permission indicated 2 plots would be self build. Building Regulations Initial Notice submitted for Plot 1.
	19/01379/DAC 19/1048/FUL	576006	221036	Full	Black Notley	Great Notley & Black	Buck Farm Barn Buck Hill	0	0	0	0	0	0	1	0	0	0	0	0	0	0	0	0	1	Post Plan submission windfall.
	20/01467/DAC 20/01032/FUL	574329	220486	Full	Great Notley	Notley Great Notley & Black	Norrells 186 London Road	0	0	0	0	0	0	1	0	0	0	0	0	0	0	0	0	1	Demolition of bungalow, erection of 2 houses, net gain 1
	21/00880/DAC 17/0725/FUL	581492	220466	Full	Halstead	Notley Halstead St Andrews	3 Market Hill and land to the rear	0	0	0	0	2	0	0	0	0	0	0	0	0	0	0	0	2	Building Regulations Initial Notice submitted.
	20/00176/DAC 19/0185/FUL	581492 581685		Full	Haistead	Halstead St Andrews	Part garden 9 Gardeners Road	0	0	0	0	2	0	1	0	0	0	0	0	0	0	0	0	1	Post Plan submission windfall.
HASA 286	16/0802/OUT 19/01499/REM	581494	229886	Full	Halstead	Halstead St Andrews	Land at at Greenways Balls Chase	0	0	0	0	0	6	8	0	0	0	0	0	0	0	0	0	14	Reserved Matters approved 05.05.2020; developer James Wicks
	17/0726/FUL	581304		Full	Halstead	Halstead St Andrews	First floor Premier Travel 63 High Street	0	0	0	0	1	0	0	0	0	0	0	0	0	0	0	0	1	Post Plan submission windfall.
	17/0660/FUL	581821	230702	Full	Halstead	Halstead St Andrews	Land adjacent The Chase Pretoria Road	0	0	0	0	1	0	0	0	0	0	0	0	0	0	0	0	1	Post Plan submission windfall. Conversion of barn to 2no. Four Bedroom dwellings - 2019 application
	16/1562/FUL 19/02273/FUL 21/00418/FUL	580542	230690	Full	Halstead	Halstead Trinity	Crowbridge Farm Barn	0	0	0	0	0	2	0	0	0	0	0	0	0	0	0	0	2	permitted superseded BTE/16/1652, current application for conversion into 1 dwelling, pending consideration
	16/0850/FUL 20/00429/DAC	581406	230316	Full	Halstead	Halstead Trinity	Former Courtauld Boiler Building Factory Lane West	0	0	0	0	0	22	0	0	0	0	0	0	0	0	0	0	22	Post Plan submission windfall. Change of use former boiler building to 22 flats. Discharge of conditions approved; Building Regs Initial Notice submitted January 2021, developer DSG Developments Ltd
	17/1578/FUL	581163	229697	Full	Halstead	Halstead Trinity	Garage site rear of 24-30 Ronald Road	0	0	0	0	3	0	0	0	0	0	0	0	0	0	0	0	3	Post Plan submission windfall. Housing Association; Building Control Initial Notice submitted BC/20/00935/IN; Demolition notice for garages submitted Jan 2021, BC/21/00022/DEM
	20/00071/FUL	580503	230102	Full	Halstead	Halstead Trinity	Blamsters Oak Mount Hill	0	0	0	0	0	1	0	0	0	0	0	0	0	0	0	0	1	Post Plan submission windfall. Change of use of the staff training area and a portion of the existing office area to a self-contained one bedroomed supported living unit.
	19/01488/FUL	580667	230579	Full	Halstead	Halstead Trinity	54 Chapel Hill	0	0	0	0	0	3	0	0	0	0	0	0	0	0	0	0	3	Post Plan submission windfall; conversion of former public house into three apartments; Building Regulations Initial Notice submitted BC/20/00767/IN
	18/1541/FUL 20/01170/FUL	580844	229630	Full	Halstead	Halstead Trinity	Parkfields Baptist Church White Horse Avenue	0	0	0	0	0	3	0	0	0	0	0	0	0	0	0	0	3	Post Plan submission windfall; redevelopment of church. Revised application submitted for 4 dwellings, approved 01.04.2021.
	18/2148/FUL	580676	229718	Full	Halstead	Halstead Trinity	Land adj 24a White Horse Avenue	0	0	0	0	0	1	0	0	0	0	0	0	0	0	0	0	1	Post Plan submission windfall. Appeal allowed 27.11.2019; Building Reg Initial Notice submitted BC/20/00326/IN
	19/02079/FUL 20/00975/FUL	580710 580742	230497 230404	Full Full	Halstead Halstead	Halstead Trinity Halstead Trinity	Former ATS building 41 Chapel Hill Land adjacent 1 Windmill Road	0	0	0	0	0	0	0	3 0	0	0	0	0	0	0	0	0	3	Conversion from commercial use to 3 flats Post Plan submission windfall.
	20/01440/FUL	580922	230582	Full	Halstead	Halstead Trinity	Land Adjacent Pitchards Trinity Street Halstead	0	0	0	0	0	0	1	0	0	0	0	0	0	0	0	0	1	Post Plan submission windfall.

Local Plan Site Allocation reference	Planning Application reference	OS Grid Ref Easting	OS Grid Ref Northing	Planning Status	Parish	Ward	Name and address of site	Actual 2017/18	Actual 2018/19	Actual 2019/20	Actual 2020/21	2021/22	2022/23	2023/24	2024/25	2025/26	2026/27	2027/28	2028/29	2029/30	2030/31	2031/32	2032/33	Total Identified Supply 2017-2033	Notes
	18/0509/OUT 20/01483/FUL	580603	230605	Full	Halstead	Halstead Trinity	Site adjacent 83 Chapel Hill	0	0	0	0	0	0	5	0	0	0	0	0	0	0	0	0	5	Post Plan submission windfall. Appeal allowed outline permission 26.06.2019. Site cleared. Full permission granted 02.03.2021 also modified BTE/15/1349 which was for redevelopment of dwelling which is under construction (above). Site area 0.24 ha.
	15/0289/FUL 18/01176/DAC 18/00745/NMA	579096	211842	Full	Hatfield Peverel	Hatfield Peverel & Terling	Land part garden of Acres Down Station Road Hatfield Peverel	0	0	0	0	0	1	0	0	0	0	0	0	0	0	0	0	1	Post Plan submission windfall. Erection of bungalow; discharge of conditions application submitted.
	17/0403/FUL 20/01891/NMA	578960	211634	Full	Hatfield Peverel	Hatfield Peverel & Terling	Land adjacent 5 Church Road	0	0	0	0	0	1	0	0	0	0	0	0	0	0	0	0	1	Post Plan submission windfall. Allowed on appeal. Building Regulations Initial Notice submitted 20/00881/IN
	15/1103/OUT 19/01504/REM	579332	21187	Full	Hatfield Peverel	Hatfield Peverel & Terling	Cowards Garage (Universal Garage site) The Street	0	0	0	0	0	9	0	0	0	0	0	0	0	0	0	0	9	Reserved Matters approved 11 Nov 2019
	20/00542/FUL	581942	210942	Full	Hatfield Peverel	Hatfield Peverel & Terling	Barn at Smallands Hall Farm Spring Lane	0	0	0	0	0	0	0	1	0	0	0	0	0	0	0	0	1	Post Plan submission windfall; barn conversion
HATF 630	17/0341/OUT 19/01803/FUL 20/01606/DAC 20/01607/DAC 20/01608/DAC 21/00750/DAC	5785931	211859	Full	Hatfield Peverel	Hatfield Peverel & Terling	Hatfield Bury Farm Bury Lane	0	0	0	0	12	34	0	0	0	0	0	0	0	0	0	0	46	Developer Bellway Homes. Full application submitted October 2019 for 50 homes, net supply 46. Decision issued with S106 Agreement signed August 2020
	16/2156/OUT 19/01710/DAC 20/00906/REM 20/00945/DAC 20/01059/DAC 20/01059/DAC 20/01060/DAC	579773	211818	Full	Hatfield Peverel	Hatfield Peverel & Terling	Land north east of Gleneagles Way	0	0	0	0	1	23	53	23	0	0	0	0	0	0	0	0	100	Post Plan submission. Developer BDW Eastern Counties (David Wilson Homes). Reserved Matters approved 08.02.2021; Conditions in process of being discharged, Building Regs Initial Notice submitted 20/00237/IN
	20/01465/FUL	579879	211453	Full	Hatfield Peverel	Hatfield Peverel & Terling	Land To The Rear Of Heathers And Candletree The Green	0	0	0	0	0	0	0	7	0	0	0	0	0	0	0	0	7	Post Plan submission windfall
	20/0462/FUL 20/01501/DAC	577359	215145	Full	Terling	Hatfield Peverel & Terling	The Lincoln New Road	0	0	0	0	0	0	0	1	0	0	0	0	0	0	0	0	1	Post Plan submission windfall, redevelopment of bungalow to 2 dwellings, net gain +1. Building Regs application submitted
	20/02068/FUL	577428	215291	Full	Terling	Hatfield Peverel & Terling	Rosemead Fairstead Road	0	0	0	0	0	0	0	0	0	0	0	0	0	0	0	0	0	Post Plan submission windfall, but replacement dwelling, nil net change
	15/03/COUPA 17/0387/FUL 20/02194/OUT 21/00471/FUL	578777	218137	Full	White Notley	Hatfield Peverel & Terling	Land adj Stanfield Meadow Vicarage Avenue	0	0	0	0	2	0	0	0	0	0	0	0	0	0	0	0	2	
	18/01019/FUL	577269	219653	Full	White Notley	Hatfield Peverel & Terling	Green Farm The Green	0	0	0	0	0	0	0	0	0	0	0	0	0	0	0	0	0	Post Plan submission windfall, but replacement dwelling, nil net change
	20/01358/COUPA	577269	219653	Full	White Notley	Hatfield Peverel & Terling	Green Farm The Green	0	0	0	0	0	0	3	0	0	0	0	0	0	0	0	0	3	Post Plan submission windfall. Barn conversions
	18/01268/COUPA	577639	219158	Full	White Notley	Hatfield Peverel & Terling	Barn at Pennetts Farm The Green	0	0	0	0	0	0	1	0	0	0	0	0	0	0	0	0	1	Post Plan submission windfall. Barn conversion. Building Control Initial Notice submitted
	20/00562/FUL	578943	218706	Full	White Notley	Hatfield Peverel &	Redevelopment of buildings at Newlands Farm Station Road	0	0	0	0	0	0	0	2	0	0	0	0	0	0	0	0	2	Post Plan submission windfall.
	18/2210/COUPA	578551	236403	Full	Castle Hedingham	Terling Hedingham	Barn at Rushley Green Farm Rushley	0	0	0	0	2	0	0	0	0	0	0	0	0	0	0	0	2	Post Plan submission windfall.
	19/0486/FUL	579176	236042	Full	Castle Hedingham	Hedingham	Rosemary Farm Rushley Green	0	0	0	0	1	0	0	0	0	0	0	0	0	0	0	0	1	Post Plan submission windfall. Change of use barn and holiday lets
	19/0972/FUL 20/0633/DAC	578503	235712	Full	Castle Hedingham	Hedingham	Land at 3 Castle Close	0	0	0	0	0	0	1	0	0	0	0	0	0	0	0	0	1	Post Plan submission windfall. Part garden. Building Regulations application submitted 20/00800/DOM
	18/516/FUL	577320	236108	Full	Castle Hedingham	Hedingham	Barn at Newmans Farm Yeldham Road	0	0	0	0	0	0	1	0	0	0	0	0	0	0	0	0	1	Post Plan submission windfall. Allowed on appeal 17.06.2019
	13/0687 19/01388/FUL	578653	235630	Full	Castle Hedingham	Hedingham	Land rear of 1 and 3 Castle Lane	0	0	0	0	0	0	0	1	0	0	0	0	0	0	0	0	1	
	17/1963/FUL	576414	234902	Full	Sible Hedingham	n Hedingham	Grassells High Street Green	0	0	0	0	0	0	0	0	0	0	0	0	0	0	0	0	0	Post Plan submission windfall but redevelopment; nil net gain
	19/1136/COUPA	576389	233862	Full	Sible Hedingham	n Hedingham	Cuckoos Farm Wethersfield Road	0	0	0	0	3	0	0	0	0	0	0	0	0	0	0	0	3	Post Plan submission windfall.
	19/0873/COUPA	574702	235274	Full	Sible Hedingham	n Hedingham	Meadowfield Farm barn Blois Hall Road	0	0	0	0	2	0	0	0	0	0	0	0	0	0	0	0	2	Post Plan submission windfall.
	17/0410/FUL	577795	233920	Full	Sible Hedingham	n Hedingham	3 Hills Road	0	0	0	0	1	0	0	0	0	0	0	0	0	0	0	0	1	Post Plan submission windfall. Redevelopment of outbuildings
	20/01619/FUL	578463	233884	Full	Sible Hedingham	n Hedingham	40 Alderford Street	0	0	0	0	0	0	0	1	0	0	0	0	0	0	0	0	1	Post Plan submission windfall. Demolition of warehouse and office, erection of dwelling
	18/00485/COUPA 18/01161/FUL 19/00395/LBC	588171	219815	Full	Feering	Kelvedon & Feering	Barn at Prested Hall Prested Hall Chase	0	0	0	0	0	0	1	0	0	0	0	0	0	0	0	0	1	Post Plan submission windfall.
KELV 335	17/0418/OUT 19/00607/NMA 19/00303/VAR 19/0079/REM 19/01025/FUL 18/00779/DAC 19/00142/DAC 21/00713/DAC	586051	219364	Full	Kelvedon	Kelvedon & Feering	Station Field, Land west of Kelvedon Station Station Road (Monks Farm)	0	0	0	0	0	50	50	50	50	38	0	0	0	0	0	0	238	The Full application was granted 02 March 2021. Site access has been implemented under the Outline permission for up to 250 dwellings. Development is planned to commence 5 April 2021, confirmation notice served on the Council by the developer CALA Homes.
	19/2260/FUL 20/01136/DAC	585963	218358	Full	Kelvedon	Kelvedon & Feering	The Old Bakery St Marys Square High Street	0	0	0	0	0	2	0	0	0	0	0	0	0	0	0	0	2	Post Plan submission windfall. Change of use from B1 office to 2 X 1 bed flats; Building Regulations Initial Notice submitted 20/00368/IN
	18/1164/FUL	586430	219136	Full	Kelvedon	Kelvedon & Feering	170 High Street	0	0	0	0	0	2	0	0	0	0	0	0	0	0	0	0	2	Post Plan submission windfall. Allowed on appeal 10.05.2019; Building Regs Initial Notice submitted, 19/00637/IN. Change of use from offices.
	16/2136/COUPA 17/590 20/00757/FUL	568657	226259	Full	Bardfield Saling	Rayne	Gentlemans Farm Barns The Street	0	0	0	0	0	0	4	0	0	0	0	0	0	0	0	0	4	
		569137	226178	Full	Great Saling	Rayne	Barn 1 Woolpits, Woolpits Road	0	0	0	0	1	0	0	0	0	0	0	0	0	0	0	0	1	Post Plan submission windfall. Barn conversion
	20/00910/DAC 20/00896/VAR	570186	225723	Full	Great Saling	Rayne	Great Saling Water Tower Grove Villas	0	0	0	0	0	0	1	0	0	0	0	0	0	0	0	0	1	Post Plan submission windfall.
	16/1782/FUL 20/00954/DAC	577933	221152	Full	Cressing	Silver End and Cressing	Land rear of 1-8 Leyfield Braintree Road	0	0	0	0	0	1	0	0	0	0	0	0	0	0	0	0	1	Post Plan submission windfall. New planning application pending consideration
	18/01498/FUL	577989	221101	Full	Cressing	Silver End and Cressing	Land adjacent Leyfield Braintree Road	0	0	0	0	0	6	0	0	0	0	0	0	0	0	0	0	6	Post Plan submission windfall. Pre development site clearance commenced
	18/1287/FUL 20/01230/DAC	578166	220817	Full	Cressing	Silver End and Cressing	Garage area and land at 15-16 The Close Tye Green	0	0	0	0	0	0	5	0	0	0	0	0	0	0	0	0	5	Post Plan submission windfall. Demolition of 12 unity-housing flats and 20 garages and construction of 17 affordable homes (21-bed bungalows, 11 2-bed houses and 43-bed homes for rent and shared ownership; Building Regulations Initial Notice submitted.

	nning Application erence	Ref	OS Grid Ref Northing	Planning Status	Parish	Ward	Name and address of site	Actual 2017/18	Actual 2018/19	Actual 2019/20	Actual 2020/21	2021/22	2022/23	2023/24	2024/25	2025/26	2026/27	2027/28	2028/29	2029/30	2030/31	2031/32	2032/33	Total Identified Supply 2017-2033	Notes
18/0	0920/FUL				1				1		1	1		r	1	1	1	1		1	r		1	1	
CRESS 201 20/0 21/0 21/0	01100/VAR 01101/VAR 01172/DAC 01173/DAC 01263/DAC	578906	220393	Full	Cressing	Silver End and Cressing	Land at Appletree Farm Polecat Road	0	0	0	0	0	30	35	13	0	0	0	0	0	0	0	0	78	Variation application has Resolution to Grant from Planning Committee 13 Oc 2020; developer Inland Ltd; Discharge of Conditions applications submitted
	069/FUL 20/00765/FUL	582746	218615	Full	Rivenhall	Silver End and Cressing	Barn at Ford Farm Church Road	0	0	0	0	0	1	0	0	0	0	0	0	0	0	0	0	1	Post Plan submission windfall. Revised plans permitted Feb 2021
18/2	2076/FUL	583410	216785	Full	Rivenhall	Silver End and Cressing	116 Oak Road	0	0	0	0	1	0	0	0	0	0	0	0	0	0	0	0	1	Post Plan submission windfall. Conversion 1 dwelling to 2 - net gain +
19/0	01472/FUL	581530	221332	Full	Silver End	Silver End and Cressing	Rainbows End Sheepcotes Lane	0	0	0	0	0	0	1	0	0	0	0	0	0	0	0	0	1	Post Plan submission windfall; allowed on appeal, conversion of stable
20/0	02050/FUL	581359	219295	Full	Silver End	Silver End and	Land adjacent Jubilee Cottage, on the East side of Western Road	0	0	0	0	0	0	1	0	0	0	0	0	0	0	0	0	1	Post Plan submission windfall.
SILV 383 19/0 20/0 20/0	00442/OUT 02095/VAR 01343/REM 01834/DAC	581541	219238	Full	Silver End	Cressing Silver End and Cressing	Land South of The Garden Field Western Road	0	0	0	0	0	0	20	25	0	0	0	0	0	0	0	0	45	Post Plan submission windfall. Outline application granted 30.09.2019. Reserved matters to be submitted within 18 months of outline approval development to take place within 2 years of approval of last reserved matters approval. Reserved Matters approved 19 February 2021.
	00280/DAC 1582/COUPA	577720	244564	Full	Belchamp St	Stour Valley North	Clare Downs Farm Hickford Hill	0	0	0	0	0	1	0	0	0	0	0	0	0	0	0	0	1	Developer Croudace Homes. Post Plan submission windfall permission. Building Regulations Initial
19/0	0605/FUL	580515	240589	Full	Paul Belchamp Walte	r Stour Valley North	Site of Barn on land opposite Birds Farm	0	0	0	0	0	1	0	0	0	0	0	0	0	0	0	0	1	Notice submitted 20/00165/IN Post Plan submission windfall permission. Redevelopment of
		583629	242374	Full	-	r Stour Valley North	Puttock End Home Farm Barn Otten Road	0	0	0	0	0	2	0	0	0	0	0	0	0	0	0	0	2	agricultural building, new build development Post Plan submission windfall permission. Barn conversion
	01696/FUL	583629	242374	Full		r Stour Valley North	Home Farm Otten Road	0	0	0	0	0	0	0	0	0	0	0	0	0	0	0	0	0	Post Plan submission windfall permission but replacement dwelling, n
		584784		Full	Borley	Stour Valley North	Borley Barns Hall Road	0	0	0	0	0	0	1	0	0	0	0	0	0	0	0	0	1	net change Post Plan submission windfall permission.
	01056/FUL	583976	242793	Full	Borley	Stour Valley North	Red House The Green	0	0	0	0	0	-1	0	0	0	0	0	0	0	0	0	0	-1	Post Plan submission windfall permission but conversion 2 dwellings 1, net loss -1
17/1	1912/FUL		244097	Full	Liston	Stour Valley North	Place Farm Barn Foxearth Road	0	0	0	0	0	0	1	0	0	0	0	0	0	0	0	0	1	Post Plan submission windfall permission. Barn conversion Post Plan submission windfall permission. Building Control Initial
	01857/DAC 00275/DAC	577878	239449	Full	Little Yeldham	Stour Valley North	Barns at Sewells Farm North End Road	0	0	0	0	0	0	3	0	0	0	0	0	0	0	0	0	3	Notice submitted BC/19/00775/IN
19/0	0504/FUL	577063	239056	Full	Little Yeldham	Stour Valley North	Barn at The Old Hyde Little Yeldham Road	0	0	0	0	0	0	2	0	0	0	0	0	0	0	0	0	2	Post Plan submission windfall permission. Conversion of barn to 2 dwellings
	01142/FUL	577191	239184	Full	Little Yeldham	Stour Valley North	70 Little Yeldham Road Little Yeldham	0	0	0	0	0	0	1	0	0	0	0	0	0	0	0	0	1	Post Plan submission windfall permission. Demolition of workshop an erection of dwelling
19/0 19/0 20/0	0016/FUL 00672/DAC 02020/DAC 01876/DAC 01910/DAC	576778	242385	Full	Ovington	Stour Valley North	Barn adj Granary Hall Clare Road	0	0	0	0	0	0	1	0	0	0	0	0	0	0	0	0	1	Barn conversion, Post Plan submission windfall permission. Building Control Initial Notice submitted
20/0	00480/FUL	580015	245492	Full	Pentlow	Stour Valley North	Storage Barn NE of Bower Hall, Bower Hall Lane	0	0	0	0	0	0	0	1	0	0	0	0	0	0	0	0	1	Barn conversion, Post Plan submission windfall permission
20/0	00437/FUL	580015	245492	Full	Pentlow	Stour Valley North	The Stable Barn NW of Bower Hall, Bower Hall Lane	0	0	0	0	0	0	0	1	0	0	0	0	0	0	0	0	1	Barn conversion, Post Plan submission windfall permission
		584930 590456	239046 234050	Full Full	Bulmer Bures	Stour Valley South Stour Valley South	Adjacent May Hill House Park Lane Adj Secretaries Water Lane	0	0	0	0	0	1 0	0	0	0	0	0	0	0	0	0	0	1	Post Plan submission windfall permission Post Plan submission windfall permission
	1007/COUPA	589849	234280	Full	Bures	Stour Valley South	Pen-Ian Lamarsh Hill	0	0	0	0	0	0	1	0	0	0	0	0	0	0	0	0	1	Post Plan submission windfall permission. Conversion of agricultura building
19/1	1589/FUL	589586	234880	Full	Lamarsh	Stour Valley South	The Cottages Bures Road	0	0	0	0	0	0	0	0	0	0	0	0	0	0	0	0	0	Post Plan submission windfall permission but redevelopment, nil net change
	01076/COUPA 00826/NMA	585696	238145	Full	Little Henny	Stour Valley South	Barn, Acorn Cottage Pitfield Green	0	0	0	0	0	0	1	0	0	0	0	0	0	0	0	0	1	Post Plan submission windfall permission Barn conversion
	1698/FUL	582914	236177	Full	Wickham St Paul	Stour Valley South	Land adj Kingsmead School Road	0	0	0	0	0	0	1	0	0	0	0	0	0	0	0	0	1	
20/0 21/0	1777/COUPA 00475/FUL 00090/DAC 1179/COUPA	583513 586704	235780	Full	Wickham St Pau Colne Engaine	I Stour Valley South The Colnes	Park Farm Park Road Countess Cross Farm Countesss Cross	0	0	0	0	0	0	1	0	0	0	0	0	0	0	0	0	1	Post Plan submission windfall permission Post Plan submission windfall permission
	1511/FUL	584748	230922	Full	Colne Engaine	The Colnes	Barn at Burtons Farm Booses Green Pebmarsh Road	0	0	0	0	0	0	1	0	0	0	0	0	0	0	0	0	1	Post Plan submission windfall permission
19/1	1902/FUL	585551	230036	Full	Colne Engaine	The Colnes	Lodge Bungalow Mill Lane	0	0	0	0	0	0	0	0	0	0	0	0	0	0	0	0	0	Post Plan submission windfall permission but nil net gain. Redevelopment of bungalow to 2-storey 4-bed house
20/0	01817/COUPA	584758	230191	Full	Colne Engaine	The Colnes	Brook Farm Station Road	0	0	0	0	0	0	5	0	0	0	0	0	0	0	0	0	5	Post Plan submission windfall permission. Prior approval for conversion of agricultural buildings
20/0	01395/FUL	585743	229020	Full	Earls Colne	The Colnes	9 Queens Road	0	0	0	0	0	0	0	0	0	0	0	0	0	0	0	0	0	Conversion of adricultural buildings Post Plan submission windfall permission but redevelopment, nil net
20/0	01167/FUL	586094	228291	Full	Earls Colne	The Colnes	54 Coggeshall Road	0	0	0	0	0	0	2	0	0	0	0	0	0	0	0	0	2	Change Post Plan submission windfall permission. Erection of 2 bungalows
18/0	0318/FUL	584618	235342	Full	Pebmarsh	The Colnes	Linkswood Stud Catley Cross	0	0	0	0	0	0	0	0	0	0	0	0	0	0	0	0	0	Post Plan submission windfall permission but nil net gain. Loss of temporary dwelling, replaced by permanent dwelling. Building Regs Initial Notice submitted, 20/00436/IN
19/1	1086/FUL	584618	235342	Full	Pebmarsh	The Colnes	Linkswood Stud Catley Cross	0	0	0	0	0	1	0	0	0	0	0	0	0	0	0	0	1	Erection of quarantine barn with integral dwelling; Building Regulations Initia Notice submitted 19/00311/IN
	00106/COUPA 01880/FUL	587830	230908	Full	White Colne	The Colnes	Little Catleys Farm Catley Road	0	0	0	0	0	0	1	0	0	0	0	0	0	0	0	0	1	Post Plan submission windfall permission. Prior approval for the char of use of agricultural building to a dwelling, subsequent permission for redevelopment of the agricultural building
20/0	01244/COUPA	586747	229450	Full	White Colne	The Colnes	Brooms Farm Colne Park Road	0	0	0	0	0	0	1	0	0	0	0	0	0	0	0	0	1	Post Plan submission windfall permission. Prior approval for the char of use of agricultural building to a dwelling Larger part of the barn)
20/0	01241/COUPA	586747	229450	Full	White Colne	The Colnes	Brooms Farm Colne Park Road	0	0	0	0	0	0	1	0	0	0	0	0	0	0	0	0	1	Post Plan submission windfall permission. Prior approval for the char of use of agricultural building to a dwelling (smaller part of the barn)
18/0	0569/COUPA	571140	233117	Full	Finchingfield	Three Fields	West End Barn, Sculpins Farm Sculpins Lane	0	0	0	0	0	1	0	0	0	0	0	0	0	0	0	0	1	
19/2	2203/COUPA	571235	233112	Full	Finchingfield	Three Fields	Barn south of Sculpins Farm Sculpins Lane	0	0	0	0	0	1	0	0	0	0	0	0	0	0	0	0	1	Post Plan submission windfall permission.
17/1	1872/COUPA	566801	233232	Full	Finchingfield	Three Fields	Garlands Farm Barn Brent Hall Road	0	0	0	0	1	0	0	0	0	0	0	0	0	0	0	0	1	Post Plan submission windfall permission.
18/1	1373/COUPA	571049	232685	Full	Finchingfield	Three Fields	Cottons Farm Sculpins Lane	0	0	0	0	2	3	0	0	0	0	0	0	0	0	0	0	5	Conversion of agricultural buildings; at Submission Plan 2017 had permissio for conversion to 3 dwellings, forecast development over 2018/19 to 2020/21 revised plans via Prior Approval have increased capacity.
									1		1	1	1	1		1	0	1		1	0	0	0	1	Post Plan submission windfall permission. Redevelopment of dwelling,

18/00799/ 19/0636/C 21/00390/ 20/0238/F 20/00832/ 20/01601/ 19/00205/ 17/1851/F 21/00881/ 19/0908/F	6/COUPA 90/FUL 8/FUL 32/FUL 01/COUPA 05/FUL 1/FUL	568116 568371 568417 569776 568009	232760 232140 232839 236319	Full Full	Finchingfield					•		I					I			•			1	2017-2033	3
19/0636/C 21/00390/ 20/0288/F 20/00832/ 20/01601/ 19/00205/ 17/1851/F 21/00881/	6/COUPA 90/FUL 8/FUL 32/FUL 01/COUPA 05/FUL 1/FUL	568371 568417 569776	232140 232839			Three Fields	Barns at Great Wincey Farm Brent Hall	0	0	0	0	0	2	0	0	0	0	0	0	0	0	0	0	2	Post Plan submission windfall permission. Conversion from offices;
20/0238/F 20/00832/ 20/01601/ 19/00205/ 17/1851/F 21/00881/	90/FUL 8/FUL 32/FUL 01/COUPA 05/FUL 1/FUL	568417 569776	232839		Finchingfield	Three Fields	Road Office at Finchingfield Nurseries Bardfeld	0	0	0	0	0	-	0	0	0	0	0	0	0	0	0	0	-	total site capacity 4 Post Plan submission windfall permission. Conversion from office to
20/00832/ 20/01601/ 19/00205/ 17/1851/F 21/00881/	32/FUL 01/COUPA 05/FUL 1/FUL	569776		Full	Finchingfield	Three Fields	Road Finchingfield Antiques Centre The Green	0	0	0	0	0	0	1	0	0	0	0	0	0	0	0	0	. 1	dwelling; current application for redevelopment Post Plan submission windfall permission. Conversion of dwelling to 2
20/01601/ 19/00205/ 17/1851/F 21/00881/	01/COUPA 05/FUL 1/FUL		2 SIN 31 U	Full	Finchingfield	Three Fields	Hole Farm Barn Stambourne Road	0	0	0	0	0	0	1	0	0	0	0	0	0	0	0	0	1	flats, net gain +1 Post Plan submission windfall permission. Redevelopment of barn
19/00205/ 17/1851/F 21/00881/	05/FUL	300003	232194	Full	Finchingfield	Three Fields	Favours Bardfield Road Finchingfield	0	0	0	0	0	0	1	0	0	0	0	0	0	0	0	0	1	Post Plan submission windfall permission. Windfall, conversion of
21/00881/		567733	230183	Full	Great Bardfield	Three Fields	27 The Bardfield Centre Braintree Road	0	0	0	0	0	0	2	1	0	0	0	0	0	0	0	0	3	agricultural building Post Plan submission windfall permission. Conversion of barn into a dwelling, conversion of adjacent former commercial building into a
19/0908/F	81/DAC	569094	230583	Full	Great Bardfield	Three Fields	Rosewood Mill Road	0	0	0	0	0	0	0	0	0	0	0	0	0	0	0	0	0	dwelling and erection of 1 new build dwelling. Post Plan submission windfall permission but replacement dwelling, nil net change. Building Regulations Initial Notice submitted March 2021.
	8/FUL	569094	230583	Full	Great Bardfield	Three Fields	Barn at Hill Farm Mill Road	0	0	0	0	0	0	1	0	0	0	0	0	0	0	0	0	1	Post Plan submission windfall. Conversion of barn to 1-bed dwelling. Building Regulations Initial Notice submitted March 2021.
19/01731/ 21/00520/		567673	231133	Full	Great Bardfield	Three Fields	Old Granary Cottage Bridge End	0	0	0	0	0	0	1	0	0	0	0	0	0	0	0	0	1	Post Plan submission windfall. Demolition of outbuilding and erection of dwelling. Revised plans submitted and pending consideration.
20/01415/		567863	230077	Full	Great Bardfield	Three Fields	Outbuilding at 8 Alienor Avenue	0	0	0	0	0	1	0	0	0	0	0	0	0	0	0	0	1	Post Plan submission windfall. Conversion of outbuilding to 1-bed house
18/0471/F 20/01219/	19/DAC	572837	228339	Full	Shalford	Three Fields	Nichols Farm Barn Braintree Road	0	0	0	0	0	1	0	0	0	0	0	0	0	0	0	0	1	Post Plan submission windfall. Conversion of barn
19/1802/F 19/02306/	06/DAC	571958	229237	Full	Shalford	Three Fields	Stoneley Park House The Chase	0	0	0	0	0	0	0	0	0	0	0	0	0	0	0	0	0	Post Plan submission windfall permission, but replacement dwelling, nil net change
20/01043/ 18/0392/F	2/FUL	572383		Full	Shalford	Three Fields	Shalford Hall Farm The Street Barn S of Hyde Farm Hyde Lane Blackmore	0	0	0	0	0	0	0	1	0	0	0	0	0	0	0	0	1	Post Plan submission windfall.
20/00327/ 20/01328/		573749	230248	Full	Wethersfield	Three Fields	End (Chestnut Barn)	0	0	0	0	0	1	0	0	0	0	0	0	0	0	0	0	1	Post Plan submission windfall. Barn conversion
19/1155/F		573873 570949	230875 231167	Full Full	Wethersfield Wethersfield	Three Fields Three Fields	Brook Cottage Blackmore End Land at 22 West Drive	0	0	0	0	0	1	0	0	0	0	0	0	0	0	0	0	1	Post Plan submission windfall. Post Plan submission windfall. Building Regulations Initial Notice
19/0302/F		575175	230943	Full	Wethersfield	Three Fields	Land adj Bakers Farm Bakers Farm Lane	0	0	0	0	0	1	0	0	0	0	0	0	0	0	0	0	1	submitted 20/00345/IN Post Plan submission windfall.
19/01674/		575193	230866	Full	Wethersfield	Three Fields	Blackmore End Bakers Farm Barn Bakers Farm Lane	0	0	0	0	0	0	0	2	0	0	0	0	0	0	0	0	3	Post Plan submission windfall. Barn conversions
20/00681/		573213	230293	Full	Wethersfield	Three Fields	Blackmore End	0	0	0	0	0	0	0	о 0	0	0	0	0	0	0	0	0	0	
		582079	214404	Full			Cottonwood Lodge Widleybrook Lane The Former Bakery rear of 83 Newland	0		-	0	0	3	0	0	0	0	0	0	0	0	0	-	-	Post Plan submission windfall. Redevelopment of dwelling, nil net gain
19/2295/C		562079	214404	Full	Witham	Witham Central	Street	U	0	0	v	v	3	0	0	U	v	•	v	0	0	U	0	3	Post Plan submission windfall. Conversion from offices
17/2256/F 20/00759/		582147	214464	Full	Witham	Witham Central	Land rear of 51-57 Newland Street	0	0	0	0	0	0	7	0	0	0	0	0	0	0	0	0	7	Post Plan submission windfall. Appeal allowed 06.09.2019 for 6 x 1 bed dwellings within courtyard development and 1 no. flat over garage
19/0594/F	4/FUL	582066	214523	Full	Witham	Witham Central	The Coach House Coach House Way	0	0	0	0	0	1	0	0	0	0	0	0	0	0	0	0	1	Post Plan submission windfall. Partial demolition of existing redundant coach house and conversion into a dwelling. Building Regulations Initial Notice submitted 20/00593/IN.
19/109/FL WIS 10X 19/02327/ 20/00384/		581294	213580	Full	Witham	Witham Central	Former Bowls Club And Land At Old Ivy Chimneys Hatfield Road	0	0	0	0	0	6	7	0	0	0	0	0	0	0	0	0	13	At Submission Plan 2017 site had Outline permission for 18 dwellings, forming part of a larger site with adjacent land which is now developed/under construction by the same developer as now has this site. Completion was forecast as 11 in 2019/20 and 7 in 2020/21. The outline permission expired Oct 2018 and Full permission for 13 dwellings on this part of the larger site was granted 25.11.2019. The developer is completing the conversion of New hyy Chimneys, adjacent, before starting on this site which is Phase 3 of the developer's overall lyy Chimneys development (the overall capacity has increased from 22 in 2017 to 27 in 2021).
20/00660/ 18/02010/		582241	214710	Full	Witham	Witham Central	Roslyn House 16 Newland Street	0	0	0	0	0	1	0	0	0	0	0	0	0	0	0	0	1	Post Plan submission windfall. Conversion from offices
20/01964/ 20/01963/ 20/01936/ 20/01936/ 20/01936/ 20/01939/ 20/01940/ 20/01940/ 20/01941/ 20/01944/ 20/01944/ 20/01944/ 20/01946/ 20/01946/	64/DAC 63/DAC 336/DAC 33/DAC 33/DAC 33/DAC 40/DAC 41/DAC 41/DAC 42/DAC 43/DAC 44/DAC	582078	214205	Full	Witham	Witham Central	Gimsons	0	0	0	0	0	0	32	45	0	0	0	0	0	0	0	0	77	At 2017 Plan Submission site was draft allocation; with estimated capacity of 50 dwellings and forecast completions 15 in 2020/21 and 35 in 2021/22. Full planning application for 78 dwellings (net 77) had Resolution to Grant but was then subject to consideration of possible call-in by Secretary of State. The SoS having decided to not call in the application, Full planning permission was granted 30.10.2020 with S106 signed, but was then subject to an application for judicial review, which was not granted. This has delayed start on site. Affordable housing to be as per 30% policy. Discharge of Conditions has been progressed and a Building Regulations Initial Notice submitted.
20/01379/	79/FUL		214657	Full	Witham	Witham Central	3 Freebournes Court Land Between Oomingmak And Newton	0	0	0	0	0	0	3	0	0	0	0		0	0	0		3	Post Plan submission windfall permission for conversion of offices
20/01355/ 20/01366/		582352 582208	214279 214458	Full	Witham Witham	Witham Central Witham Central	Maldon Road Land adjacent 4A/B/C/D Maldon Road	0	0	0	0	0	0	1	0	0	0	0	0	0	0	0	0	1	Post Plan submission windfall. Post Plan submission windfall.
18/0011/F 20/01851/	1/FUL	581931	215348	Full	Witham	Witham North	The Old Pool Club 49 Braintree Road	0	0	0	0	0	0	10	0	0	0	0	0	0	0	0	0	10	Post Plan submission windfall. Redevelopment to provide 8 X 1 bed flats and 2 X 2 bed flats.
15/1273/C 20/02073/ 21/00445/ WITN 426 21/00445/ 21/00482/ 21/00818/ 21/00818/ 21/001145/	3/OUT 19/0026/FUL 73/NMA 44/DAC 45/DAC 45/DAC 82/DAC 11/DAC 18/DAC 45/DAC	581569	216530	Full	Witham	Witham North	Land north of Conrad Road	0	0	0	0	45	61	44	0	0	0	0	0	0	0	0	0	150	At 2017 Plan Submission, site was draft allocation without permission; forecast completions starting with 10 in 2020/21 then 40 dpa. Outline application for 150 approved July 2017; following sale of site to developer Sanctuary Homes, full application submitted. Full permission granted 26 October 2020.
18/1293/F 20/00838/ 20/01688/ 21/00458/	38/DAC 88/FUL	581277	213481	Full	Witham	Witham South	Land to rear of Jack and Jenny Hatfield Road	0	0	0	0	0	1	0	0	0	0	0	0	0	0	0	0	1	Post Plan submission windfall. Building Regulations Initial Notice submitted 19/01101/IN, Revised plan submitted, for 2 dwellings instead of 1, pending consideration
20/0146/F 21/00318/	6/FUL	581807	214040	Full	Witham	Witham South	Land rear of 59 Bridge Street	0	0	0	0	0	0	0	1	0	0	0	0	0	0	0	0	1	Post Plan submission windfall. Revised plans submitted, pending consideration

Local Plan Site	Planning Application	OS Grid Ref	OS Grid Ref	Planning	Parish	Ward	Name and address of site	Actual	Actual	Actual	Actual	2021/22	2022/23	2023/24	2024/25	2025/26	2026/27	2027/28	2028/29	2029/30	2030/31	2031/32	2032/33	Total Identified	Notes
Allocation reference	reference	Easting	Northing	Status				2017/18	2018/19	2019/20	2020/21													Supply 2017-2033	3
					1		Former garage court Land adj 78				1	1			1	1	1	1	1			1		1	
	17/1199/FUL 19/0788/FUL	580667 580744	215480	Full	Witham Witham	Witham West Witham West	Speedwell Close The Victoria PH Powershall End	0	0	0	0	3	0	0	0	0	0	0	0	0	0	0	0	3	Post Plan submission windfall. Affordable housing. Post Plan submission windfall. Change of use PH to dwelling
	20/00185/FUL 21/00514/VAR	580744	215164	Full	Witham	Witham West	Former car park adj The Victoria PH	0	0	0	0	0	0	2	0	0	0	0	0	0	0	0	0	2	Post Plan submission windfall.
	18/0428/COUPA 18/02166/FUL	575211	238981	Full	Great Yeldham	Yeldham	Mannscross Workshop Stambourne Road	0	0	0	0	0	1	0	0	0	0	0	0	0	0	0	0	1	Post Plan submission windfall. Change of use from light industrial workshop. Building Regulations Initial Notice submitted 19/01125/IN.
GREY 274	19/01354/DAC 18/0312/FUL 21/00718/DAC 21/00867/NMA 21/01227/DAC	575819	238293	Full	Great Yeldham	Yeldham	Nuns Walk Field	0	0	0	0	3	30	0	0	0	0	0	0	0	0	0	0	33	At 2017 Submission Plan site was without permission with planning application submitted, capacity 29 and forecast completion 10 in 2020/21 and 19 in 2021/22. Revised plans submitted, capacity increased to 33 and full permission now granted. The site has recently been acquired by new developer Lawford Homes, builder Rose Builders; Discharge of Conditions in progress, non material amendment submitted to amend house types
	19/1411/COUPA	572623	238632	Full	Stambourne	Yeldham	Unit 3 Greenfields Farm Great Yeldham	0	0	0	0	0	1	0	0	0	0	0	0	0	0	0	0	1	Post Plan submission windfall. Conversion of office to residential, granted 11.10.2019
	20/00526/COUPA	572882	233859	Full	Toppesfield	Yeldham	Flowers Hall Farm Barn Gainsford End	0	0	0	0	0	0	1	0	0	0	0	0	0	0	0	0	1	Post Plan submission windfall. Conversion of barn
	20/00844/FUL	573965	237553	Full	Toppesfield	Yeldham	Land rear of Church Farm Farm Barn Church Lane	0	0	0	0	0	0	2	0	0	0	0	0	0	0	0	0	2	Post Plan submission windfall. Demolition of grain store and erection of 2 dwellings, windfall
							Sites with full permission and not yet under	-1	0	0	0	123	427	466	281	125	52	0	0	0	0	0	0	1,473	-
With Outline	Planning Permission	Major Dave	opmant				construction					-		-		-									1
with Outline	Planning Permission, not 18/01103/OUT	565631	opment 242229	Outline	Helions	Bumpstead	Land north west of Haverhill Road	0	0	0	0	0	0	5	0	0	0	0	0	0	0	0	0	5	Post Plan submission windfall. Reserved Matters submitted March
	21/00600/REM 17/0649/OUT	580419	222884	Outline	Bumpstead Bradwell	Coggeshall	Land at Rectory Meadow	0	0	0	0	0	0	3	0	0	0	0	0	0	0	0	0	3	2021. Site area 0.37 ha. Post Plan submission windfall. Redevelopment of commercial
	20/01897/OUT 20/01077/OUT	585795		Outline	Coggeshall	Coggeshall	8 Feering Road	0	0	0	0	0	0	0	0	0	0	0	0	0	0	0	0	0	buildings; allowed on appeal 15.02.2018. Site area 0.36 ha. Post Plan submission windfall. Redevelopment, nil net change
	18/1665/OUT 21/00822/FUL	579818	225297	Outline	Stisted	Coggeshall	Land off Rectory Road	0	0	0	0	0	0	3	0	0	0	0	0	0	0	0	0	3	Post Plan submission windfall. Site area 0.35 ha.
GOSF 217	17/0119/OUT 20/00376/DAC 20/00500/REM	578401	228541	Outline	Gosfield	Gosfield & Greenstead Green	10 New Road and land to the rear	0	0	0	0	0	0	3	4	0	0	0	0	0	0	0	0	7	Submission Plan forecast development to start 2020/21. Development of 8 homes on mainly industrial site, loss of 1 dwelling; net gain 7 new homes. Reserved Matters submitted 17.03.2020. Site area 0.49 ha. Reserved Matters approved 05.05.2021.
	19/00998/OUT 20/02244/REM 20/00376/DAC 21/00650/DAC	578454	228710	Outline	Gosfield	Gosfield & Greenstead Green	Land at Gosfield Tennis Club Braintree Road	0	0	0	0	0	0	0	5	0	0	0	0	0	0	0	0	5	Post Plan submission windfall. Allowed on appeal 22.05.2020; Inspecto noted that the site could come forward quickly. Site area 0.32 ha.
	19/1931/OUT 20/01898/REM 21/00972/FUL	577943	227736	Outline	Gosfield	Gosfield & Greenstead Green	Land adj White Ash House Braintree Road	0	0	0	0	0	0	2	0	0	0	0	0	0	0	0	0	2	Post Plan submission windfall. Allowed on appeal 17.07.2020. Site are 0.15 ha. Reserved Matters submitted, and Full application for access.
	20/00611/OUT	578790	230491	Outline	Gosfield	Gosfield & Greenstead Green	Woodstock Halstead Road	0	0	0	0	0	0	0	1	0	0	0	0	0	0	0	0	1	
	19/02042/PIP 21/00263/FUL	579444	231026	Permission in Principle	Greenstead Green & Halstead Rural	Gosfield & Greenstead Green	Land at Forest Nursery White Ash Green	0	0	0	0	0	0	1	0	0	0	0	0	0	0	0	0	1	Post Plan submission windfall; Permission in Principle granted on appeal 10.11.2020; technical details submitted 25.01.2021 and approved 12.04.2021. Site area 0.11 ha.
	19/01845/OUT	583426	234474	Outline	Little Maplestead	Gosfield & Greenstead Green	Land adj Kistum Cottage Cock Road	0	0	0	0	0	0	0	1	0	0	0	0	0	0	0	0	1	Post Plan submission windfall. Allowed on appeal 15.09.2020
	18/0082/OUT 19/00729/REM	574676	220948	Outline	Black Notley	Great Notley & Black Notley	Land rear of Green Gables London Road	0	0	0	0	0	0	5	0	0	0	0	0	0	0	0	0	5	Post Plan submission windfall. Reserved Matters submitted April 2019. Site area 0.35 ha.
	19/02225/OUT 20/02031/DAC 21/00027/DAC 20/02239/REM	574893	221740	Outline	Braintree	Great Notley & Black Notley	Land Adjacent King William PH London Road Braintree	0	0	0	0	0	0	0	4	0	0	0	0	0	0	0	0	4	Post Plan submission windfall. Site area stated as 0.49 ha. Reserved Matters pending consideration.
	19/00290/OUT	577232	234625	Outline	Sible Hedingham	Hedingham	Land at Littlefields Prayors Hill	0	0	0	0	0	0	1	0	0	0	0	0	0	0	0	0	1	Post Plan submission windfall. Appeal allowed 30.06.2020
	17/2263/OUT	587523	219956	Outline	Feering	Kelvedon & Feering	Bungalow Feering Lodge London Road	0	0	0	0	0	3	0	0	0	0	0	0	0	0	0	0	3	Post Plan submission windfall. Demolition of bungalow, erection 4 new homes. Site area 0.27 ha.
	20/01668/OUT	586160	218905	Outline	Kelvedon	Kelvedon & Feering	Land at Church Road, r/o 113-127 High Street	0	0	0	0	0	0	0	2	0	0	0	0	0	0	0	0	2	Post Plan submission windfall. Site area 0.09 ha
	19/1901/OUT 20/00324/OUT	584841		Outline	Bulmer	Stour Valley South	Land adjacent 3 Park Lane	0	0	0	0	0	0	0	1	0	0	0	0	0	0	0	0	1	Post Plan submission windfall. Post Plan submission windfall. Site area 0.1 ha. Full permission grante
	20/01933/FUL	590522	233947	Outline	Bures Hamlet	Stour Valley South	C Ambrose Motors 7 - 9 Colchester Road	0	0	0	0	0	0	0	4	0	0	0	0	0	0	0	0	4	11.02.2021 for demolition of existing buildings
	20/00483/OUT 20/02203/REM	581058	239031	Outline	Gestingthorpe	Stour Valley South	Canine Cottage Nether Hill	0	0	0	0	0	0	0	1	0	0	0	0	0	0	0	0	1	Post Plan submission windfall. Reserved Matters and Building Regulations Initial Notice submitted.
	20/00180/OUT	583259	236414	Outline	Wickham St Pau	Stour Valley South	Land To The Rear Of Orchard House The Green	0	0	0	0	0	0	0	4	0	0	0	0	0	0	0	0	4	Post Plan submission windfall. Site area 0.38 ha.
ļ	19/01956/OUT 21/00642/REM	584740	233827	Outline	Pebmarsh	The Colnes	Land north of Hamsters Close Oak Road	0	0	0	0	0	0	1	0	0	0	0	0	0	0	0	0	1	Post Plan submission windfall. Allowed on appeal. Reserved Matters pending consideration.
	19/02240/OUT	573332 576124	231385	Outline Outline	Wethersfield Great Yeldham	Three Fields Yeldham	Georgeanne House School Green Blackmore End Chapel House Leather Lane	0	0	0	0	0	0	0	0	0	0	0	0	0	0	0	0	0	Post Plan submission windfall, but replacement dwelling, nil net change. Post Plan submission windfall
L	20/00603/OUT	5/0124	20040U	ouune			Total non major development sites with outline	v	•	U		, v	Ŭ	Ŭ	-	, v	, v	Ĭ	v	v	, i i i i i i i i i i i i i i i i i i i	Ŭ	v	2	II OSET IGII SUDINISSION WINGIGN
							permission	0	0	0	0	0	3	24	29	0	0	0	0	0	0	0	0	56	
BOCN132	18/01318/OUT	577136	224812	Outline	Braintree	Bocking North	Land east of Broad Road, Strategic Growth Location	0	0	0	0	0	20	100	100	100	100	100	100	100	100	100	80	1,000	Submission Plan 2017 forecast 40 in 2020/21, 200 in 2021/22 and 150 dpa from then. Outline permission granted 31.03.2021; development forecast as indicated March 2021 by agent Barton Wilmore.
BOS6H	15/1319	575171	224503	Outline	Braintree	Bocking North (Phases 3 and 4) Bocking South (Phase 2)	Land West of Panfield Lane	0	0	0	0	0	0	0	0	0	26	105	105	105	105	105	85	636	See Phase 1, full permission for 189 dwellings, above: Site is a Strategic Growth Location; at Submission Plan 2017 the overall site was without permission with a capacity of 600 homes and forecast to start completions wi 50 completions in 2019/20, 90 dpa from then on. The Growth Location includes non-residential development as well as housing; the total dwelling capacity has increased to 825. Master Layout Plan agreed and Hybrid planning permission granted March 2020, including Outline permission for 63
	17/1304/OUT 20/00008/PPA 21/00213/DAC	576986	226494	Outline	Braintree	Bocking North	Land off Church Street, North of Grove Field High Garrett	0	0	0	0	0	0	50	50	50	50	50	15	0	0	0	0	265	homes on Phase 2. Post Plan submission windfall. Allowed on appeal 17.08.2020. Design Code and Reserved Matters Draft PPA submitted 14 Dec 2020 (20/00008/PPA), on behalf of developer Redrow Homes.
	18/00092/OUT 20/02213/DAC	574156	223030	Outline	Braintree	Bocking South	Land north of Rayne Road (Rayne Lodge Farm Phase 2)	0	0	0	0	0	0	0	10	35	0	0	0	0	0	0	0	45	Site added post Submission Plan 2017. Outline planning permission granted 29.11.2018. Includes 14 affordable homes.
	20/02213/DAG				1	1	raini riidse 2)				I	I			I	I	I		1	I				ı	granted 29.11.2010. Includes 14 attordable nomes.

574719 221049 REG106 Black Notley

BLAN 633 20/01515/FUL

Great Notley and Black Notley Land rear of 197 London Road

0

0

Local Plan Site Allocation reference	Planning Application reference	OS Grid Ref Easting	OS Grid Ref Northing	Planning Status	Parish	Ward	Name and address of site	Actual 2017/18	Actual 2018/19	Actual 2019/20	Actual 2020/21	2021/22	2022/23	2023/24	2024/25	2025/26	2026/27	2027/28	2028/29	2029/30	2030/31	2031/32	2032/33	Total Identified Supply 2017-2033	Notes
COGG 182	17/02246/OUT 20/00038/REM 19/02072/VAR 20/00519/NMA 20/00419/DAC	585839	223041	Outline	Coggeshall	Coggeshall	Land north of Colchester Road	0	0	0	0	0	0	25	75	75	75	50	0	0	0	0	0	300	Post Plan submission windfall. Developer Bovis Homes. Conditions include reserved matters to be submitted within 18 months of outline approval, and development to take place within 2 years of approval of last of the reserved matters to be approved. Reserved Matters submitted 8 Jan 2020. Variation application approved with new S106 16.09.2020, Reserved Matters can now be progressed; validated 16.09.2020. Developer stated site is under its control
GOSF 252 GOSF 253	17/1066/OUT 20/00653/REM	578113	230159	Outline	Gosfield	Gosfield & Greenstead Green	Land to the West of Hedingham Road	0	0	0	0	0	0	12	23	0	0	0	0	0	0	0	0	35	Post Plan submission windfall. Reserved Matters submitted 17.04.2020; developer Abbey Developments; officer recommendation to approve
	17/0503/OUT	574656	220695	Outline	Black Notley	Great Notley & Black Notley	Land south of Longmead Court Nursing Home London Road	0	0	0	0	0	0	5	0	0	0	0	0	0	0	0	0	5	Post Plan submission windfall. Formerly part of the amenity land to the adjacent care home. Site area stated as 0.5146, site set back and includes shared access road to London Road
	18/00774/OUT 20/02238/REM	580708	230162	Outline	Halstead	Halstead Trinity	Land West of Mount Hill	0	0	0	0	0	0	10	25	25	11	0	0	0	0	0	0	71	Post Plan submission windfall. Developer Stonebond Properties (Chelmsford) Limited. Reserved Matters submitted 24.12.2020, scheduled for consideration at Planning Committee 25.05.201, with
HATR306	18/01876/OUT	581032	229358	Outline	Halstead	Halstead Trinity	Land North of Oak Road	0	0	0	0	0	0	20	25	25	0	0	0	0	0	0	0	70	officer recommendation for approval Post Plan submission windfall.
HATR309	16/1646/OUT	580562	229970	Outline	Halstead	Halstead Trinity	Land adjacent Blamsters Mount Hill (specialist	0	0	0	0	0	0	0	6	19	0	0	0	0	0	0	0	25	Outline permission for 16 supported living homes and 9 market homes, Resolution to Grant Planning Committee 20 Nov 2018, decision issued with
	16/1813/OUT 20/00002/S106A 20/00004/S106A 20/01233/DAC 20/01329/VAR 20/01329/VAR 20/0237/DAC 20/0237/DAC 20/01988/DAC	578922	211426	Outline	Hatfield Peverel	Hatfield Peverel & Terling	housing) Land south of Stonepath Drive	0	0	0	0	0	20	50	50	20	0	0	0	0	0	0	0	140	S106 signed 30 April 2020. Post Plan submission windfall. Site acquired by Bellway Homes; Reserved Matters submitted November 2020 and pending determination with officer recommendation for approval; scheduled to be considered at Planning Committee 11.05.2021. Building Regs Initial Notice submitted October 2020.
	17/2271/OUT 19/00819/DAC 20/02128/REM	586242	219574	Outline	Kelvedon	Kelvedon & Feering	Land adjacent Watering Farm Coggeshall Road	0	0	0	0	0	10	25	0	0	0	0	0	0	0	0	0	35	Post Plan submission windfall. Outline application approved 4.1.2019. Reserved Matters submitted 15.12.2020
	18/00549/OUT	578302	221686	Outline	Cressing	Silver End and Cressing	Land between Long Green and Braintree Road, Long Green	0	0	0	0	0	0	10	50	50	50	50	40	0	0	0	0	250	Post Plan submission windfall. Allowed on appeal 14.12.2020
	19/01947/OUT	582282	216639	Outline	Rivenhall	Silver End and Cressing	Land Adjacent Glebe Farm Rectory Lane	0	0	0	0	0	0	0	3	0	0	0	0	0	0	0	0	3	Post Plan submission windfall. Site area 0.576 ha.
	17/1769/OUT	585186	228857	Outline	Earls Colne	The Colnes	Land East of Morleys Road	0	0	0	0	0	0	20	0	0	0	0	0	0	0	0	0	20	Post Plan submission windfall.
EARC 225	20/02205/REM 15/1580/OUT 20/02206/DAC 20/02207/DAC	585313	228908	Outline	Earls Colne	The Colnes	Land Rear Of 12 To 24 Halstead Road	0	0	0	0	0	0	15	30	35	0	0	0	0	0	0	0	80	At Submission Plan 2017, site was draft allocation without permission and outline application submitted, with forecast delivery 15 in 2018/19, 30 in 2019/20, 30 in 2020/21 and 5 in 2020/22. Reserved Matters submitted Dec 2020, along with Discharge of Conditions applications. Developer Persimmon Homes
	18/1442/OUT 18/1443/OUT 21/00669/FUL	568188	232734	Outline	Finchingfield	Three Fields	Land West of Hill House Brent Hall Road	0	0	0	0	0	0	0	11	0	0	0	0	0	0	0	0	11	Post Plan submission windfall. Appeal allowed 28.01.2020; appellant submitted in evidence that "The appeal site is an example of a small/medium sized site proposed to be developed by a small regional housebuilder and will be built out quickly to contribute towards boosting the supply of housing ' Full application for 11 dwellings submitted 26.02.2021, pending consideration
	19/00069/OUT	568295	232301	Outline	Finchingfield	Three Fields	Land West of Bardfield Road	0	0	0	0	0	0	0	20	30	0	0	0	0	0	0	0	50	Post Plan submission windfall. Allowed on appeal November 2020
WIS 06	15/0430/OUT 19/01040/FUL 20/01434/FUL 20/01571/VAR 21/00249/REM	580719	213366	Outline	Witham	Witham Central	Phases 3B, 4 South West Witham Growth Location, off Hatfield Road	0	0	0	0	0	60	60	60	36	0	0	0	0	0	0	0	216	Developer Redrow Homes. Reserved Matters on Phases 3B and 4 in preparation Summer 2019. Infrastructure plan application submitted for Phase 3B/4. Reserved Matters submitted 22.01.2021, but clarification sought from developer - VAR application showed 210. Includes 65 affordable. See comments on Phases under construction, above; at Submission Plan 2017 the overall site had outline permission with no Reserved Matters approved; the forecast delivery to date has been exceeded.
WIS 06	15/0430/OUT 20/01571/VAR	580719	213366	Outline	Witham	Witham Central	Phase 5 South West Witham Growth Location, off Hatfield Road, and Land to the north of the school site	0	0	0	0	0	0	0	0	30	60	51	0	0	0	0	0	141	Developer Redrow Homes. Reserved Matters plans in preparation. Variation application shows capacity up to 142 plus 5 on a land parcel previously identified for a layby on land north of the school site, but REM now submitted for Ph. 3 and 4 shows 216 rather than the 210 in the VAR application, which controlled to the 665 site total specified in the VAR application reduces the residual for Phase 5 by 6 to 141 (incl the 5 on the layby land). See comments on Phases under construction, above; at Submission Plan 2017 the overall site had outline permission with no Reserved Matters approved; the forecast delivery to date has been exceeded.
WIS 09	12/1071/OUT	581249	213244	Outline	Witham	Witham South	Land south of Maltings Lane, Gershwin Park, Land North East Of Reid Road	0	0	0	0	0	0	0	24	0	0	0	0	0	0	0	0	24	Remainder of new neighbourhood site; the residual capacity from the outline consent is 63, but it is expected that the site will come forward for a C2 Use Class care home and C3 Use Class development. The estimated 24 dwellings C3 is based on that; there may be potential for some increase in capacity subject to satisfying development management planning criteria on amenity, layout, design. Submission Draft Plan forecast 30 completions in 2020/21 and 33 in 2021/22, based on development being all C3 Use Class.
							Sites with outline planning permission, major	0	0	0	0	0	110	402	562	530	372	406	260	205	205	205	165	3422	7
							development sites	5			L			702	002	000	512	-700	200	200	200	200	1.00	0722	
Sites With a	Resolution to Grant																								
BOCN137	19/00786/OUT	575054	225227	REG106	Braintree	Bocking North	Towerlands Park	0	0	0	0	0	0	35	60	60	60	60	60	60	60	60	60	575	At Submission Plan 2017, site had estimated capacity of 600 and forecast completions 50 in 2020/21 and 100 da from then. Outline planning application for 575 dwellings has Resolution to Grant from Planning Committee 22 September 2020; Reserved Matters for Phase 1, 120 dwellings, planned to be submitted soon after outline decision issued. Outline permission granted 9 April 2021.
			-		1	T			Т	Г	T	Г	Г		r i	Г	Г	1	Г	Г	Г	1	T	Г	

0 0 0 10 0 0 0 0 0 0 0

60	60	575	At Submission Plan 2017, site had estimated capacity of 600 and forecast completions 50 in 2020/21 and 100 da from then. Outline planning application for 575 dwellings has Resolution to Grant from Planning Committee 22 September 2020; Reserved Matters for Phase 1, 120 dwellings, planned to be submitted soon after outline decision issued. Outline permission granted 9 April 2021.
0	0	10	Forecast in Submission Plan 2017 was 10 in 2023/24. Site is now the subject of a Full planning application for 10 dwellings pending determination, with a Resolution to Grant (S106) from Planning Committee 31 March 2021.

#### Appendix 1: Full Housing Trajectory: Submission Draft Local Plan 2017 trajectory updated to 31 March 2021

Local Plan Site Allocation reference	Planning Application reference	OS Grid Ref Easting	OS Grid Ref Northing	Planning Status	Parish	Ward	Name and address of site	Actual 2017/18	Actual 2018/19	Actual 2019/20	Actual 2020/21	2021/22	2022/23	2023/24	2024/25	2025/26	2026/27	2027/28	2028/29	2029/30	2030/31	2031/32	2032/33	Total Identified Supply 2017-2033	Notes
	19/02304/OUT	581503	230176	REG106	Halstead	Halstead Trinity	Phase 2 Former PLC Hunwicks site Kings Road	0	0	0	0	0	0	0	21	0	0	0	0	0	0	0	0	21	Residential potential added since Submission Plan 2017, which proposed the site as a Comprehensive Development Area allocation - no residential capacity was shown, mix of uses not known at that stage. Phase 1 (7 dwellings) is under construction; Phase 2 is an outline application with a Resolution to Grant from Planning Committee 2 March 2021 for mixed use development including 21 dwellings (of which 6 X 1 bed flats are proposed to be affordable). Planning permission issued with S106 Agreement 23 April 2021
							Sum Sites with a Resolution to Grant at 31.03.2021	0	0	0	0	0	0	45	81	60	60	60	60	60	60	60	60	606	
							Plus Windfall allowance	0	0	0	0	0	0	75	75	75	75	75	75	75	75	75	75	750	
							Minus lapse rate				0	-15	-15	-15	-15	-15	-15	-15	-15	-15	-15	-15	-15	-180	
							Forecast supply before allocations (without permission) added, C3 use class	492	534	883	847	1,118	1,165	1,315	1,148	886	562	526	380	325	325	325	285	11,116	
Local Plan A	locations (Without Planni	ng Permissi	on or Reso	lution to Grar	nt at 31.03.2021)																				
BOCN127		576429	224407	Without	Braintree	Bocking North	Land off Elizabeth Lockhart Way	0	0	0	0	0	9	0	0	0	0	0	0	0	0	0	0	9	At Submission Plan the estimated capacity was 10 with forecast completion 2019/20; a full planning application is in preparation, expected to be submitted
BOS16H		575750	224070	Without	Braintree	Bocking South	Land at Harkilees Way	0	0	0	0	0	0	0	11	0	0	0	0	0	0	0	0	11	2021 with a capacity of 9. Local Authority owned development site; within development boundary. At Submission Plan 2017 was forecast completion 2019/20. Full application is
BRC34H		576014	222813	Without	Braintree	Braintree Central & Beckers Grn	Land rear of 138-142 (Kwik Fit) South Street	0	0	0	0	0	0	0	0	0	0	0	10	0	0	0	0	10	currently in preparation for submission, 2021/22. Site was proposed in Pre Submission Draft SADMP and forecast 2022/23; no recent applications.
BRE 17H		577602	222336	Without	Braintree	Braintree Central & Beckers Grn	Land at 302 Cressing Road	0	0	0	0	0	0	0	0	0	0	0	0	0	0	10	0	10	
BRS35H	14/1115	576033	221930	Without	Braintree	Braintree South	The Rose and Crown PH site Masefield Road	0	0	0	0	0	0	0	0	11	0	0	0	0	0	0	0	11	Cleared brownfield site. At Submission Plan 2017 the then current permission for 14 was forecast to be completed 2018/19 but permission expired, although a Discharge of Conditions application was being prepared. The estimated capacity has been reduced because of changes design, parking and amenity standards.
COGG 174	21/00671/FUL	585659	222622	Without	Coggeshall	Coggeshall	Cookfield, East Street	0	0	0	0	0	15	0	0	0	0	0	0	0	0	0	0	15	At Submission Plan 2025 capacity was estimated at 25 and completion was forecast as 2020/2021. Full application for 20 dwellings submitted 26.02.2021, pending consideration; Coggeshall Neighbourhood Plan includes the site for "around 15" dwellings; subject to obtaining permission the site capacity may increase to 20 as per the current planning application.
BLAN 110, BLAN 114, BLAN 116, BLAN 117		575312	221026	Without	Black Notley	Great Notley and Black Notley	Land east of Great Notley, Strategic Growth Location	0	0	0	0	0	0	75	195	195	195	195	195	195	195	195	115	1,750	Submission Plan 2017 forecast completions starting in 2023/24 at 150 dpa for 3 years, to 2025/26; increasing to 200 dpa 2026/27 to 2032/33. Total estimated site capacity 1750. Consortium of 4 developers now established and delivery forecast now as advised by developer representative.
HASA 295		582381	230571	Without	Halstead	Halstead St Andrews	The old wood yard site Fenn Road	0	0	0	0	0	0	0	0	0	0	0	0	30	0	0	0	30	At Submission Plan 2017 forecast completion was 10 in 2020/21 and 20 in 2021/22. Planning application in preparation, capacity of site may increase if permission granted.
HASA 287		581448	230520	Without	Halstead	Halstead St Andrews	Land east of the High Street, off St Andrews Road	0	0	0	0	0	0	0	0	0	0	0	0	0	0	0	0	0	At Submission Plan 2017 estimated capacity was 50, completion forecast 2022/23. Outline planning application BTE/18/02084/OUT for up to 73 dwellings was dismissed at appeal 09.12.2019 - APP/Z1510/W/19/3224638 refers, Parkland Developments. Taking into account the appeal decision findings on constraints affecting the site including heritage, and access, residential development potential is likely to be limited to small scale.
HASA 289	15/1457/FUL	582391	230844	Without	Halstead	Halstead St Andrews	Land East of Cherry Tree Rise	0	0	0	0	0	0	0	10	10	0	0	0	0	0	0	0	20	At Submission Plan 2017 the site was owned by a homebuilder and had Full planning permission for 20 dwellings completion was forecast starting with 5 in 2019/20, then 8 in 2020/21 and 7 in 2021/22. The site was subsequently sold to a housing association; the permission expired 12.01.2020 and a new full planning application, for affordable housing, is currently in preparation.
HTR 6H		581066	230357	Without	Halstead	Halstead Trinity	Senior Citizens Centre site New Street	0	0	0	0	0	0	0	0	6	0	0	0	0	0	0	0	6	Site area 0.18 ha. Local Authority owned cleared brownfield site within development boundary, proposed for small scale development; planning application in preparation. Submission Plan 2017 forecast completion 2021/22.
SIBH377	18/02154/FUL	577385	234595	Without	Sible Hedingham	Hedingham	Former Tanners Dairy Prayors Hill	0	0	0	0	0	0	0	25	25	0	0	0	0	0	0	0	50	At Submission Plan 2017 completion forecast was 25 dpa 2022/23-2023/24. Current Full planning application from Halstead Residential Limited for 51 dwellings, pending consideration (revised plans submitted March 2021)
FEER232, FEER233		590242	224111	Without	Feering	Kelvedon & Feering	Strategic Growth Location, Land south of Feering/west of A12	0	0	0	0	0	0	0	0	60	100	100	100	100	100	100	95	755	Site promoter Crown Estates plans to submit Outline planning application Q2 2022/23, Reserved Matters to be submitted Q2 2024/25, work planned to start on site 2025. Since Submission Plan 2017 trajectory, permission has been granted for Phase 1 to be developed first, 16/00569/OUT granted December 2017, Reserved Matters approved for 162 dwellings June 2020. Completions began ahead of 2017 forecast, with the first 6 dwellings completed on Phase 1 (above) 2020/21, Taking the site overall in comparison to the 2017 trajectory forecast of 750 supply to 2033, completions stiming with 50 in 2025/26 and then 100 dpa 2026-2033, 750 total; the comparable estimated total supply is now 997 (162 + 795 + 40 from site below), with completions 6 in 2020/21, 59 in 21/22, 60 in 2022/24, 0 in 2022/24, di na 2024/25, and then 100 dpa from 2025/6 being 40 from a land parcel at Inworth Road and 60 from the first year of the Crown Estates owned land.
FEER 230		590242	224111	Without	Feering	Kelvedon & Feering	Strategic Growth Location, Land parcel Land off Inworth Road, south of Feering/west of A12	0	0	0	0	0	0	0	0	40	0	0	0	0	0	0	0	40	Submission Plan 2017 forecast development 2024/25; prospective developer Countryside Properties

#### Appendix 1: Full Housing Trajectory: Submission Draft Local Plan 2017 trajectory updated to 31 March 2021

Local Plan Site Allocation reference	Planning Application reference	OS Grid Ref Easting	OS Grid Ref Northing	Planning Status	Parish	Ward	Name and address of site	Actual 2017/18	Actual 2018/19	Actual 2019/20	Actual 2020/21	2021/22	2022/23	2023/24	2024/25	2025/26	2026/27	2027/28	2028/29	2029/30	2030/31	2031/32	2032/33	Total Identified Supply 2017-2033	Notes
SILV 388		580083	219575	Without	Silver End	Silver End and Cressing	l Crittall Works site	0	0	0	0	0	0	0	0	0	0	0	0	0	0	0	65	65	The site was allocated in Local Development Framework Core Strategy 2011. Submission Plan 2017 forecast development as 65 dwellings with estimated completion 2022/23. There have been discussions between the Council and the landowner at several times over past years, most recently 2019/2020. The Council wishes to see the site brought back into beneficial use as a mixed use development, including retaining and reusing the non designated heritage assets on the site. The site is within a Conservation Area, and a Master Plan for the development is required. Landowner Parham Holdings declined request to provide information on deliverability, expected timing or constraints unless the Council paid £250. Taking this into account, the forecast delivery has been set back to the end of the Plan Period.
WCH14CD		582040	214542	Without	Witham	Witham Central	Land at Newlands Centre Newland Street	0	0	0	0	0	0	0	0	0	15	0	0	0	0	0	0	15	Part of regeneration proposals for Newlands area, involving redevelopment of retail units. Submission Plan 2017 forecast 15 completions, in 2029/30. A planning application is expected to be submitted 2022/23; part of the site is available currently but part does not become available for development until 2023/24. Taking into account information now available, the updated trajectory has brought forward the timing of development
HATF315 HATF316	19/01896/OUT	580400	213072	Without	Witham Central	Witham Central	Land at Wood End Farm	0	0	0	0	0	0	0	90	104	104	69	33	0	0	0	0	400	Submission Plan 2017 forecast was capacity of 450, 50 completions in 2028/29 and 100 dpa 2029/30-2032/33, with a comment that the site was being marketed and may come forward earlier. The site is now controlled by developer Countryside Properties and an Outline planning application is pending consideration for 400 dwellings plus a site for a care home. The delivery forecast is provided by the developer.
WITCN425		581938	215268	Without	Witham	Witham North	Chipping Hill Industrial Estate	0	0	0	0	0	0	0	0	0	0	0	0	0	0	0	30	30	This is a brownfield site currently occupied by existing residential and commercial uses, and has been included in response to a submission from the Call for Sites. The Submission Plan trajectory 2017 included the completions in 2022/23. Although nearby commercial uses at Braintree Road have been converted to residential, there has been no further discussion on this site and the estimated timing has been set back to the end of the Plan Period.
WITN 429	19/00014/FUL	582163	216135	Without	Witham	Witham North	Rickstones Neighbourhood Centre, land at Dorothy Sayers Drive/Laburnum Avenue	0	0	0	0	0	0	0	0	0	14	0	0	0	0	0	0	14	Submission Plan 2017 forecast net supply of 13 dwellings 2023/24. Full planning application submitted for redevelopment with net gain of 14 homes (loss of 7 existing flats, development of mixed use development including 21 flats); the application is pending consideration and revised plans are being produced. The forecast timing has been set back to allow for continued negotiations on the current application, gaining permission, the existing uses on the site to be vacated and the buildings demolished and site cleared and prepared for development, before the development takes place and is completed.
WITN427		581704	216515	Without	Witham	Witham North	Land north of Conrad Road	0	0	0	0	0	0	0	0	0	0	0	0	0	0	10	0	10	The Submission Plan 2017 trajectory estimated development in 2022/23. The site is Council owned, and preliminary discussions have taken place about a possible development scheme. The site is adjacent a large development site which now has Full planning permission. The current trajectory has set back the delivery forecast to near the end of the Plan period; this is a conservative forecast and the site may come forward earlier.
							Sum of draft allocation sites without permission or Resolution to Grant	0	0	0	0	0	24	75	331	451	428	364	338	325	295	315	305	3251	
							Sum total supply (C3 Use Class only)	492	534	883	847	1,118	1,189	1,390	1,479	1,337	990	890	718	650	620	640	500	14,367	
							Sum total supply (CS Use Class Only)	492	554	000	04/	1,110	1,109	1,390	1,479	1,337	990	090	1 10	000	020	040	590	14,307	

#### Appendix 2 List of Braintree Local Plan Review (RLP) and Core Strategy Policies Superseded by Local Plan 2033

### Appendix 2 List of Braintree Local Plan Review (RLP) and Core Strategy Policies Superseded by Local Plan 2033

New Policy Number	Policy	Replaces Policy
SP1	Presumption in Favour of Sustainable Development	-
SP2	Spatial Strategy for North Essex	CS1
SP3	Meeting Housing Needs	CS2
SP4	Providing for Employment and Retail	CS4
SP5	Infrastructure and Connectivity	CS11
SP6	Place Shaping Principal	CS9
SP7	Development and Delivery of New Garden Communities in North Essex	-
SP8	Tendring/Colchester Borders Garden Community	-
SP9	Colchester/Braintree Borders Garden Community	-
SP10	West of Braintree New Garden Community	-
LPP1	Development Boundaries	-
LPP2	Location of Employment Land	CS4
LPP3	Employment Policy Areas	RLP33
LPP4	Kelvedon Park	-
LPP5	Allshot's Farm	-
LPP6	Business Parks	RLP29
LPP7	Design and Layout of Employment Policy Areas and Business Uses	<del>RLP31, RLP34,</del> <del>RLP35</del>
LPP8	Rural Enterprise	CS5
LLP9	Tourist Development within the countryside	RLP143, RLP144, RLP145, RLP146
LPP10	Retailing and Regeneration	CS6

LPP11	Primary Shopping Areas	RLP112 RLP116
LPP12	District Centre	CS6
LPP13	Freeport Braintree Village <sup>MM1</sup> Outlet Centre	CS6
LPP14	Leisure and Entertainment	RLP118 RLP119
LPP15	Retail Warehouse Development	RLP118 RLP 119
LPP16	Retail Site Allocations	CS6
LPP17	Housing Provision and Delivery	CS1
LPP18	Strategic Growth Location - Land East of Great Notley, south of Braintree	-
LPP19	Strategic Growth Location - Land East of Broad Road, Braintree	-
LPP20	Strategic Growth Location - Former Towerlands Park Site	-
LPP21	Strategic Growth Location - North West Braintree	CS1 CS4
LPP22	Strategic Growth Location - Land at Feering	-
LPP23	Strategic Growth Location - Wood End Farm, Witham	CS1
LPP24	Comprehensive Redevelopment Area - Land East of Halstead High Street	RLP121
LPP25	Specialist Housing - Mount Hill, Halstead	-
LPP26	Comprehensive Redevelopment Area - Factory Lane West/Kings Road Halstead	-
LPP27	Comprehensive Redevelopment Area - Former Dutch Nursery, West Street, Coggeshall	-
LPP28	Comprehensive Redevelopment Area - Kings Chase, Witham	-
LPP29	Comprehensive Redevelopment Area - Newlands Precinct	-
LPP30	Comprehensive Redevelopment Area - Rickstones Neighbourhood Centre	-
LPP31	Comprehensive Redevelopment Area - Land between A12 and GEML, Hatfield Peverel	-

LPP32	Residential Allocation - Gimsons, Witham	-
LPP33	Affordable Housing	CS2
LPP34	Affordable Housing in the Countryside	RLP6 CS2
LPP35	Specialist Housing	RLP19 RLP20 RLP21
LPP36	Gypsy and Traveller and Travelling Showpersons' Accommodation	RLP23 CS3
LPP37	Housing Type and Density	RLP8
LPP38	Residential Alterations, Extensions and Outbuildings	RLP6, RLP19 RLP20 RLP21
LPP39	Replacement Dwellings in the Countryside	RLP15
LPP40	Rural Workers Dwellings in the Countryside	RLP12 RLP13
LPP41	Infill Developments in Hamlets	RLP16
LPP42	Residential Conversion of Buildings in the Countryside	RLP38
LPP43	Garden Extensions	RLP25 RLP26
LPP44	Sustainable Transport	RLP49, RLP50, RLP51, RLP52, RLP53, RLP54, RLP55
LPP45	Parking Provision	RLP56
LPP46	Protected Lanes - moved to after LPP72	RLP87
LPP47	Transport Related Policy Areas	RLP58 RLP59
LPP48	New Road Infrastructure	RLP61
LPP49	Broadband	RLP161 - no policy explicitly
LPP50	Built and Historic Environment	-
LPP51	An Inclusive Environment	-
LPP52	Health and Wellbeing Impact Assessment	-
LPP53	Provision of Open Space, Sport and Recreation	CS10
LPP54	Equestrian Facilities	RLP85

LPP55	Layout and Design of Development	RLP9 RLP90
LPP56	Conservation Areas	RLP95 RLP96 RLP97
LPP57	Demolition in Conservation Areas	-
LPP58	Shop Fronts, Fascias and Signs in Conservation Areas	RLP108 RLP117
LPP59	Illuminated Signs in Conservation Areas	A RLP109 RLP117
LPP60	Heritage Assets and their Settings	RLP99 RLP100 RLP101
LPP61	Demolition of Listed Buildings or Structures	RLP99
LPP62	Enabling Development	RLP102
LPP63	Archaeological Evaluation, Excavation and Recording	RLP104 RLP105 RLP106
LPP64	Educational Establishments	RLP150
LPP65	Local Community Services and Facilities	RLP128 RLP151
LPP66	Cemeteries and Churchyards	-
LPP67	Natural Environment and Green Infrastructure	CS8
LPP68	Protected Species, Priority Spaces and Priority Habitat	RLP84
LPP69	Tree Protection	-
LPP70	Protection, Enhancement, Management and Monitoring of Biodiversity	-
LPP71	Landscape Character and Features	RLP79 RLP80
LPP72	Green Buffers	-
Moved LPP	Protected Lanes - Moved from LPP46	RLP87
LPP73	Protecting and Enhancing Natural Resources, Minimising Pollution and Safeguarding from Hazards	RLP62, RLP63, RLP64
LPP74	Climate Change	-
LPP75 combined with LPP77	Energy Efficiency Resource Efficiency, Energy Generation and Energy Efficiency	RLP77
LPP76	Renewable Energy Schemes	RLP76

LPP77	Renewable Energy within New Developments	RLP77 <sup>(AM81)</sup>
LPP78	Flooding Risk and Surface Water Drainage	RLP69
LPP79	Surface Water Management Plan	-
LPP80	Sustainable Urban Drainage Systems	-
LPP81	External Lighting	RLP65
LPP82	Infrastructure Delivery and Impact Mitigation	-

### Appendix 3 Residential Housing Allocations

# **Appendix 3 Residential Housing Allocations**

Proposals Map Ref	Site Address	Indicative remaining capacity
BCBG 144	Carier Business Park East Street	<del>74</del> 61
BCBG 147A	Unit 1, The Mazes, East Street 20/01118/COUPA 20/01119/COUPA	11
BCBG 150	Land at Stubbs Lane, Braintree	<del>12</del>
BCBG 550	Land off Chapel Hill	60
BLAN 114 & BLAN 110	Land east of Great Notley, Strategic Growth Location	1,750
BLAN 115	Land at Bakers Lane and London Road	<del>96</del>
BLAN 633	Filling Station adjacent 203 London Road	10
BOB 1	Phase 2, Tabor House site 5 Coggeshall Road	<del>16</del>
BOB 20	Former Garage site at Falkland Court/Land north of Edinburgh Gardens	<del>14</del>
BOB 38	Former Health Clinic site Coggeshall Road	14
BOB 39	157 Coggeshall Road and land to rear (Ushers Meadow)	<del>12</del>
BOCN 123	Land off Highfield, Stile Road	See BOCN 132
BOCN 127	Land east of Elizabeth Lockhart Way	<del>109</del>
BOCN 132	Land at Straits Mill, Braintree Straits Mill	1,000
BOCN 134	Polly's Field, Land at Church Lane Bocking (sheltered housing)	<del>100</del> 99
BOCN 135	Land off Church Street, North of Grove Field, High Garrett	265
BOCN 137	Former Towerlands Park Site, Braintree	<del>600</del> 575
BOCN 750	Foley House, 115 High Garrett	18
BOCS 140	Site at Rayne Lodge Farm, North of Rayne Road	<del>136</del> 20

BOCS 140A	Land at Rayne Lodge Farm Phase 2, North of Rayne Road	45
BOCS 700	Land at Braintree College	<del>30</del> 19 + 75 bed care home
BOS 10	Land rear of 49-57 Church Lane	15
BOS 16	Land at Harkilees Way	11
BOS 6H	Land West of Panfield Lane	<del>600</del> 825
BRAW 153	Broomhills Estate	<del>70</del> 81
BRAW 751	263 Rayne Road	12
BRC 34	Land rear of 138-142 (Kwik Fit) South Street	10
BRC 5	Victoria Square, Land rear of Town Hall Centre (part of mixed use development)	35
BRC 6	Cox's Yard, Land north of Rayne Road, south of Bunyan Road	<del>10</del> 12
BRC 7	Crossman House Station Approach	<del>21</del>
BRC 77	Timber yard east of Crossman House Station Approach	<del>10</del>
BRC 82	Blandford House site 7 London Road	<del>10</del>
BRE 17H	302 Cressing Road, Braintree	10
BRS 35	The Rose and Crown PH site Masefield Road	<del>14</del> 11
BRS 2	Land North of St Johns Avenue, Braintree	<del>48</del>
BRSO 152	Land at Railway Station, Braintree	<del>100</del>
COGG 174	Land on the south side of East Street, Coggeshall	<del>25</del> 15
COGG 181	Land Between A120 and Tey Road	11
COGG 182	Land North of Colchester Road	300
COGG 506	Dutch Nursery West Street	60
CRESS 192	Land east of Mill Lane, Cressing	<del>118</del>
CRESS 193	Land off Braintree Road	225
CRESS 201	Land at Appletree Farm, polecat Road, Cressing	<del>70</del> 78

CRESS 203& 209	Land at Long Green	250
EAR 3	Audley Chase, Land at Station Road	<del>56</del> 14
EARC 218	Land off Tey Road	23
EARC 219	Harvard Place, Land West of Station Road	79
EARC 221	Land off Monks Road	<del>50</del>
EARC 225	Land rear of Halstead Road	80
EARC 705	Land East of Morleys Road	20
FEER <del>232</del> 230	Land south of Feering west of A12, Feering	<del>30</del> 40
FEER 232 &FEER233B	Land south of Feering west of A12, Feering/West of A12 Strategic Growth Location	<del>750</del> 795
FEER 233A	Land North of Inworth Road, Feering	155
FINC 235	Land West of Hill House, Brent Hall Road	11
FINC 708	Land West of Bardfield Road	50
GGHR 307	Land South of Oak Road	<del>292</del> 20
GNBN 264	Land between London Road, Pods Brook and A120, Braintree	<del>215</del> 135
GOSF 251	Land South of The Limes, Off The Street	17
GOSF 253	Land West of Hedingham Road	35
GRBA 255A	Land off Braintree Road, Great Bardfield	37
GRYE 274	Nuns Walk Field	<del>29</del> 33
GRYE 275	Hunnable Industrial Estate	<del>53</del> 40
HAS 16	Ball Chase	<del>34</del>
HASA 286	Land At Greenways Balls Chase	14
HASA 287	Land east of the High Street, off St Andrews Road	50 Mixed use, dwelling capacity not yet known
HASA 289	Land at Cherry Tree Rise	20
HASA 293	Land East of Sudbury Road, off Churchill Avenue	152
HASA 295	The old wood yard site Fenn Road	30

HASA 513	Portway Place, Central Park site Colchester Road	<del>103</del>
HATF 313	Sorrells Field	<del>45</del> 47
HATF 314	Land South of Stonepath Drive	140
HATF 315 & HATF 316	Land at Woodend Farm	<del>450</del> 400
HATF 317	Land East of Gleneagles Way	100
HATF 608	Former Arla Dairy Site	<del>142</del> 131
HATF 630	Bury Farm, Bury Lane, Hatfield Peverel	<del>51</del> 46
HATR 299	Harrison Works, Kings Road, Halstead	<del>10</del> 28
HATR 304	Land West of Mount Hill	71
HATR 306	Land North of Oak Road	70
HATR 309	Blamsters area 3, Halstead	<del>16</del> 25
HATR 752	Former Courtauld Boiler Building, Factory Lane West	22
KELV 332	St. Domanic's care homes, The Cloisters (C2)	41 C2 specialist housing
KELV 335	Monks Farm (Station Field) Land north of Kelvedon Station	<del>250</del> 238
KELV 626	Land at Watering Farm, Coggeshall Road	35
RIDG 359	Land SE side of Ashen Road with Tilbury Road	<del>20</del> 17
RIVE 360	North East Witham - Forest Road	<del>370</del> 88
RIVE 366B	Land South of Rickstones Road, Rivenhall	48
SIB 2	Earl's Garden (Premdor site) Station Road	<del>51</del>
SIB 2CH	Rockways site Station Road	<del>38</del>
SIBH 377	Former Tanners Dairy Prayors Hill	50
SIBH 617	Former Tanners Dairy Prayors Hill	See SIBH377
SIL 7H	Car park at Sheepcotes Lane	<del>15</del>
SILV 383	Land South of The Garden Field, Weston Road, Silver End	45
SILV 385	Land West of Boars Tye Road	<del>55</del>

SILV 386	Land East of Boars Tye Road, Silver End	50
SILV 388	Crittall Works and adjoining Finishing Company	65
SILV 389	Land North of Western Road, Silver End	<del>350</del> 314
STEB 395	Land South of Freezes Barns, North Street, Steeple Bumpstead	<del>25</del> 28
WCH 14CD	Newlands Precinct	<del>10</del> 15
WETH 414	Land at Silver Street	9
WIN 7	Former Forest Road Community Hall site	<del>20</del>
WIS 9	Land south of Maltings Lane	<del>63</del> 24
WITC 421	Gimsons	<del>50</del> 77
WITC 422	Old Ivy Chimneys Hatfield Road	<del>18</del> 17
WITC 423	South West Witham, Lodge Farm	<del>750</del> 436
WITC 424	East Of England Strategic Health Authority Offices 8 Collingwood Road	<del>61</del>
WITC 753	Part Former Bramstons Centre site, Bridge Street	58
WITC 754	Warwick Court, 48 Collingwood Road	11
WITN 425 & WITN 613	No 4 and 6 Chipping Hill Ramsden Mills and Chipping Hill Industrial Estate	30
WITN 426	Land north of Conrad Road	150
WITN 427	Land north of Conrad Road	10
WITN 429	Rickstones Neighbourhood Centre, land at Dorothy Sayers Drive/Laburnum Avenue	<del>13</del> 14
WITN 755	The Old Pool Club, 49 Braintree Road	10
WITW 431	Land off Teign Drive	<del>20</del>
WBGC	West of Braintree Garden Community	<del>2500</del>
CBBGC	Colchester/Braintree Borders Garden Community	1150 <sup>(MM105)</sup>

Proposal Maps

# **Proposal Maps**

Proposed map updates are listed in the Additional Mods with the prefix 'MP' - the consequent updated maps can be reviewed in the supporting documents but please respond with the appropriate 'MP' reference

Maps List

Inset	
1A	Braintree North - Updated
1B	Braintree South - Updated
1C	Braintree Central - Updated
2A	Witham North - Updated
2B	Witham South - Updated
3	Ashen
4	Audley End
5	Belchamp Otten
6	Belchamp St Paul
7	Belchamp Walter
8	Blackmore End
9	Black Notley Village
10	Bradwell
11	Bulmer - Updated
12	Bulmer Tye
13	Bures Hamlet - Updated
14	Castle Hedingham - Updated
15	Coggeshall - Updated
16	Coggeshall Surrex - Updated
17	Colne Engaine
18	Cornish Hall End

Inset	
19	Cressing
20	Cressing (Tye Green) - Updated
21	Earls Colne West - Updated
21A	Earls Colne East and White Colne - Updated
22	Earls Colne Airfield
23	Feering - Updated
24	Finchingfield - Updated
25	Foxearth
26	Gestingthorpe
27	Gosfield and Airfield - Updated
28	Great Bardfield - Updated
29	Great Notley and Black Notley - Updated
30	Great Maplestead
31	Great Saling - Updated
32	Great Yeldham
33	Greenstead Green
34	Halstead - Updated
35	Halstead Town Centre - Updated <sup>(MM24)</sup>
36	Hatfield Peverel - Updated
37	Helions Bumpstead
38	Kelvedon - Updated
39	Lamarsh
40	Little Maplestead
41	Little Yeldham
42	Nounsley
43	Panfield

Inset	
44	Pebmarsh
45	Rayne
46	Ridgewell
47	Rivenhall
48	Rivenhall Airfield
49	Rivenhall End
50	Kelvedon Park (Rivenhall)
51	Shalford
52	Shalford Church End - Updated
53	Sible Hedingham - Updated
54	Silver End - Updated
55	Stambourne Chapel End Way
56	Stambourne Dyers End
57	Steeple Bumpstead - Updated
58	Stisted - Updated
59	Stisted Twin Oaks
60	Sturmer
61	Sturmer North Boundary - Updated
62	Terling
63	Tilbury Juxta Clare
64	Toppesfield
65	Wethersfield - Updated
66	White Notley
67	Wickham St Paul
68	Landscape Character Assessment
69	Proposals Map - Updated

Inset	
70	Minerals and Safeguarding

