

Braintree District Council

Local Plan Examination of Section 2

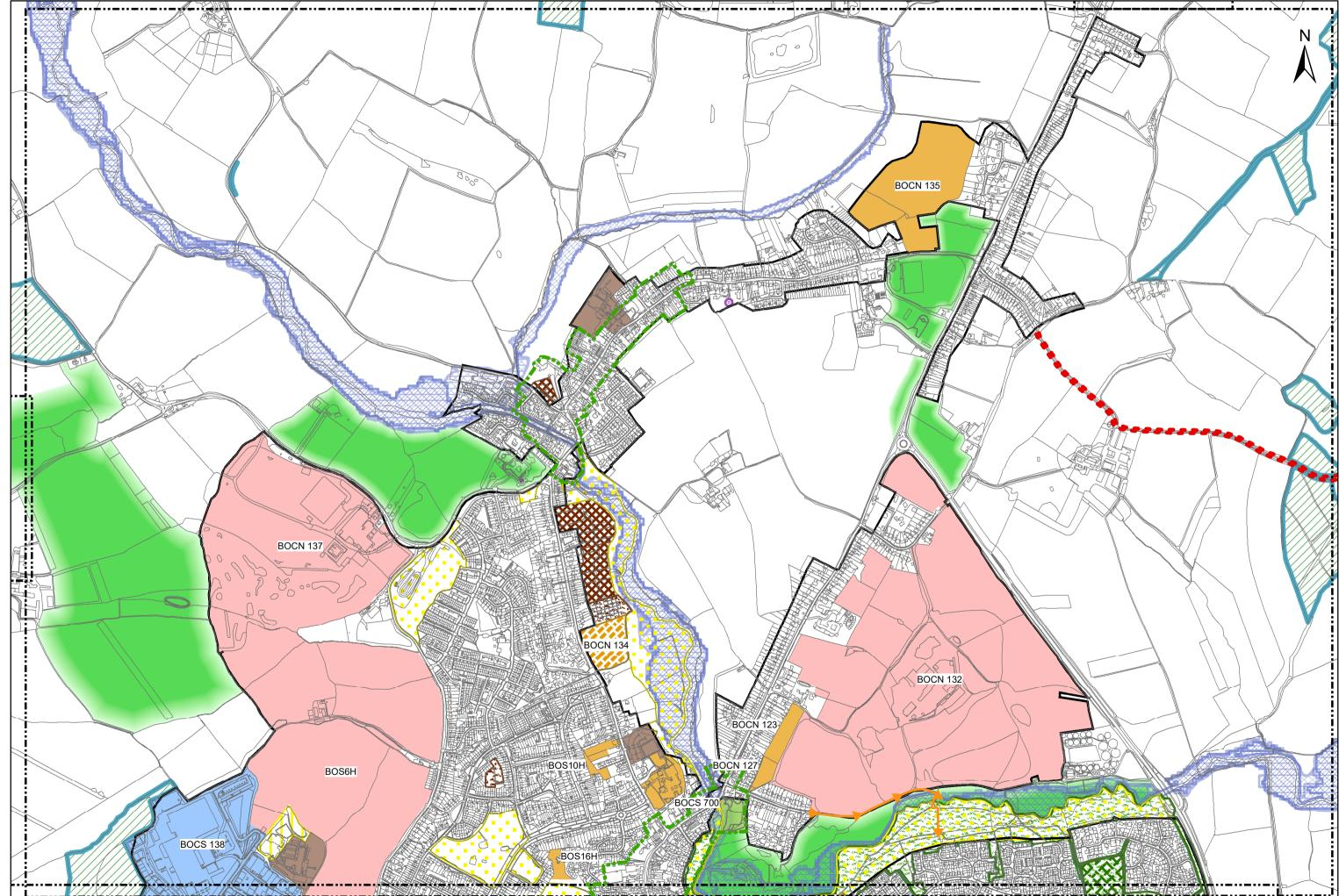
Further Suggested Changes to The Local Plan Section 2 (Map appendix 1)

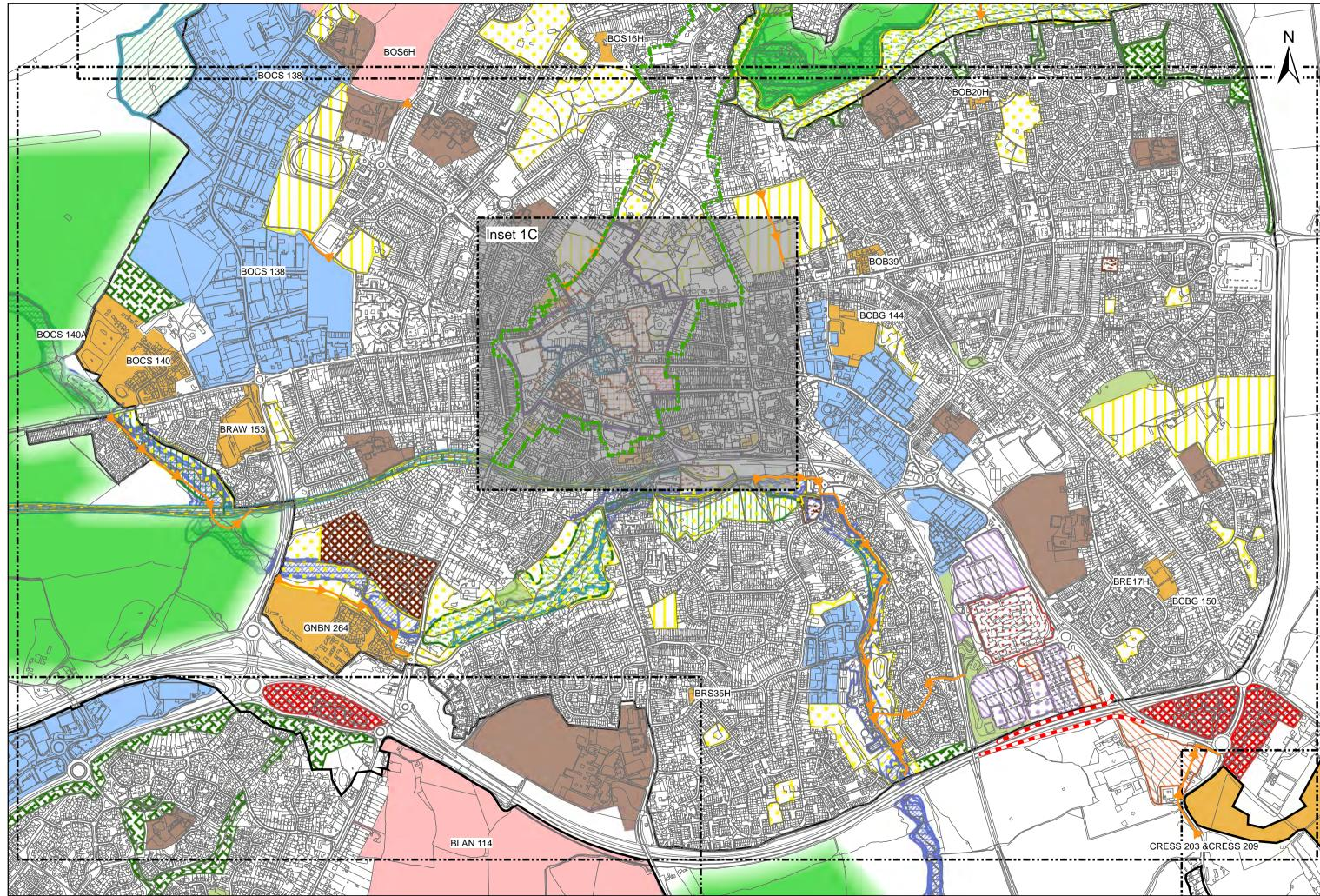
April 2021

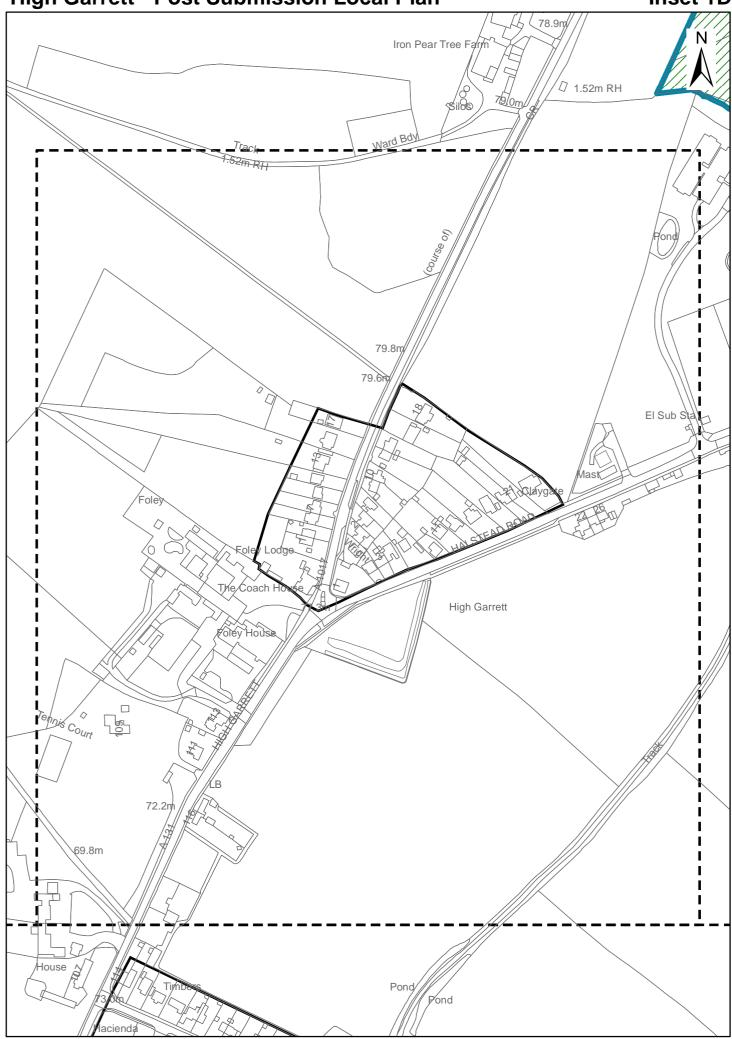


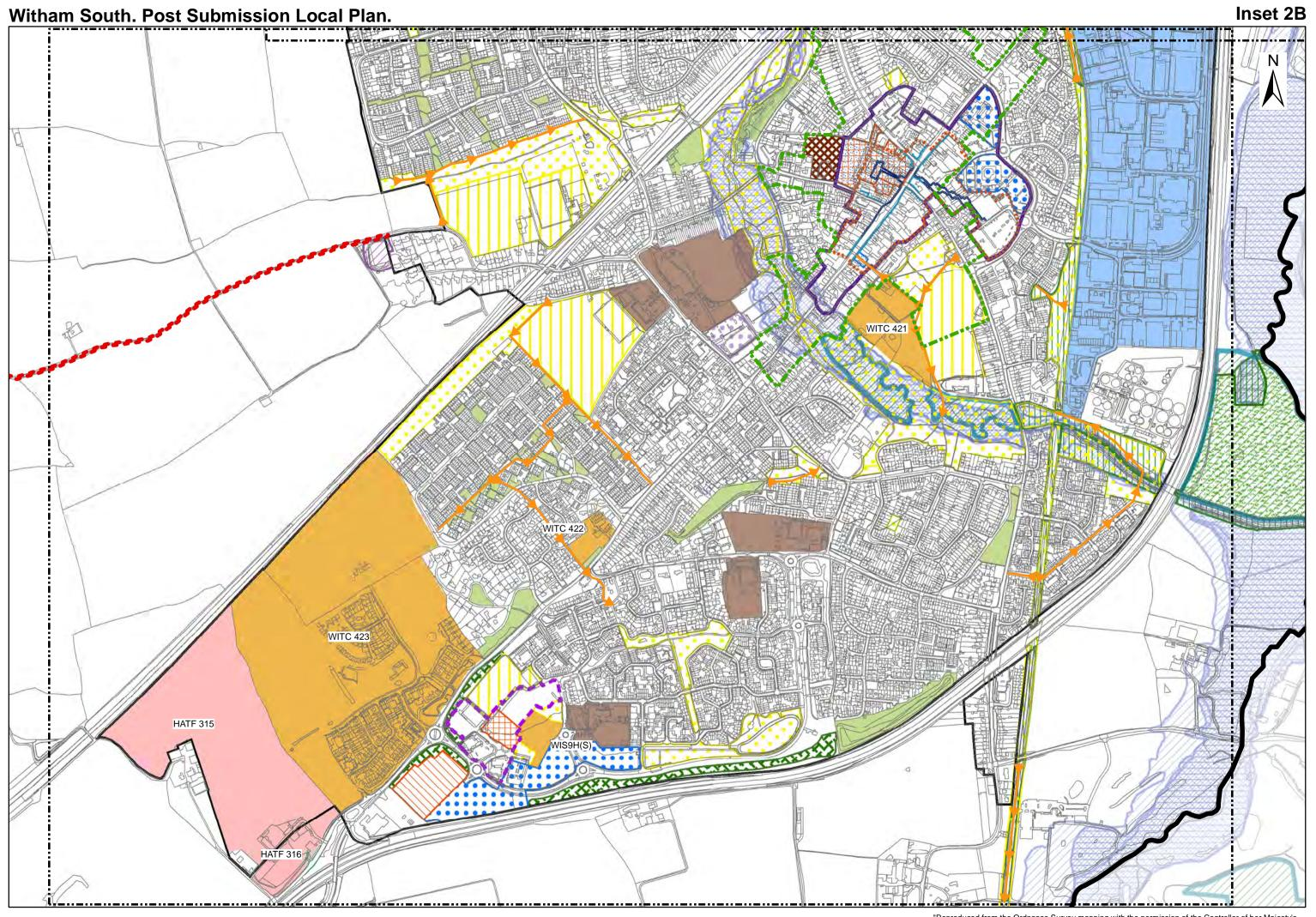
Key - Post Submission Local Plan

District Davidson		1000000	
District Boundary	Strategic Growth Location	mana	Informal Recreation
Inset Map	Residential Site 10 or more Dwellings		Allotments
Development Boundary	Specialist Housing		Visually Important Space
Conservation Area	Proposed Gypsy/Travellers Site		Structural Landscaping
Road Proposal	Business Use		Cemetery/Churchyard
Protected Lanes	Employment Policy Area		Local Greenspace
2033 Cycleway	Comprehensive Development Area		Green Buffer
Local Centre	Special Employment Area		Suitable Accessible Natural Greenspace
District Centre	Vehicle Storage		Local Wildlife Site
Town Centre	Transport Related Policy Area		Local Nature Reserve
Primary Shopping Area	Regeneration Area	汉公	Site of Special Scienticic Interest (SSSI)
Primary Frontage	Education		Historic Parks and Gardens
Secondary Frontage	Car Park		Scheduled monument
Retail & Town Centre Uses	Community Uses		Flood Zone 2
Retail Warehousing	Leisure and Entertainment		Flood Zone 3
Factory Outlet Centre	Formal Recreation		Flood Zone 3B











"Reproduced from the Ordnance Survey mapping with the permission of the Controller of her Majesty's Stationery Office © Crown Copyright. Unauthorised reproduction infringes Crown Copyright and may lead to prosecutions or civil proceedings." Braintree District Council O/S Licence No. LA 100018490. 2021

