

## **Braintree District Council**

## Local Plan Examination of Section 2


# Further Suggested Changes to The Local Plan Section 2 (Map appendix 2)

April 2021



## **Key - Post Submission Local Plan**





**Retail Warehousing** 



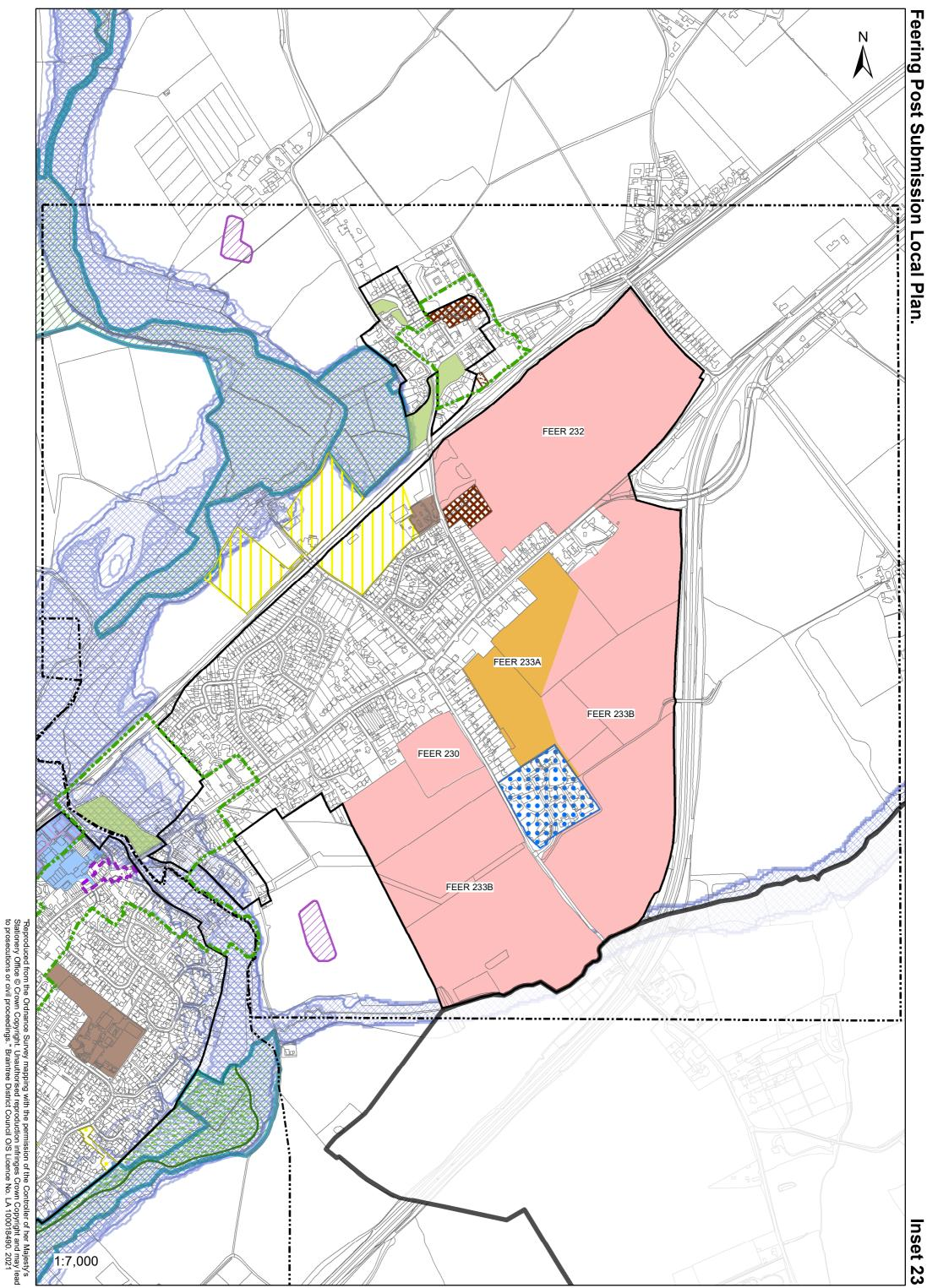
**Factory Outlet Centre** 

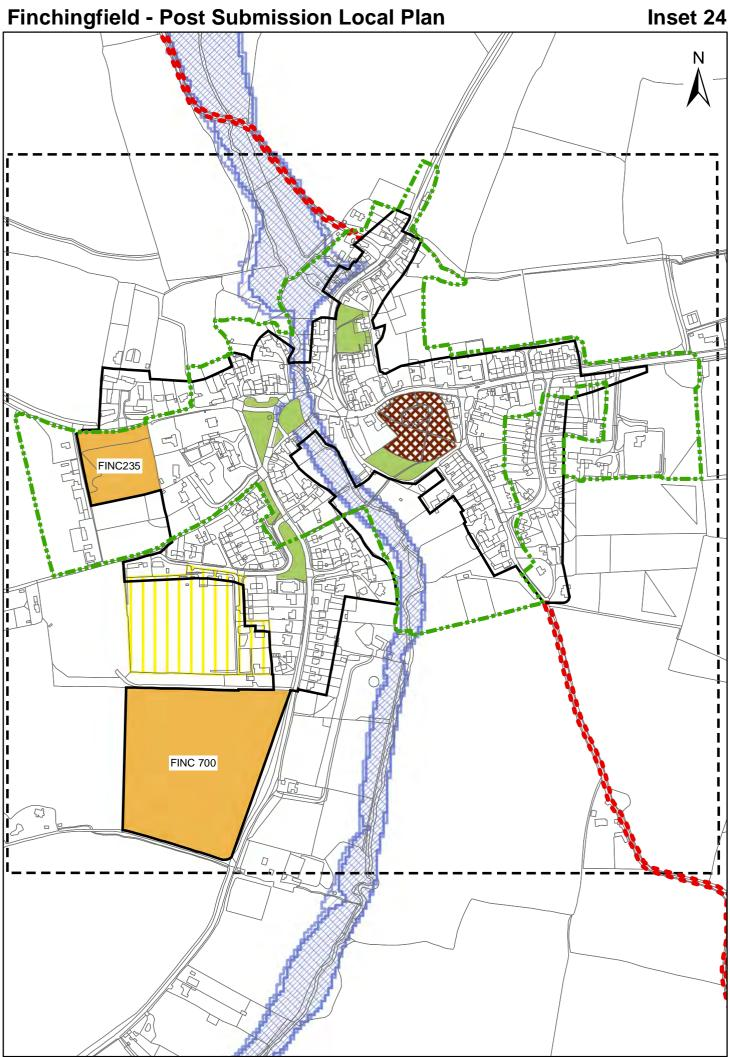


Leisure and Entertainment

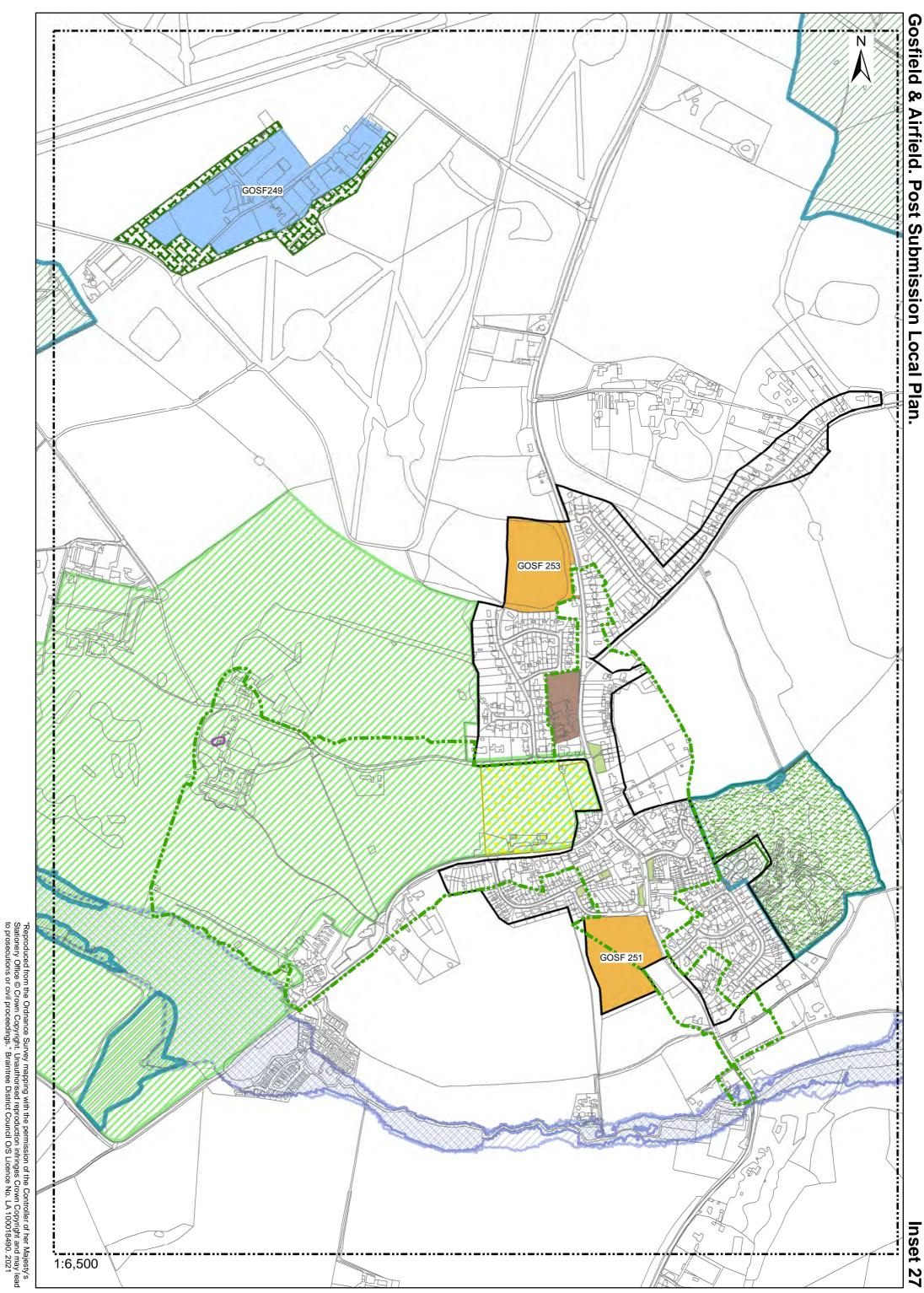
**Formal Recreation** 

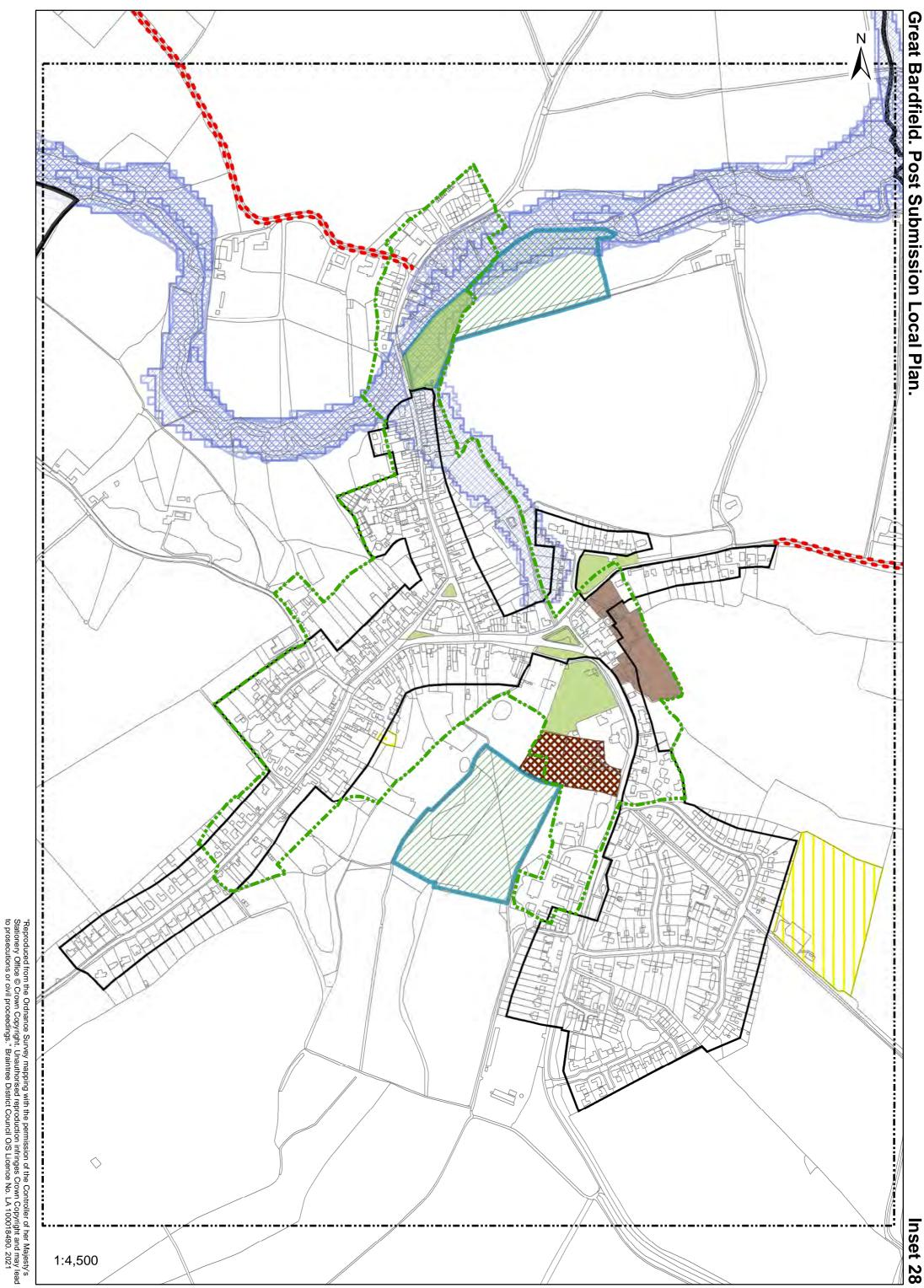
- Informal Recreation
- **Visually Important Space**
- **Structural Landscaping**
- **Cemetery/Churchyard**
- Local Greenspace
- **Suitable Accessible Natural Greenspace**
- Local Wildlife Site
- Local Nature Reserve
- Site of Special Scienticic Interest (SSSI)
- **Historic Parks and Gardens**
- **Scheduled monument**
- Flood Zone 3
- Flood Zone 3B



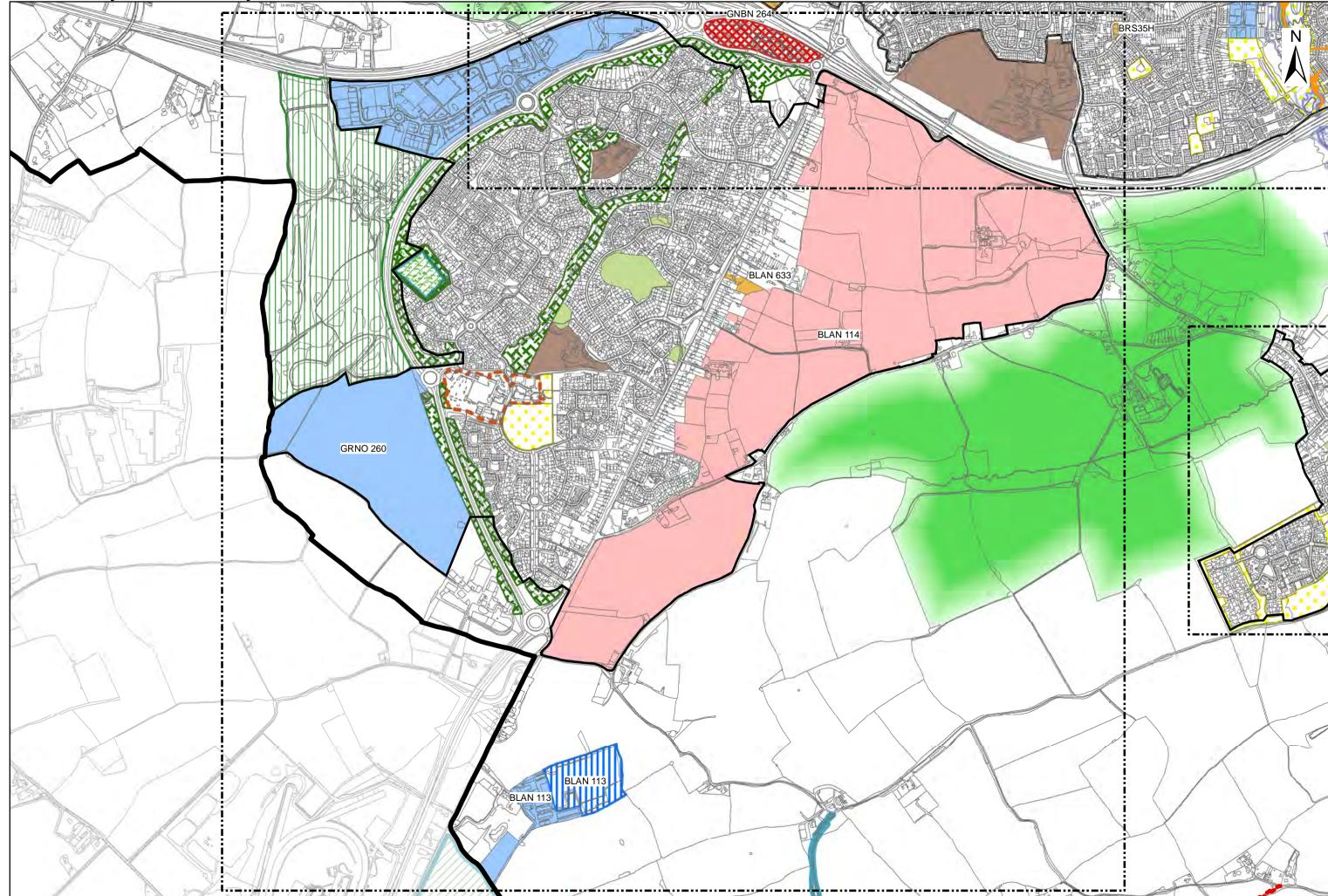


"Reproduced from the Ordnance Survey mapping with the permission of the Controller of her Majesty's Stationery Office © Crown Copyright. Unauthorised reproduction infringes Crown Copyright and may lead to prosecutions or civil proceedings." Braintree District Council O/S Licence No. LA 100018490. 2021



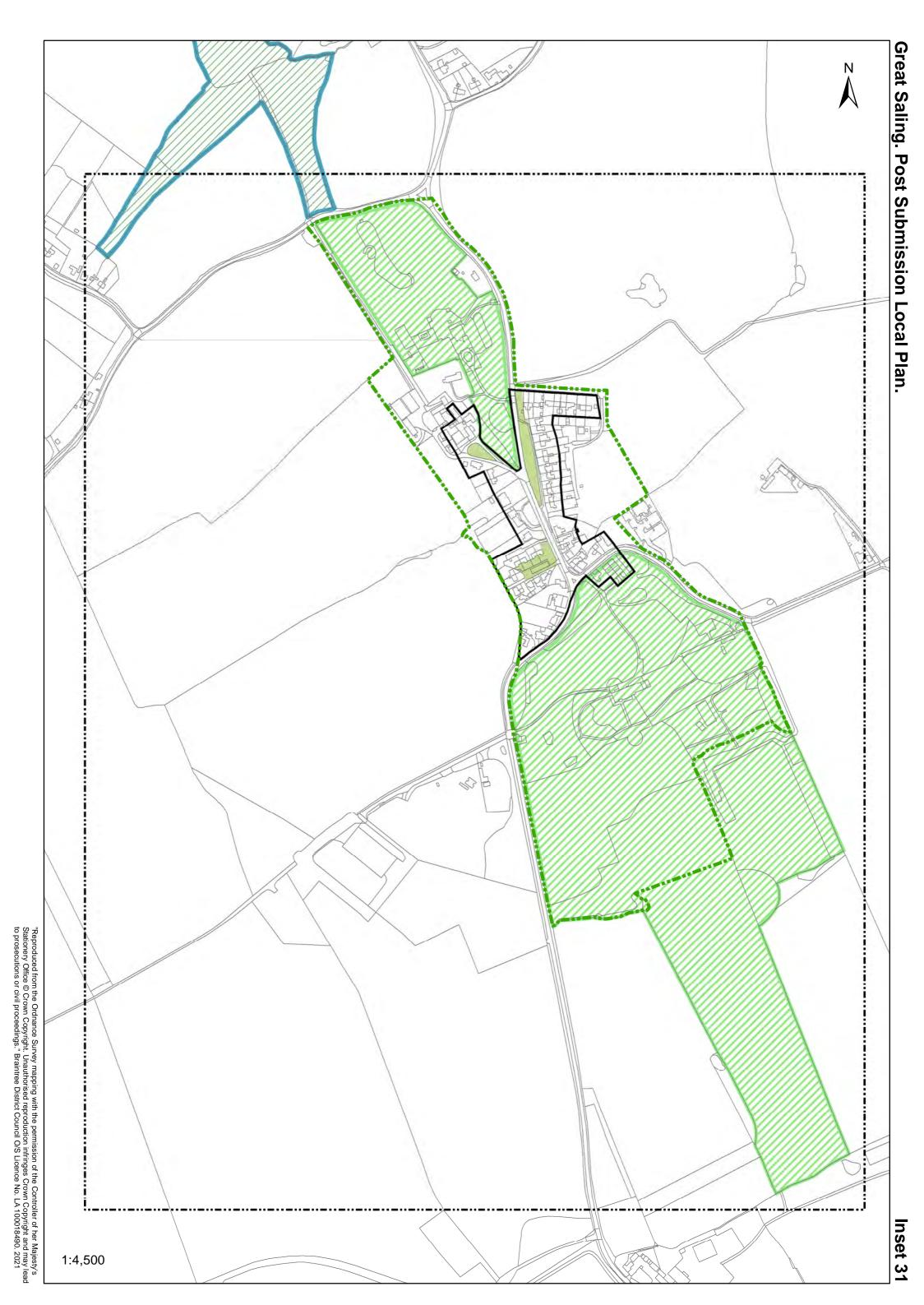


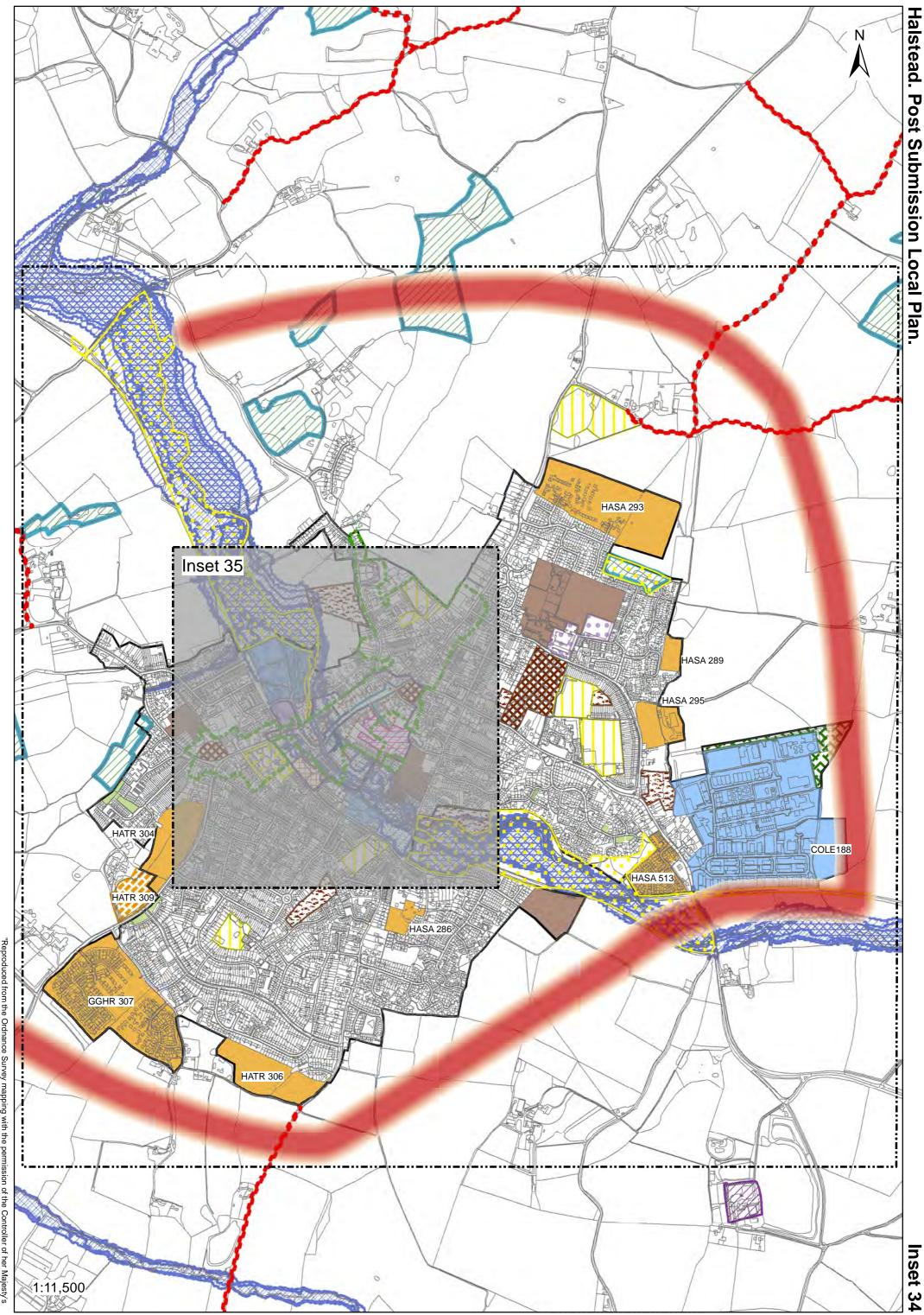
### Great Notley & Black Notley. Post Submission Local Plan.



"Reproduced from the Ordnance Survey mapping with the permission of the Controller of her Majesty's Stationery Office © Crown Copyright. Unauthorised reproduction infringes Crown Copyright and may lead to prosecutions or civil proceedings." Braintree District Council O/S Licence No. LA 100018490. 2021

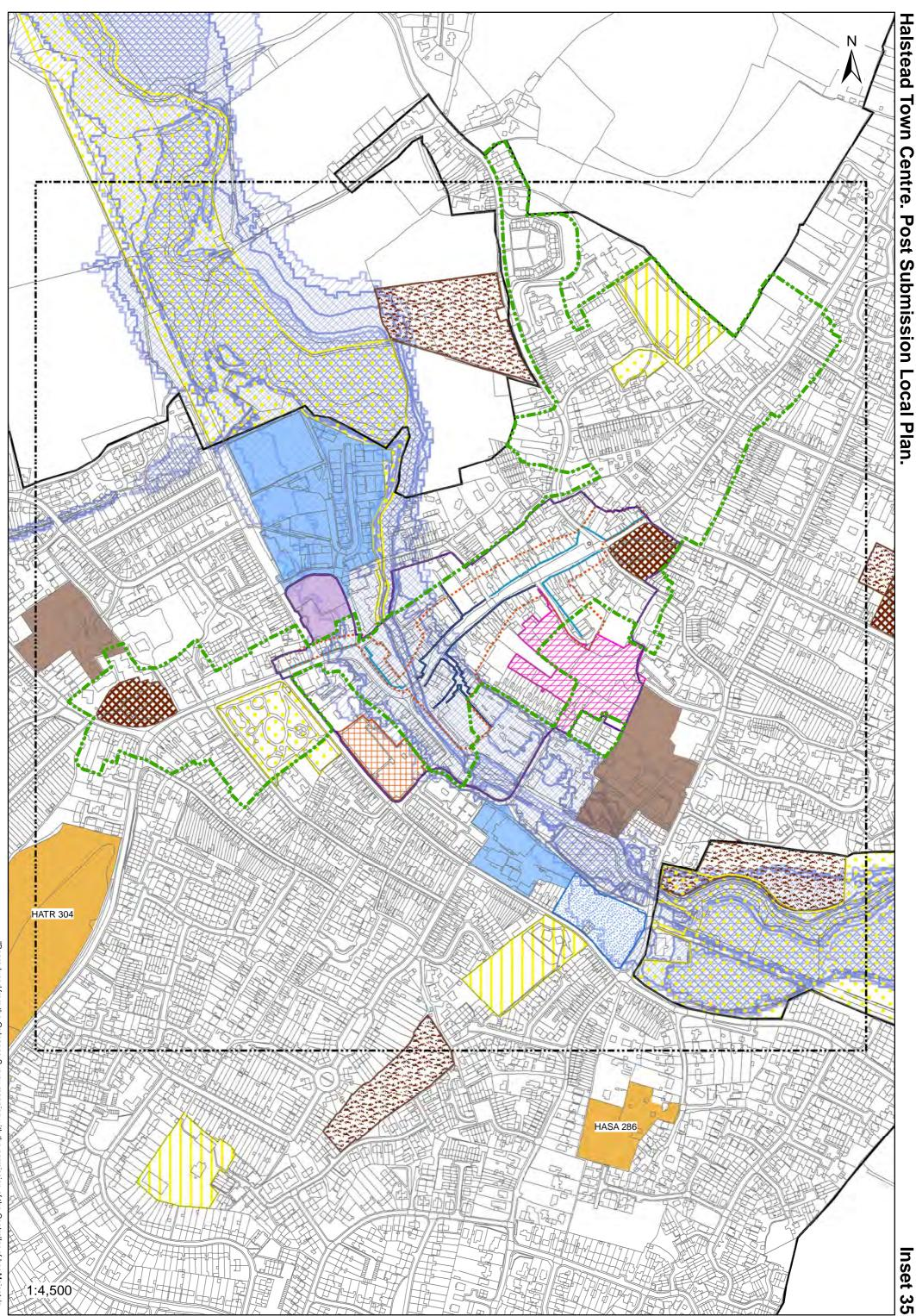
Inset 29





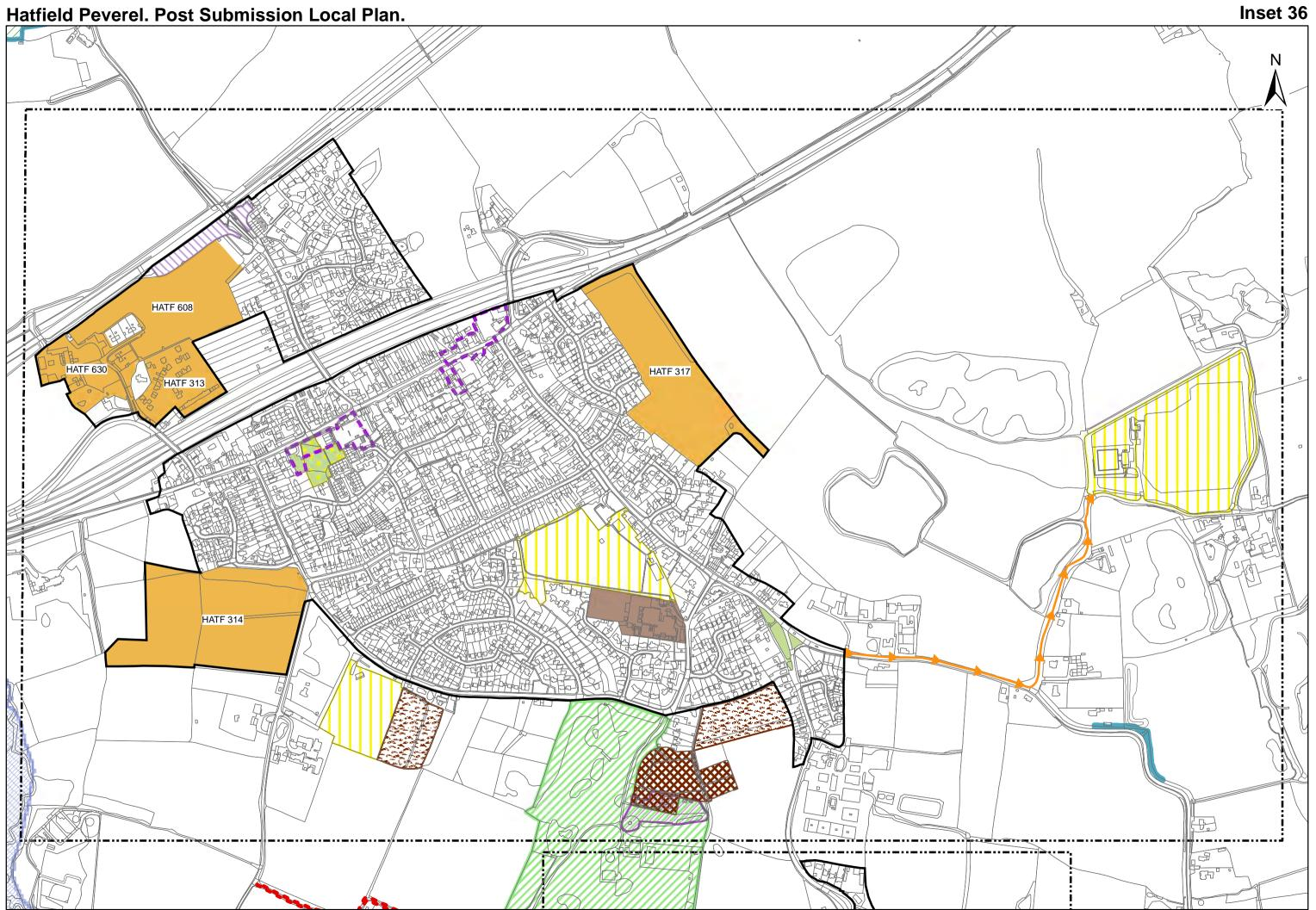
Halstead. Post Submission Local Plan.

"Reproduced from the Ordnance Survey mapping with the permission of the Controller of her Majesty's Stationery Office © Crown Copyright. Unauthorised reproduction infringes Crown Copyright and may lead to prosecutions or civil proceedings." Braintree District Council O/S Licence No. LA 100018490. 2017

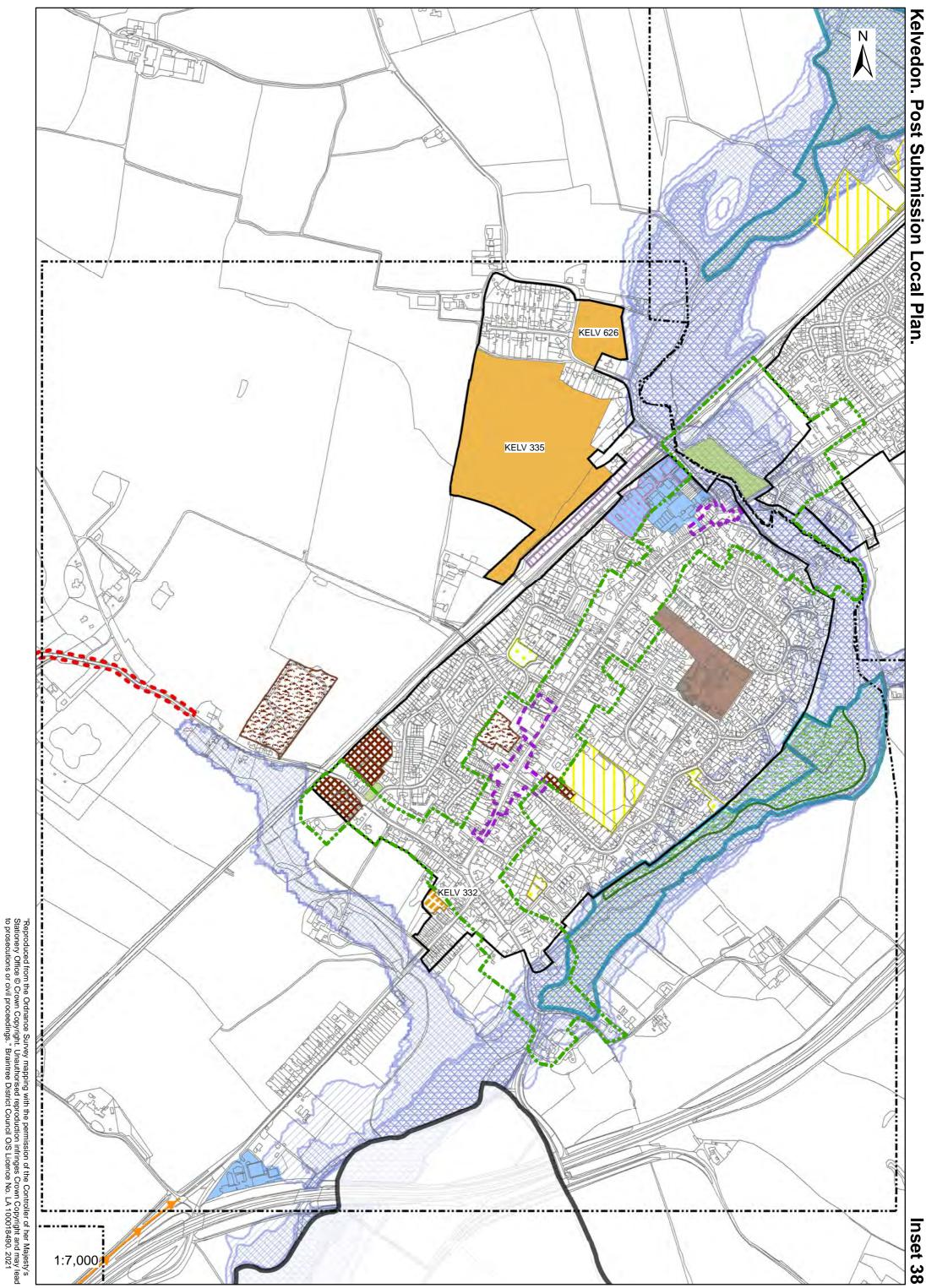


Halstead Town Centre. Post Submission

"Reproduced from the Ordnance Survey mapping with the permission of the Controller of her Majesty's Stationery Office © Crown Copyright. Unauthorised reproduction infringes Crown Copyright and may lead to prosecutions or civil proceedings." Braintree District Council O/S Licence No. LA 100018490. 2021

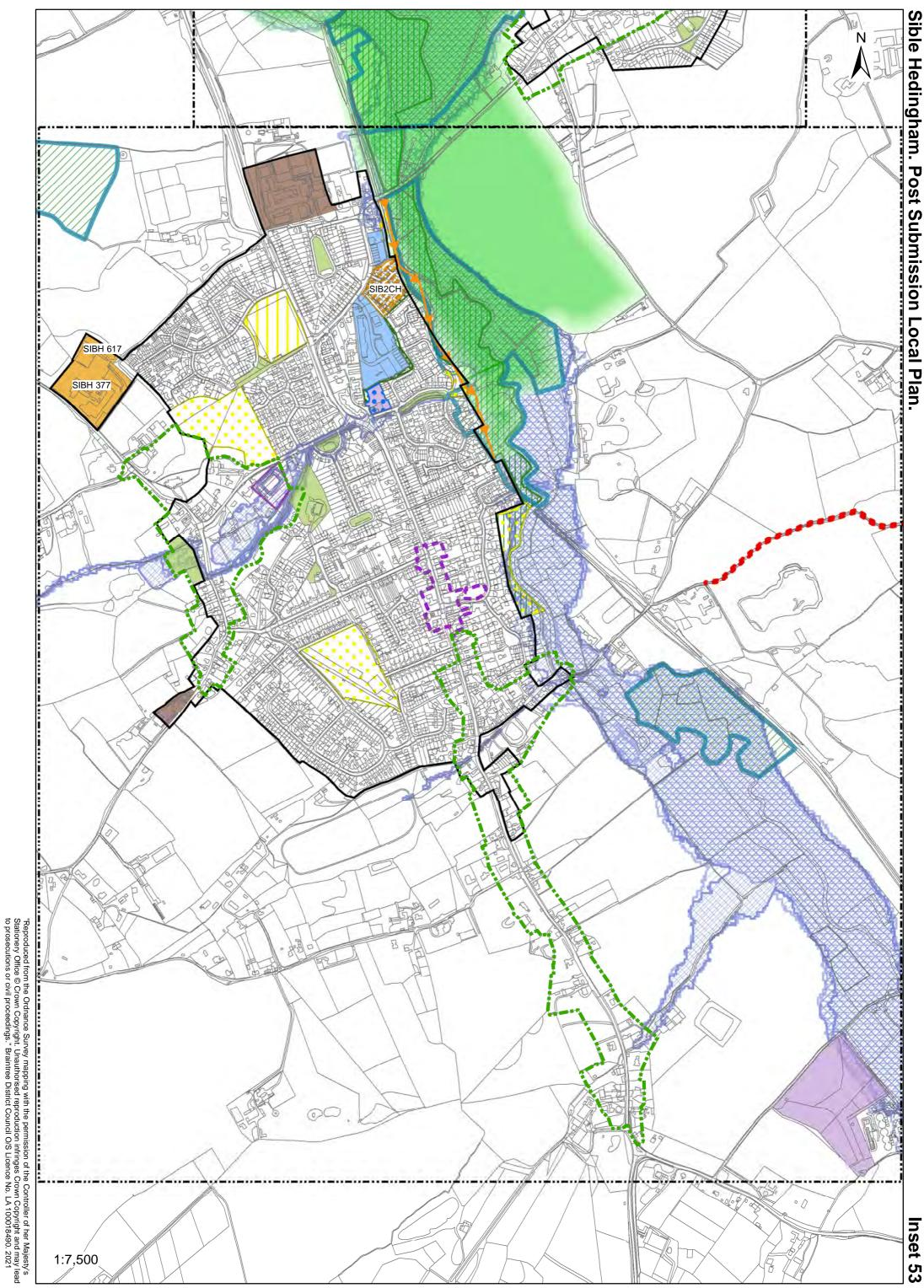


"Reproduced from the Ordnance Survey mapping with the permission of the Controller of her Majesty's Stationery Office © Crown Copyright. Unauthorised reproduction infringes Crown Copyright and may lead to prosecutions or civil proceedings." Braintree District Council O/S Licence No. LA 100018490. 2021

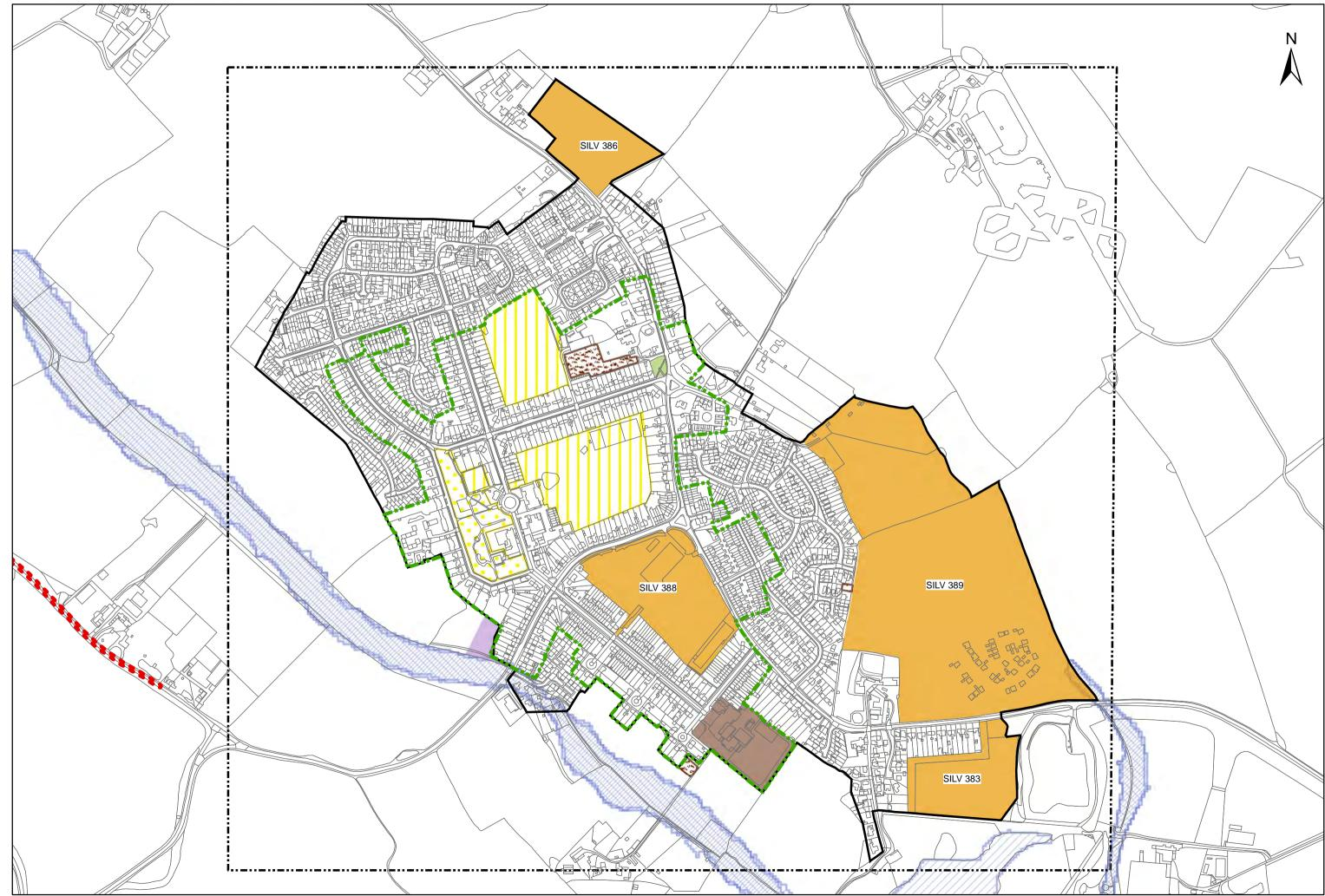


Kelvedon. Post Submission Local Plan.



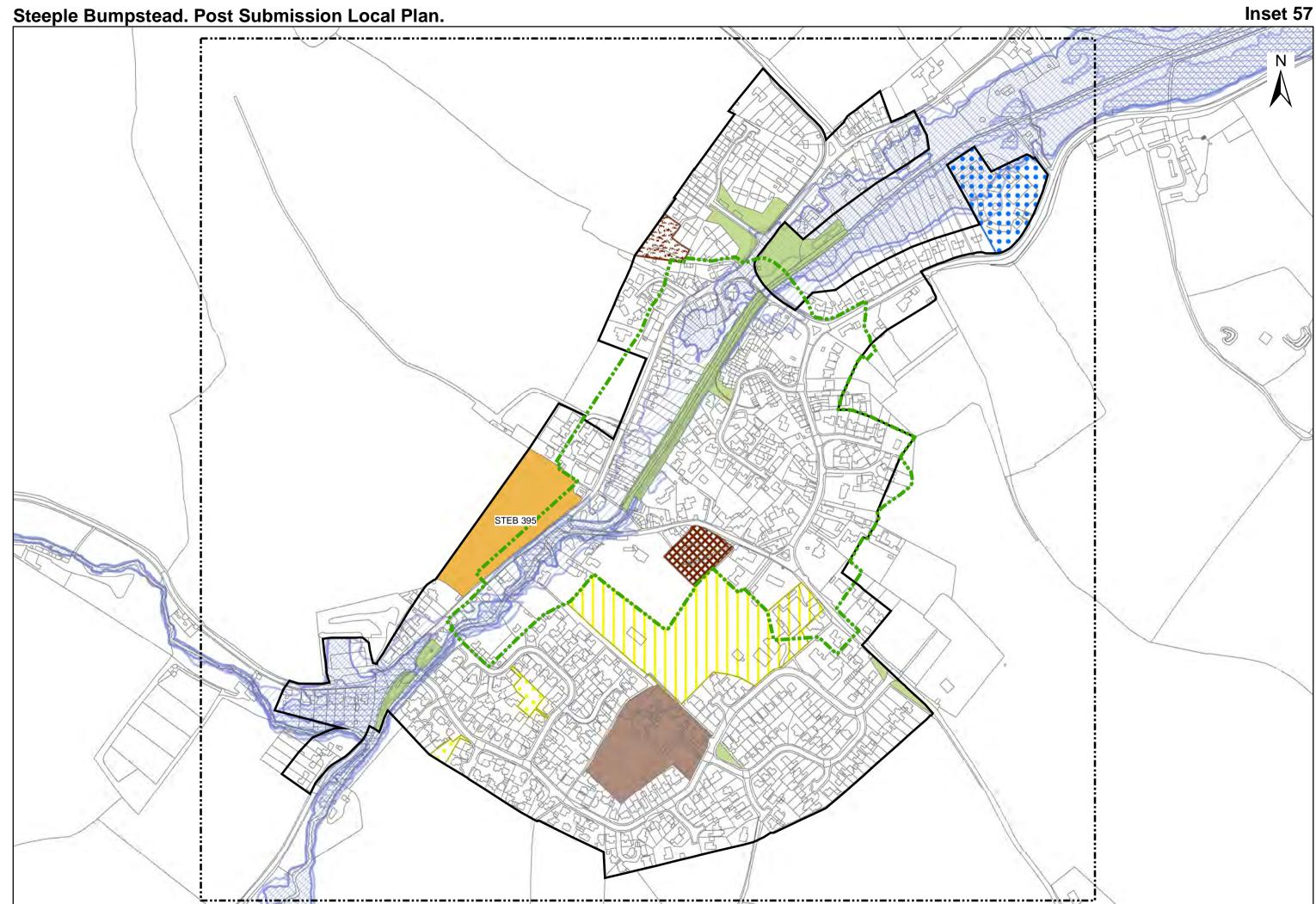


Silver End. Post Submission Local Plan.



"Reproduced from the Ordnance Survey mapping with the permission of the Controller of her Majesty's Stationery Office © Crown Copyright. Unauthorised reproduction infringes Crown Copyright and may lead to prosecutions or civil proceedings." Braintree District Council O/S Licence No. LA 100018490. 2021

### Steeple Bumpstead. Post Submission Local Plan.

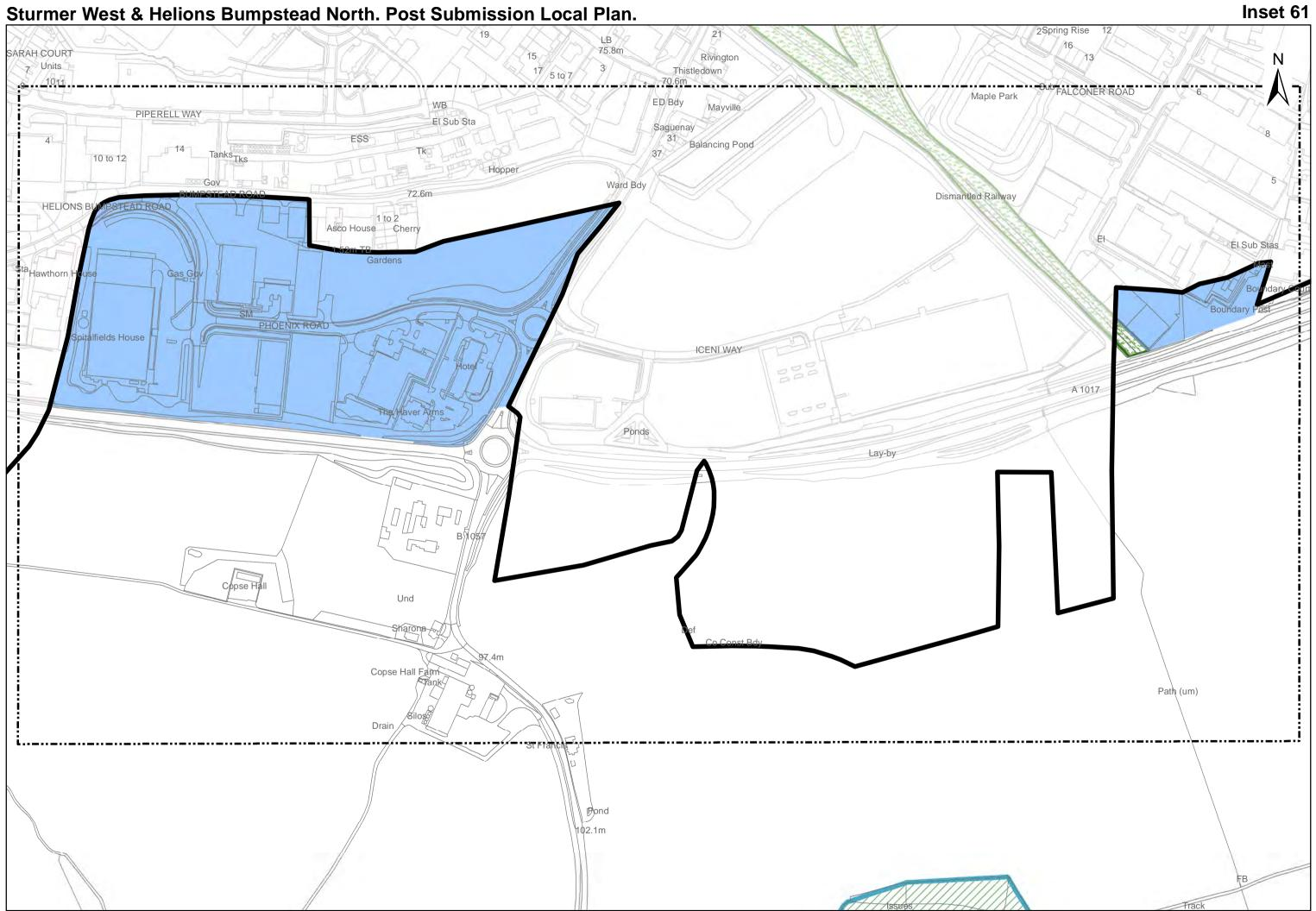


"Reproduced from the Ordnance Survey mapping with the permission of the Controller of her Majesty's Stationery Office © Crown Copyright. Unauthorised reproduction infringes Crown Copyright and may lead to prosecutions or civil proceedings." Braintree District Council O/S Licence No. LA 100018490. 2021



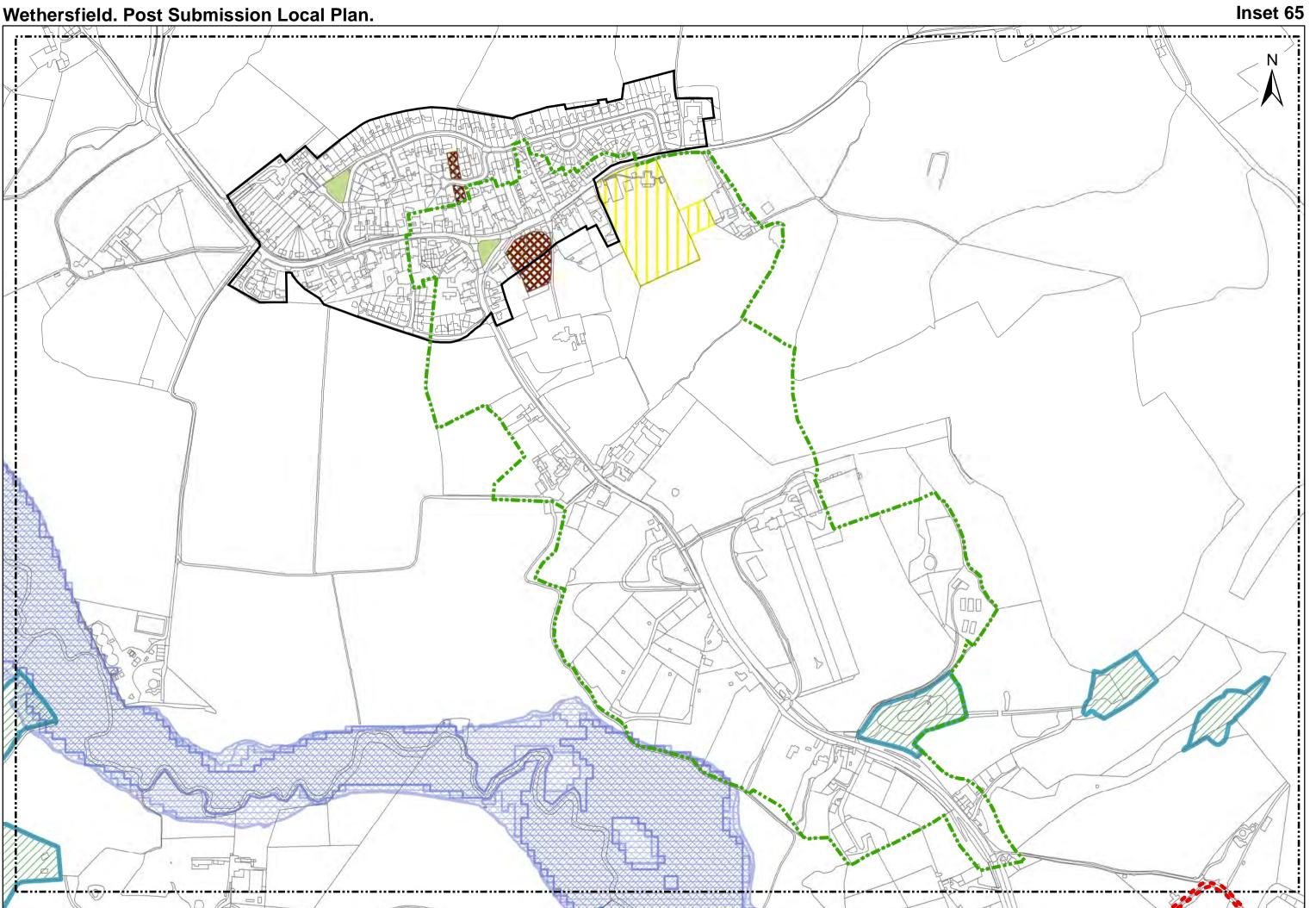
"Reproduced from the Ordnance Survey mapping with the permission of the Controller of her Majesty's Stationery Office © Crown Copyright. Unauthorised reproduction infringes Crown Copyright and may lead to prosecutions or civil proceedings." Braintree District Council O/S Licence No. LA 100018490. 2021

#### Sturmer West & Helions Bumpstead North. Post Submission Local Plan.



"Reproduced from the Ordnance Survey mapping with the permission of the Controller of her Majesty's Stationery Office © Crown Copyright. Unauthorised reproduction infringes Crown Copyright and may lead to prosecutions or civil proceedings." Braintree District Council O/S Licence No. LA 100018490. 2021

Wethersfield. Post Submission Local Plan.



"Reproduced from the Ordnance Survey mapping with the permission of the Controller of her Majesty's Stationery Office © Crown Copyright. Unauthorised reproduction infringes Crown Copyright and may lead to prosecutions or civil proceedings." Braintree District Council O/S Licence No. LA 100018490. 2021

