Key - Publication Draft Local Plan

District Boundary	Garden Comminities		Informal Recreation
Inset Map	Strategic Growth Location		Allotments
Development Boundary	Residential Site 10 or more Dwellings		Visually Important Space
Conservation Area	Specialist Housing		Structural Landscaping
Road Proposal	Proposed Gypsy/Travellers Site		Local Wildlife Site
Halstead Bypass Corridor	Business Use		Cemetery/Churchyard
Protected Lanes	Employment Policy Area		Local Nature Reserve
2033 Cycleway	Comprehensive Development Area		Local Greenspace
Local Centre	Special Employment Area		Green Buffer
District Centre	Vehicle Storage		Suitable Accessible Natural Greenspace
Town Centre	Transport Related Policy Area	34.7	Site of Special Scienticic Interest (SSSI)
Primary Shopping Area	Regeneration Area		Historic Parks and Gardens Scheduled
Primary Frontage	Education		Scheduled Monument
Secondary Frontage	Car Park		Flood Zone 2
Retail & Town Centre Uses	Community Uses		Flood Zone 3
Retail Warehousing	Leisure and Entertainment		Flood Zone 3B
Factory Outlet Centre	Formal Recreation		

"Reproduced from the Ordnance Survey mapping with the permission of the Controller of her Majesty's Stationery Office © Crown Copyright. Unauthorised reproduction infringes Crown Copyright and may lead to prosecutions or civil proceedings." Braintree District Council O/S Licence No. LA 100018490. 2017

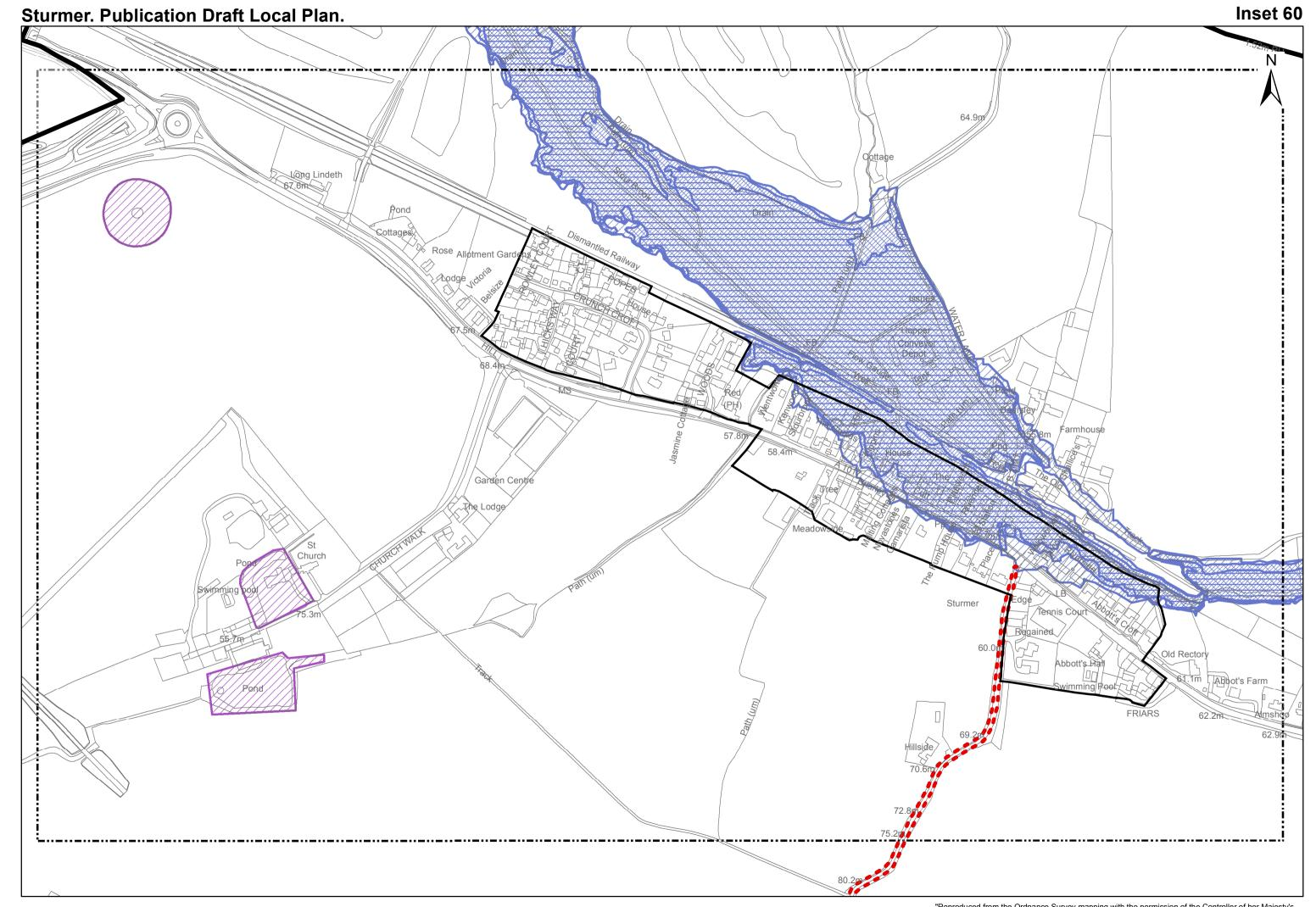


"Reproduced from the Ordnance Survey mapping with the permission of the Controller of her Majesty's Stationery Office © Crown Copyright. Unauthorised reproduction infringes Crown Copyright and may lead to prosecutions or civil proceedings." Braintree District Council O/S Licence No. LA 100018490. 2017

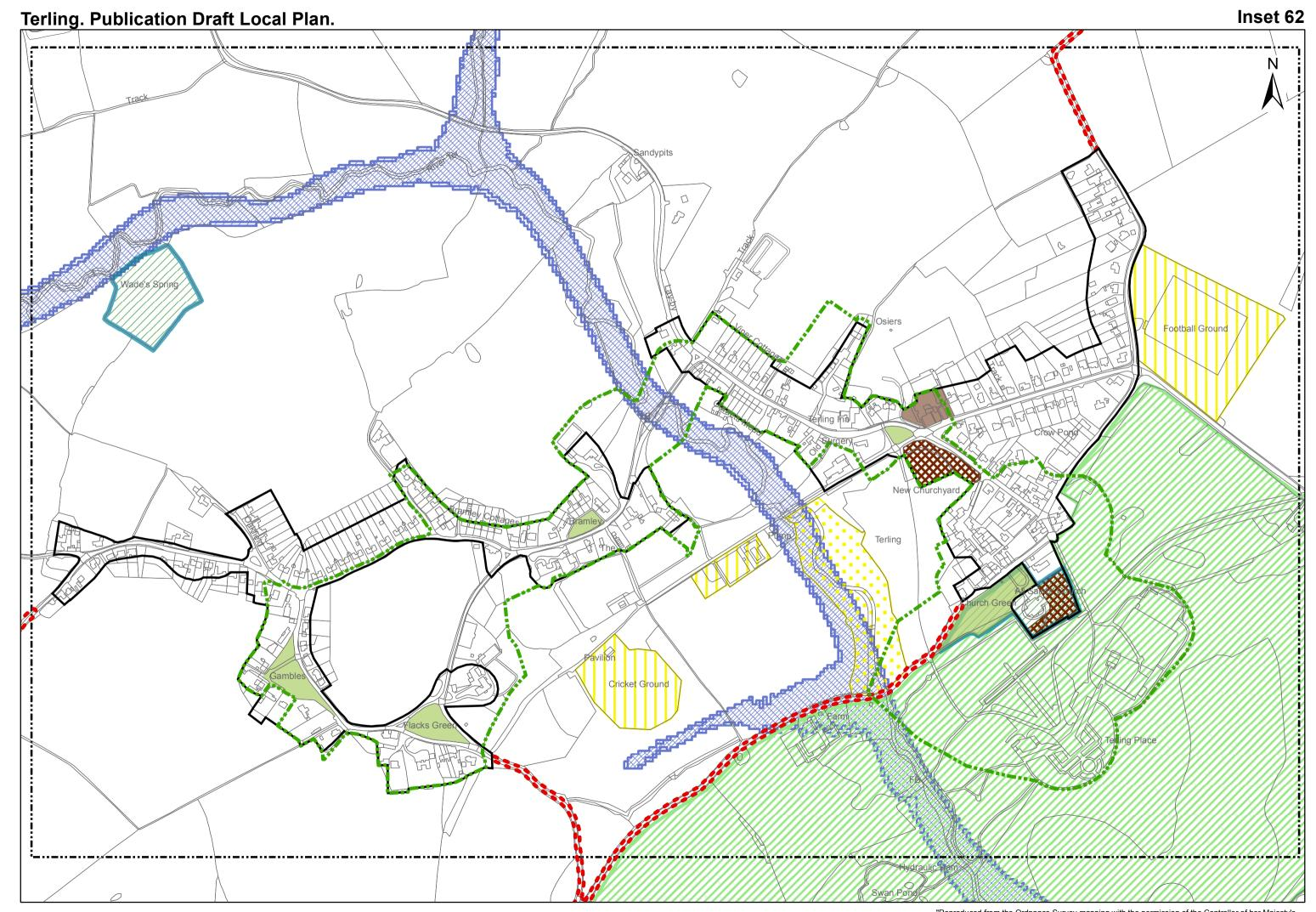
"Reproduced from the Ordnance Survey mapping with the permission of the Controller of her Majesty's Stationery Office © Crown Copyright. Unauthorised reproduction infringes Crown Copyright and may lead to prosecutions or civil proceedings." Braintree District Council O/S Licence No. LA 100018490. 2017

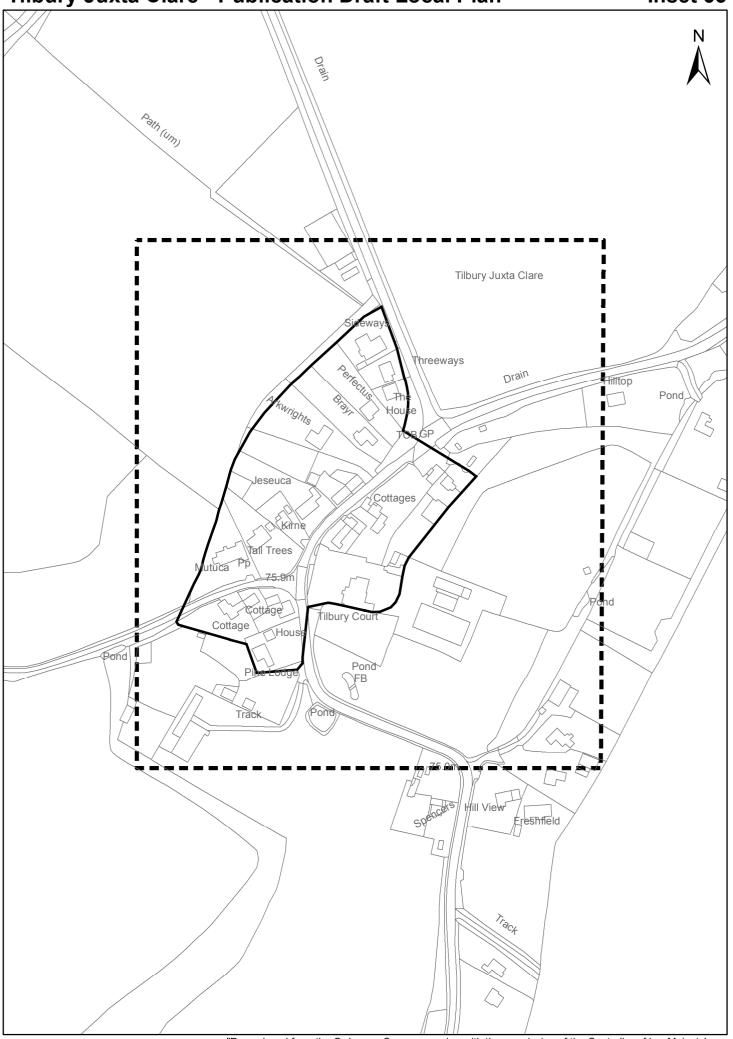


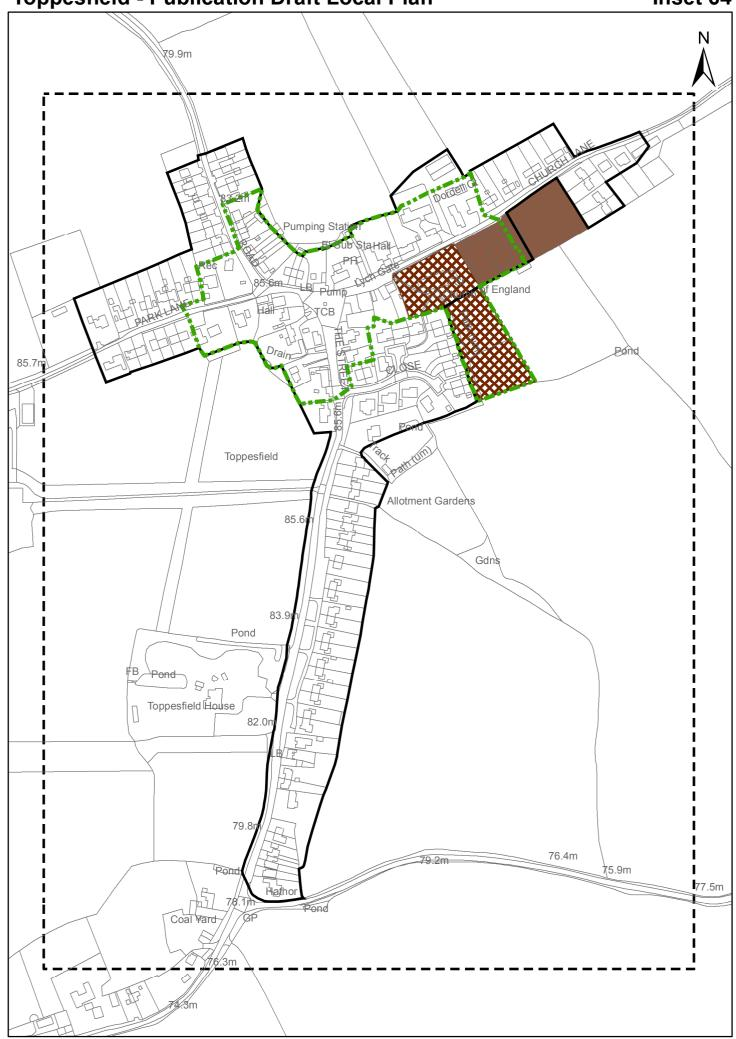
"Reproduced from the Ordnance Survey mapping with the permission of the Controller of her Majesty's Stationery Office © Crown Copyright. Unauthorised reproduction infringes Crown Copyright and may lead to prosecutions or civil proceedings." Braintree District Council O/S Licence No. LA 100018490. 2017

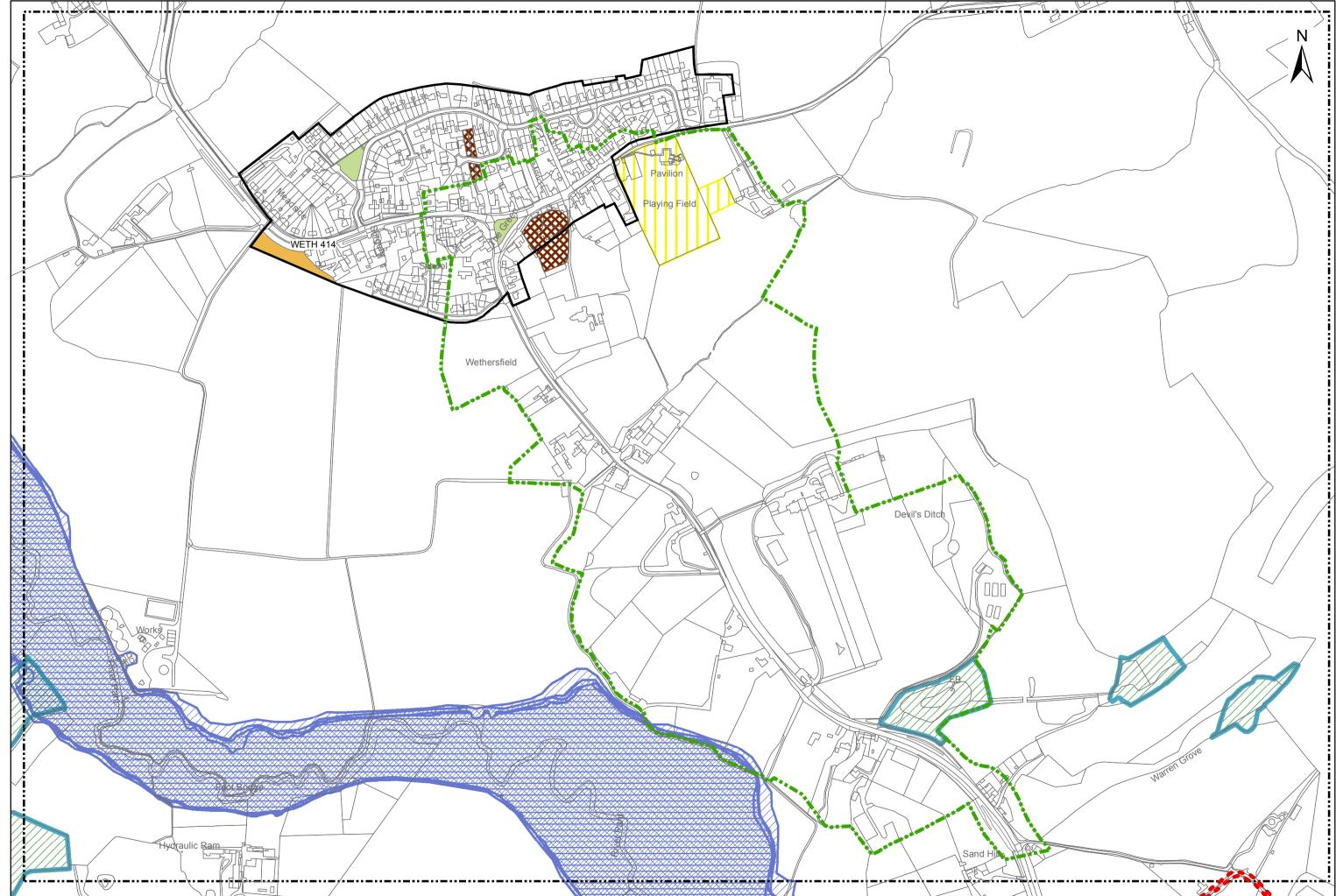


102.1m









"Reproduced from the Ordnance Survey mapping with the permission of the Controller of her Majesty's Stationery Office © Crown Copyright. Unauthorised reproduction infringes Crown Copyright and may lead to prosecutions or civil proceedings." Braintree District Council O/S Licence No. LA 100018490. 2017

Inset 66

