

Reproduced from the Ordnance Survey map with the permission of the controller of Her Majesty's Stationery Office. Licence number: AL 100002205. © CROWN COPYRIGHT.

E14887 Braintree District Settlement Fringes Evaluation of Landscape Analysis

Kelvedon

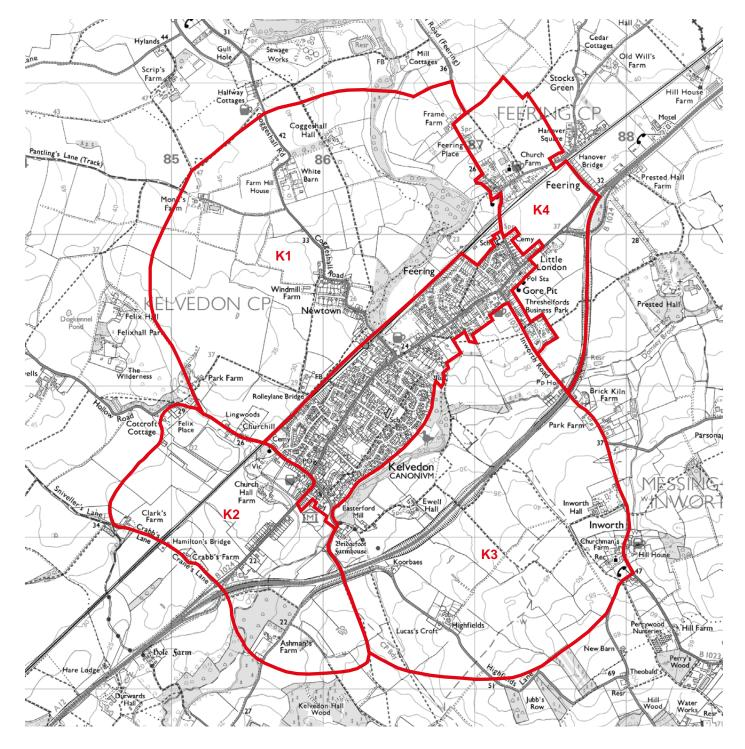
Location Plan

Figure K-01

Scale: 1:50,000 @ A4

May 2015





Key

Landscape Setting Areas

- as identified in Landscape Capacity Analysis (2007) by Chris Blandford Associates

E14887 Braintree District Settlement Fringes Evaluation of Landscape Analysis

Kelvedon

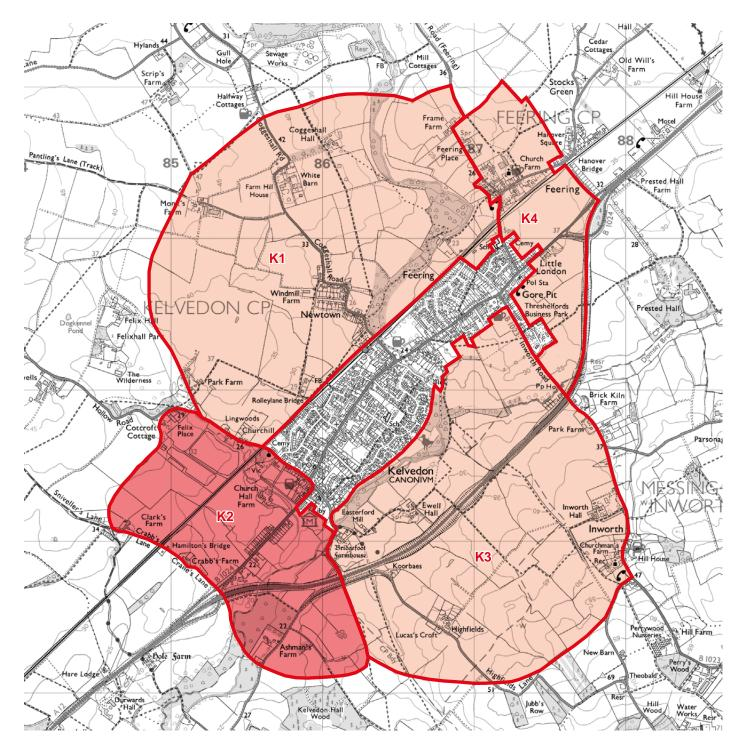
Landscape Setting Areas

Figure K-02

Scale: 1:25,000 @ A4

May 2015





Medium - High capacity

Landscape Setting Areas - as identified in Landscape Capacity Analysis (2007) by Chris Blandford Associates Landscape capacity: Low capacity Medium capacity

Low - Medium capacity

E14887 Braintree District Settlement Fringes Evaluation of Landscape Analysis

Kelvedon

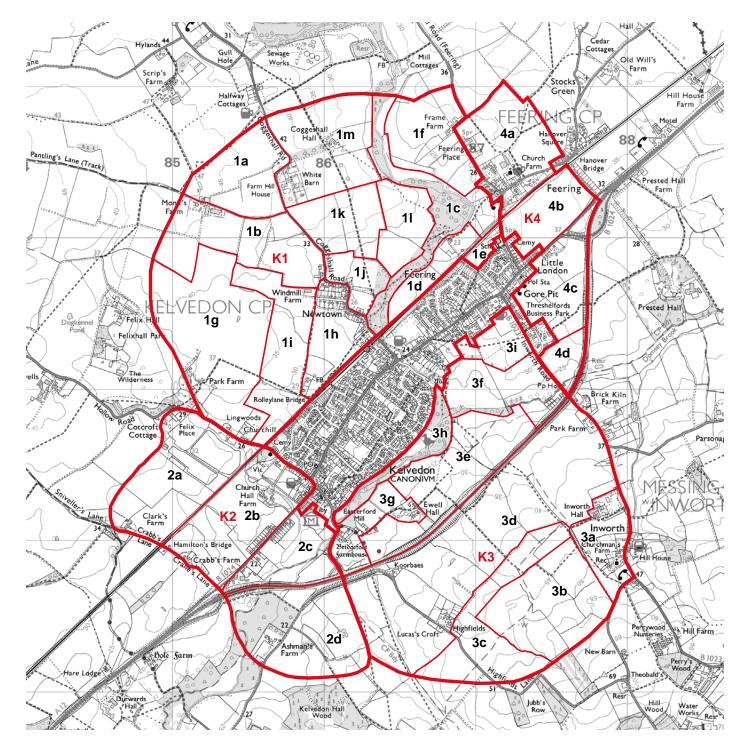
Landscape Setting Areas - Evaluation

Figure K-03

Scale: 1:25,000 @ A4

May 2015





E14887 Braintree District Settlement Fringes Evaluation of Landscape Analysis

Kelvedon

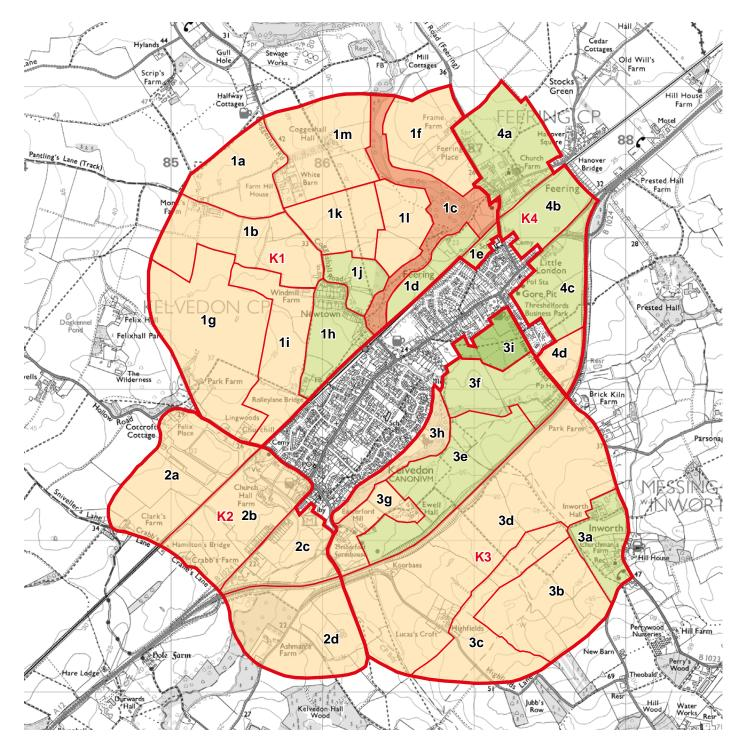
Parcel Arrangement

Figure K-04

Scale: 1:25,000 @ A4

May 2015





Key

Landscape Capacity:

Low Landscape Capacity

Medium - Low Landscape Capacity

Medium Landscape Capacity

Medium - High Landscape Capacity

High Landscape Capacity

E14887 Braintree District Settlement Fringes Evaluation of Landscape Analysis

Kelvedon

Parcel Evaluation

Figure K-05

Scale: 1:25,000 @ A4

May 2015

